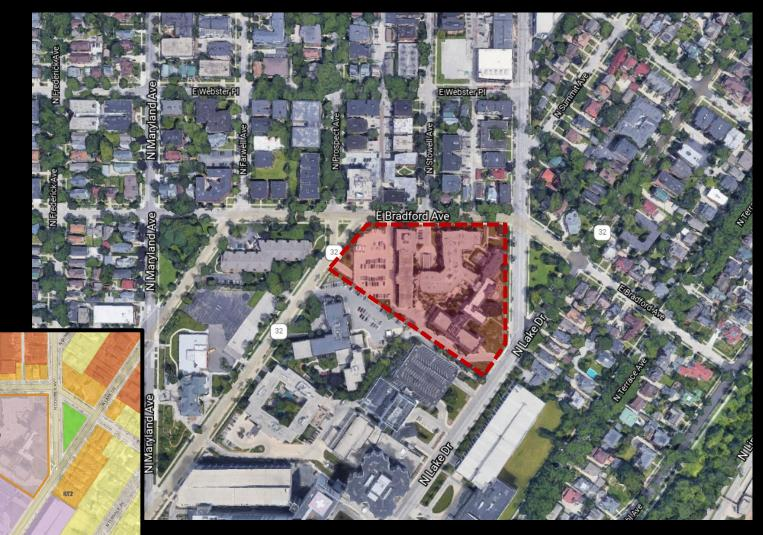

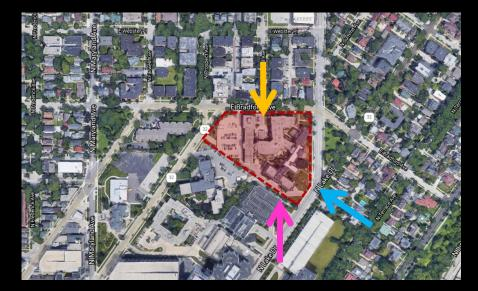
File No. 210718. Substitute resolution relating to a Minor Modification to the Detailed Planned Development known as Eastcastle Place to allow minor changes to the site plan, exterior building design, and unit mix for the senior living community located at 2505 East Bradford Avenue, located on the south side of East Bradford Avenue between North Prospect Avenue and North Downer Avenue, in the 3rd Aldermanic District.



File No. 210718. Site Context Photos.





View of the Contemporary Commons building from N Bradford Ave looking south




Aerial view of the campus looking north



View of Watertower Place and the Historic Building from North Lake Drive looking northwest

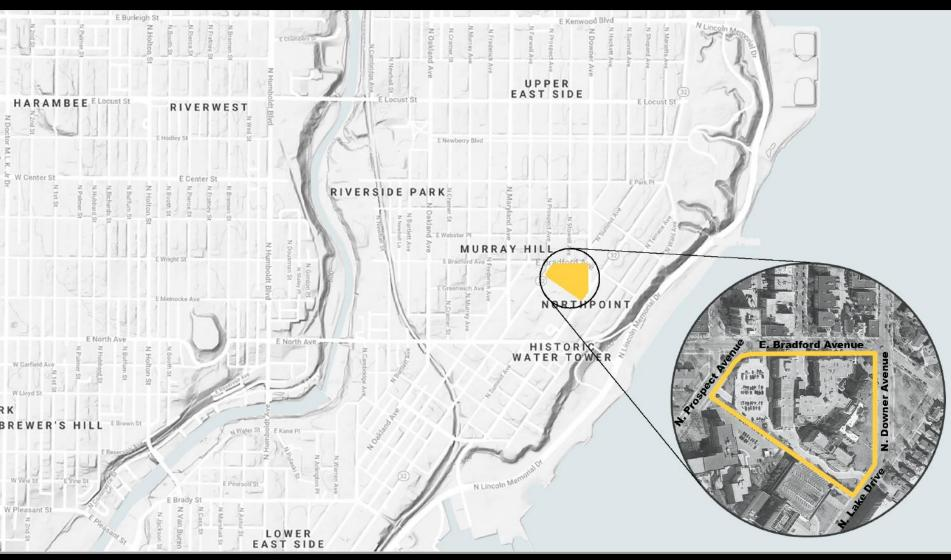
File No. 210718. Consistency with Area Plan.



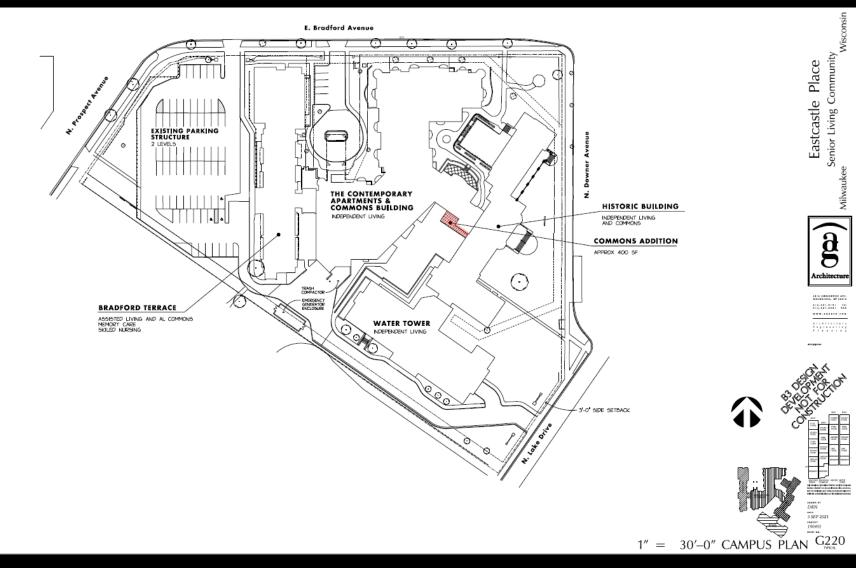
Northeast Side Area Plan

- Adopted in 2009
- Recommends street friendly buildings and context sensitive urban infill
- The proposed minor modification will improve the aesthetics of the building by replacing windows, activate the street by providing balconies and improve accessibility by adding a new enclosed ramp.
- The proposed minor modification to the DPD is consistent with the Northeast Area Plan.

File No. 210718. Vicinity Map.

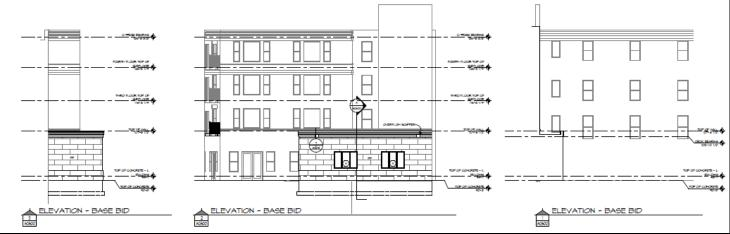


File No. 210718. Site Plan.



File No. 210718. Location of enclosed ramp addition, Contemporary Commons building.






ġ

EASTCASTLE PLACE

MILWAUKEE, WI

File No. 210718. Watertower Place Elevations.



Northeast view from Downer Ave



Southeast view from N Lake Dr



East elevation from N Lake Dr



South elevation from alley

File No. 210718. Watertower Place Elevations with balcony locations.



1/8" EXTERIOR ELEVATIONS

AI501