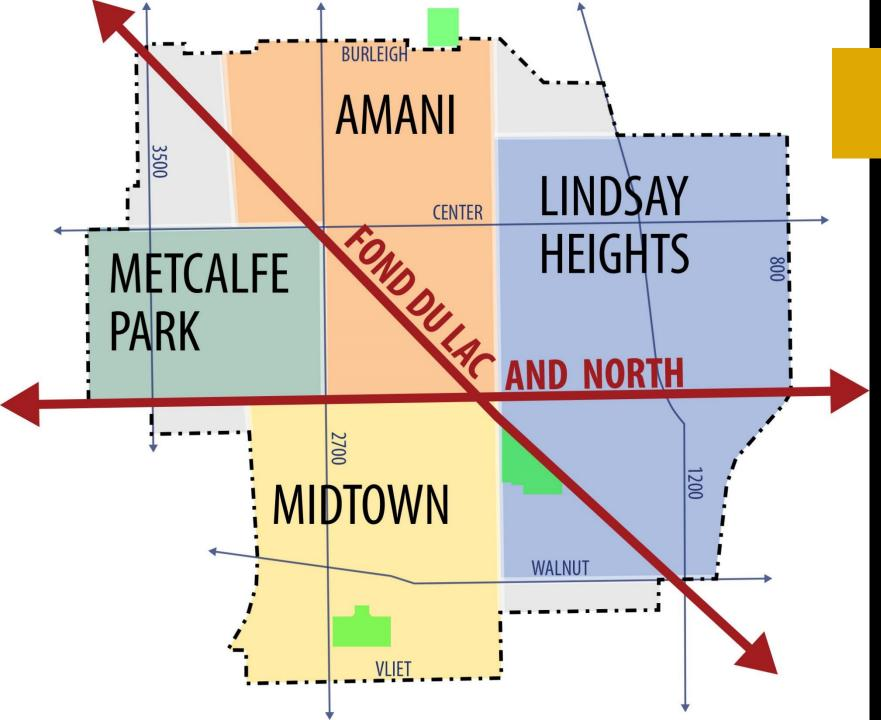
Fond Du Lac and North Area Plan UPDATE

Zoning, Neighborhood, and Development Committee

October 26, 2021

AGENDA

- 1. Background
- 2. Summary of Community Engagement
- 3. Land Use Policy Recommendations
- 4. Priority Project Recommendations
- 5. Implementation
- 6. Questions & Comments



PLAN AREA

PARTNERS







SUMMER 2019 WINTER 2019/20

FALL 2021

MARKET ANALYSIS Residential + Commercial

LISC, Marketplace BID, Vandewalle & Associates

WORKSHOP #1

Listen to the community, define community goals, identify opportunities and discuss past plans

WORKSHOP #2

Report findings, gather data, and consider preliminary options

WORKSHOP #3

WINTER 2020/21

Present draft recommendations and listen to community feedback

WORKSHOP #4

Present the vision for the future and discuss implementation

COMMUNITY ENGAGEMENT

Focus groups, neighborhood walks, door to door surveys, public events and more

Dominican Center, Metcalfe Park Community Bridges, Walnut Way

COMMUNITY ENGAGEMENT

Public Meetings

- Market Analysis Public Presentation
- Three Community Meetings
- Online Survey
- Four Focus Groups

Community Events

- Harvest Days (2019 and 2021)
- Holiday Resource Fair
- Metcalfe Park Priority Workshops

Stakeholder Coordination

- Milwaukee County Parks
- Lindsay Heights Commercial Corridor Work Group
- Amani United Meetings
- Midtown Neighborhood Alliance



COMMUNITY GUIDANCE

Community Strength

- Increasingly, people work together
- Long-term residents are anchors

Public Spaces

• Residents want safe and attractive places to relax and recreate

Safety and Youth

- Safety, for many, is the #1 issue
- Youth need job-related and recreational opportunities



COMMUNITY GUIDANCE

Housing & Neighborhoods

- Desire to increase home ownership
- Affordability is a concern
- Property upkeep is an issue, especially with absentee landlords
- Vacant buildings and lots detract

Transportation & Connectivity

- Reckless driving is a huge issue
- Residents want safe options for all modes

Economic Development & Commercial Corridors

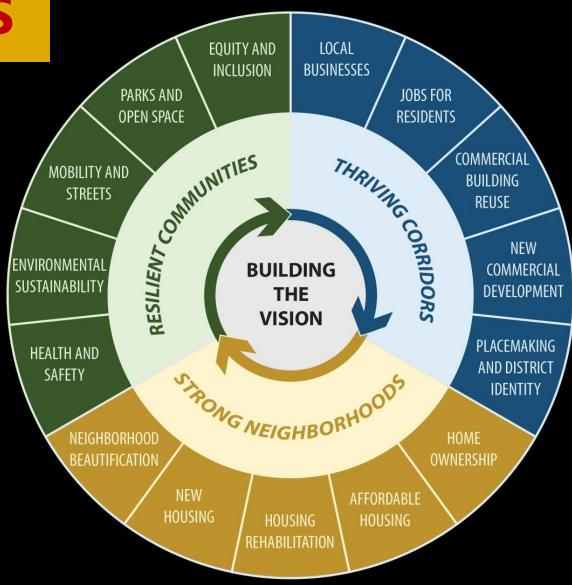
- Desire for quality retail options within the neighborhood
- Too many vacant storefronts along major streets



POLICIES & STRATEGIES

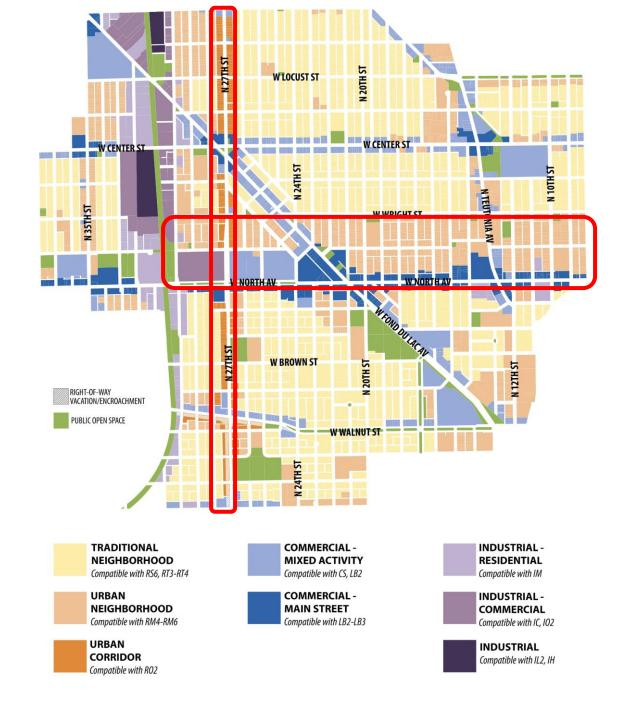
Addressing a wide range of community needs and incorporating previous planning efforts

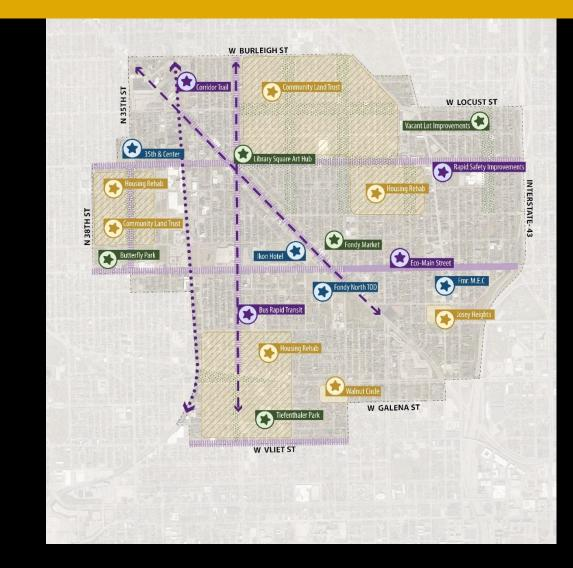
- Resilient Communities
- Strong Neighborhoods
- Thriving Corridors



LAND USE POLICY RECOMMENDATIONS

- Opportunities for multi-family and commercial uses along N. 27th Street.
- Opportunities for less common, medium-density housing types, such as cluster housing and townhomes, particularly north of North Ave, between North and Wright.





>STREET AND MOBILITY IMPROVEMENTS

Rapid Implementation Safety Improvements Implement quick, safe changes to dangerous streets

Bus Rapid Transit Support new, quicker bus service on 27th Street and Fond du Lac Avenue

Corridor Trail

Multi-use trail along rail corridor in coordination with commuter rail initiatives







>PUBLIC SPACES AND SUSTAINABILITY

Library Square Street Art Hub Encourage community-led placemaking

Fondy Farmer's Market Reinvigorate physical space for year-round use

Butterfly Park Reconstruct playground

Tiefenthaler Park Support redesign

Vacant Lot Improvements Plant trees to beautify vacant lots

Eco Main Street Add green infrastructure and trees during reconstruction of North Avenue between 8th and 20th Streets.



>COMMERCIAL CORRIDOR DEVELOPMENT

Ikon Hotel & Conference Center Support renovation of Sears building

Former MEC Site Encourage redevelopment or reuse

N. 35th and W. Center Streets Encourage multi-use development with community space

Fondy North Transit Oriented Development Encourage redevelopment near transit





>NEIGHBORHOOD DEVELOPMENT

Housing Rehabilitation Prioritize renovation on existing housing stock

Josey Heights and Walnut Circle Subdivisions Continue to encourage new high-quality, marketrate, traditional single family homes

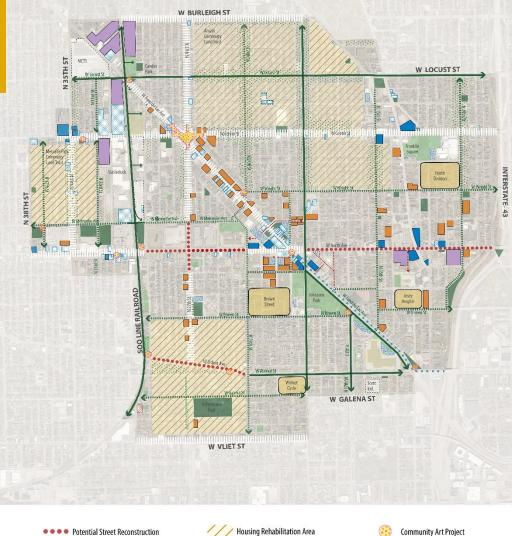
Community Land Trusts Support community efforts for permanent affordable housing solutions



ADDITIONAL PROJECTS

Over 100 Neighborhood Projects!

- Low-Stress Bike Network
- Marketplace Trail
- North Avenue Gateway
- Amani Plaza
- 30th Street Park
- Walnut Street Reconstruction
- Legacy Co-Housing
- Brown Street Subdivision
- North Avenue Façade Improvements
- Lindsay Heights Gateway
- Amani Gateway
- Former St. Leo's







IMPLEMENTATION

- Set **expectations** and provide the basis for reviewing new development and redevelopment
- Set **priorities** for public and private investment
- **Engage** the community around aspirations and expectations
- Provide accountability for implementation
- Address historic and systematic **inequities**

IMPLEMENTATION, cont...

The work has just begun!

- Some recommendations are already underway
- Some recommendations are more aspirational and will take considerable coordination by many stakeholders and resources to accomplish.
- Immediate to 20 year timeframe
- Continuing community engagement is vital



ADOPTION PROCESS

City Plan Commission

• October 18th

Zoning, Neighborhood & Development Committee

• October 26th

Common Council

• November 2nd



Thank You!

Kyle Gast City of Milwaukee 414-286-5823 kgast@Milwaukee.gov

Monica Wauck Smith

City of Milwaukee 414-286-5613 mwauck@Milwaukee.gov

Project Website: Milwaukee.gov/FondyNorth