

Air or Subterranean Space Lease Petition

809 N. Broadway, 1st Floor / Milwaukee, WI 53202-3617 / 414-286-8208

Submit this application with \$200 application fee to: Milwaukee Development Center Make check payable to City of Milwaukee. Application fee is non-refundable.

Revision #1 10.08.21 Date 7/27/2021

TO THE HONORABLE, THE COMMON COUNCIL OF THE CITY OF MILWAUKEE:

The undersigned Wisconsin Center District

(state whether petitioner is an individual, co-partnership, Wisconsin or foreign corporation) respectfully petitions the Common Council of the City of Milwaukee, according to the provisions of Section 66.048(3) and (4) of the Wisconsin Statutes, that the following space lease be granted:

Reference attached legal description for air rights at skybridge over Vel R. Phillips Ave.



of which building plans, plot plans and descriptive data showing the elevations, locations, height and size of the proposed structure and its relationship to adjoining buildings are herewith submitted.

The petitioners are the owners in fee of the following described real property:

400 W. Wisconsin Ave Milwaukee, WI 53203

and W Wisconsin Ave

also known by street and number as $\frac{400}{100}$ which property is located on both sides of that portion of the (street, alley or

) to be so leased.

This petition is subject to such terms and conditions as may be agreed up on between the City of Milwaukee and the petitioner, which terms and conditions shall be set forth in a written lease pursuant to Section 66,048(3) and (4), Wisconsin Statutes. The leasing of such space shall be subject to a determination by the Common Council of the City of Milwaukee that such space is not needed for street, alley or other public purpose and that the public interest will be served by such leasing, and upon such determination as shall be authorized by ordinance duly passed by the City of Milwaukee.

Signature	Am	A
Address	400 Wisconsin	1
	(414) 908-6000	\lor

Corporation, firm or society WCD

Address

Title or office held in same

Rvsd 01/27/10



ATTACHMENT OF THE APPLICATION

TO: TECH TEAM, 809 N. BROADWAY, MILWAUKEE, WI 53202
FROM: DAN WEISS, CAA ICON
SUBJECT: WISCONSIN CENTER EXPANSION AIR RIGHTS - CONTACTS
DATE: 7/27/2021 Revision #1 to City on 10.08.21
CC: MIKE ABRAMS, CAA ICON; DAWN SCHMIDT, CITY OF MILWAUKEE

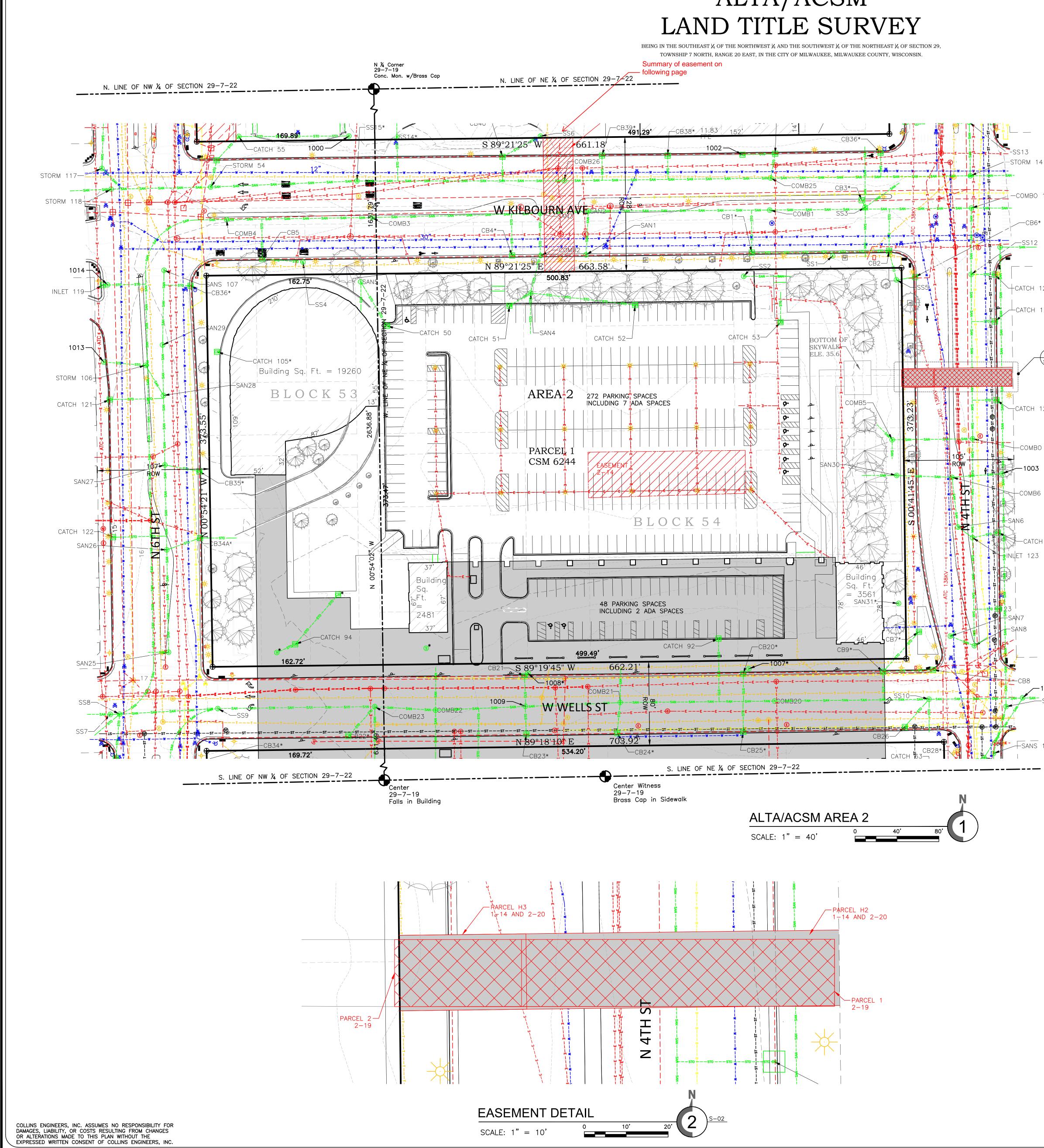
Contacts for the Wisconsin Center Expansion Air Rights:

Dan Weiss CAA ICON (Owner's Representative) 414.345.0110 daniel.weiss@caaicon.com

Mike Abrams CAA ICON (Owner's Representative) 303.210.7860 <u>mike.abrams@caaicon.com</u>

CreativeArtistsAgency

5075 S. Syracuse St., Suite 700 Denver, CO 80237 303.796.2655 www.caaicon.com



G:\12124 - WCD ALTA SURVEY\CAD\BASE FILES\XS-12124.DWG 02/07/2020 02:44:19 PM

ALTA/ACSM LAND TITLE SURVEY

DIGGERS HOTLINE:

DIGGERS HOTLINE PLANNING-LOCATE REQUESTS WERE PLACED ON 11/12/2019. MARKS AND FIELD EVIDENCE OF UTILITIES WERE LOCATED AND MAPPED

11/25/2019. FIELD LOCATIONS WERE COMPARED TO AS BUILT PLANS AND UNMARKED UTILITIES WERE ADDED WHEREVER POSSIBLE.

TICKET NUMBERS:

-STORM 141

COMBO 140*

-+−CATCH 129*

-CATCH 128*

-CATCH 127

-COMBO 126

-CATCH 124*

II FT 123

0194603779 - W. WISCONSIN AVE.
0194603820 - W. WELLS ST.
0194603850 - W. KILBOURN AVE.
0194603870 - W. STATE ST.
0194603905 - N. 6TH ST.
0194603925 - N. 4TH ST.

UTILITY DISCLAIMER:

THE LOCATION OF EXISTING UTILITIES AS SHOWN ON THE PLANS ARE APPROXIMATE. THERE MAY BE OTHER UTILITY INSTALLATIONS WITHIN THE PROJECT AREA THAT ARE NOT SHOWN. THE ENGINEER AND THE OWNER EXPRESSLY DISCLAIM ANY RESPONSIBILITY FOR THE ACCURACY OR COMPLETENESS OF THE INFORMATION GIVEN ON THE DRAWINGS WITH REGARD TO EXISTING UTILITIES.

UTILITY PROVIDERS:


American Transmission		446-9821
AT&T Transmission		241-3624
MCI	(800)	289-3427
City of Milwaukee		286-3250
Milwaukee Metropolitan Sewerage District	(414)	617-6083
Windstream		289-1901
AT&T Distrubution	(262)	446-9821
Time Warner Cable	(414)	228-5179
Uniti Fiber LLC		446-9821
WE Energies		563-0051
WE Energies		221-2290
State of Wisconsin Division of Facilities		266-1485
Level 3/ Centurylink		366-8344
Wisconsin DOT Southeast Region		288-9175
US Signal		430-7327

$\oplus \oplus$	- CHISELED X/T PROPERTY CORNERS SET
S	- SANITARY SEWER MANHOLE
۲	- WATER MANHOLE
×	- WATER VALVE
Я	- FIRE HYDRANT
СВ	- CATCH BASIN
SO	- STORM SEWER MANHOLE
E	- ELECTRICAL MANHOLE
Q	- BES FROM PLANS
C	- COMMUNICATIONS MANHOLE
9	- STEAM MANHOLE
0	- SIGN
*	- LIGHT
0	- POLE BOX
ø	- UTILITY POLE
	- GAS VALVE
	- TRAFFIC LIGHT
×	- TREE (CONIFEROUS/DECIDUOUS)
	- BES ELECTRICAL VAULT
	SANITARY SEWER
w	WATER MAIN
	STORM SEWER
st	STEAM UTILITY
—Е	- ELECTRICAL UTILITY
T	TELECOMMUNICATIONS UTILITY
	GAS UTILITY
	- WIND ELECTRICAL UTILITY
	- BES UTILITY
	TRAFFIC LANE MARKING
	- PARKING LOT MARKING
	- BUILDING
	- OVERHEAD BUILDING

BENCH MARK INFORMATION:

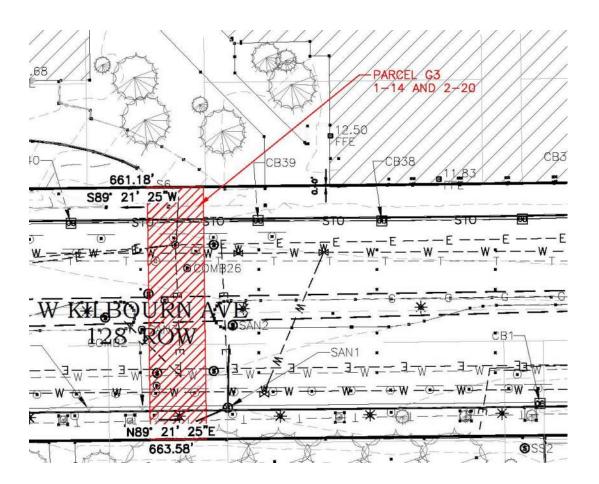
BM #1 HYDRANT AT THE SE CORNER OF 4TH ST. AND KILBOURN ST. N. BOLT TOP FLANGE, ELEV.: 12.07

BM #2 HYDRANT AT THE SW CORNER OF 6TH ST. AND KILBOURN ST. N. BOLT TOP FLANGE, ELEV.: 17.23



Summary of Airspace easement existing currently over Kilbourn.

See below

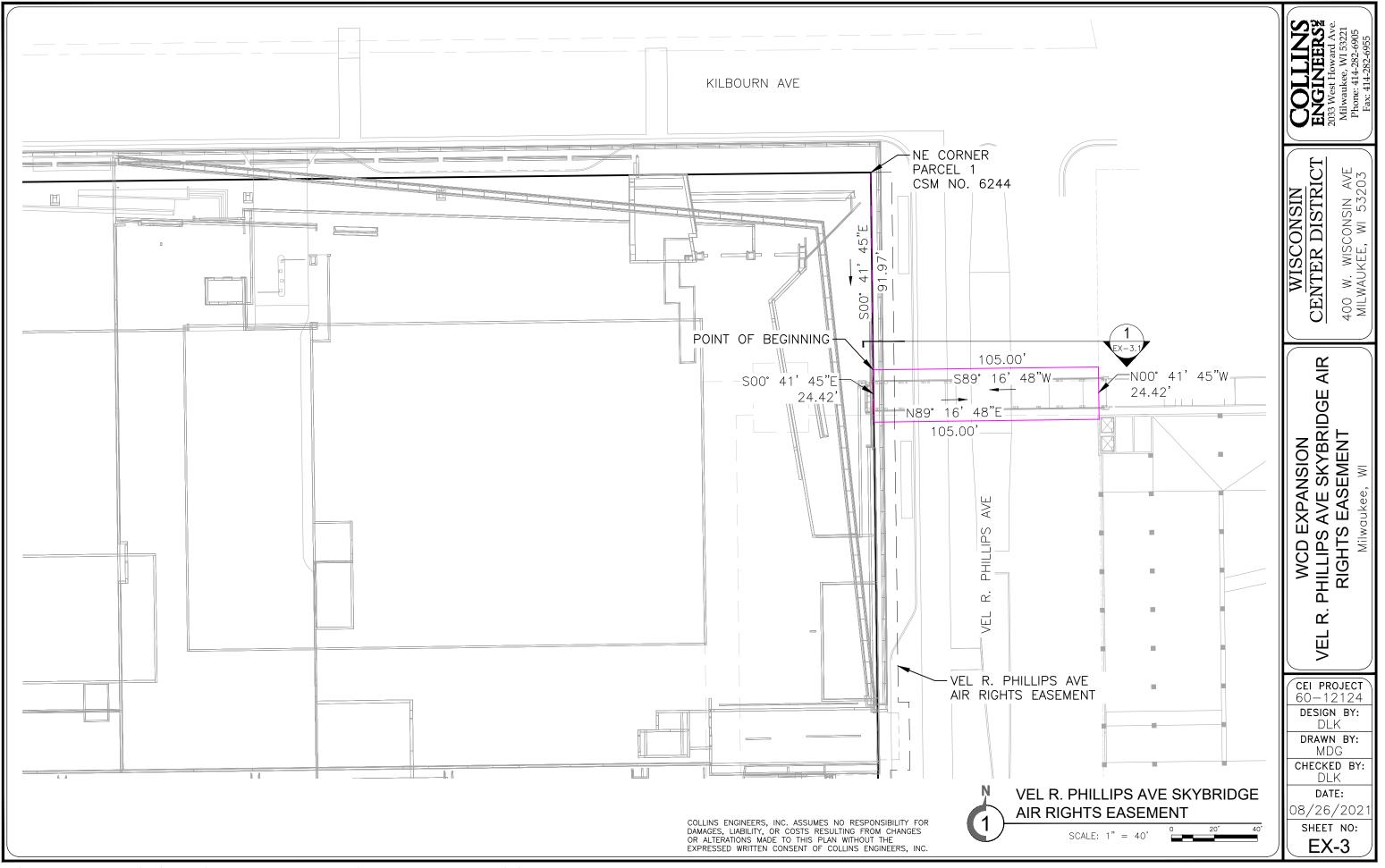


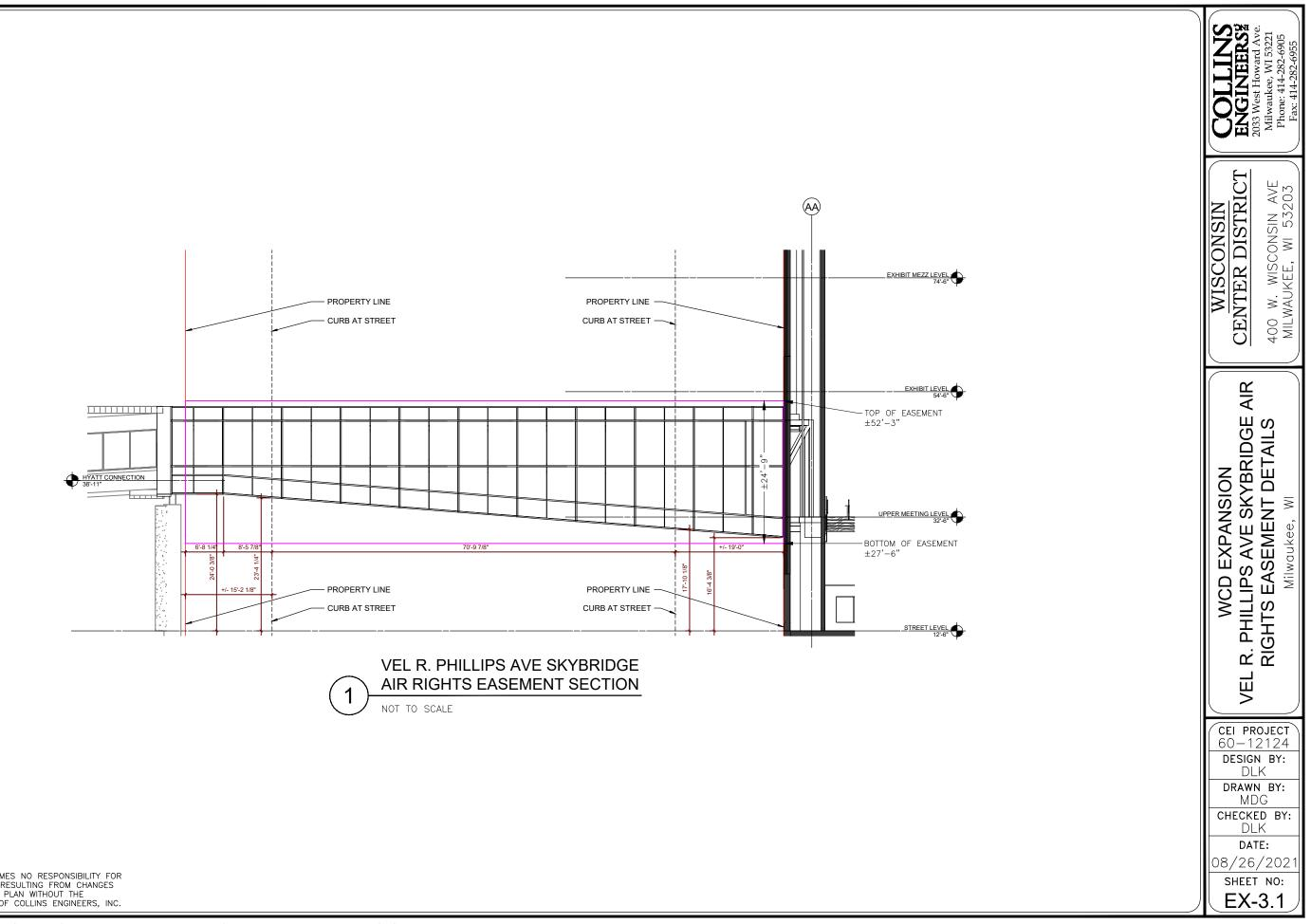
- Covenants, air space rights, reverter clause as set forth in Quit Claim Deed recorded October 19, 1995, Reel 3653, Image 1135, as Document No. <u>7139672</u>, including terms, conditions, restrictions and provisions relating to the use and maintenance therein.
- Covenants, air space rights, reverter clause as set forth in Quit Claim Deed recorded October 19, 1995, Reel 3653, Image 1135, as Document No. <u>7139672</u>, including terms, conditions, restrictions and provisions relating to the use and maintenance therein.

VEL R. PHILLIPS AVE SKYBRIDGE AIR RIGHTS EASEMENT

A cube of air space above a parcel of land located in in the southeast 1/4 of the northeast 1/4 Section and the southwest 1/4 of the northeast 1/4 of Section 29, Township 7 North, Range 22 East, in the City of Milwaukee, Milwaukee County, Wisconsin, more particularly described as follows:

Commencing at the NE corner of Parcel 1 of CSM No. 6244; thence S. 00°41'45" E. along the east line of said Parcel 1 also being the west line of Vel R. Phillips Avenue, 91.97 feet to the point of beginning of the VEL R. PHILLIPS SKYBRIDGE AIR RIGHTS EASEMENT; thence continuing S. 00°41'45" E. along said west line of Vel R Phillips Avenue 24.42 feet; thence N. 89°16'48" E. 105.00 feet to the east line of Vel R Phillips Avenue; thence N. 00°41'45" W. along said east line 24.42 feet; thence S. 89°16'48" W. 105.00 feet to the east line of said Parcel 1 and the point of beginning, said parcel of land containing **2,564 SF**, or 0.06 Acre more or less, which is contained within a horizontal plane of which is above elevation 27.50 feet and below elevation 52.25 feet and is **24.75 feet in height** and includes a volume of **63,453 Cubic Feet** of air space.





COLLINS ENGINEERS, INC. ASSUMES NO RESPONSIBILITY FOR DAMAGES, LIABILITY, OR COSTS RESULTING FROM CHANGES OR ALTERATIONS MADE TO THIS PLAN WITHOUT THE EXPRESSED WRITTEN CONSENT OF COLLINS ENGINEERS, INC.





