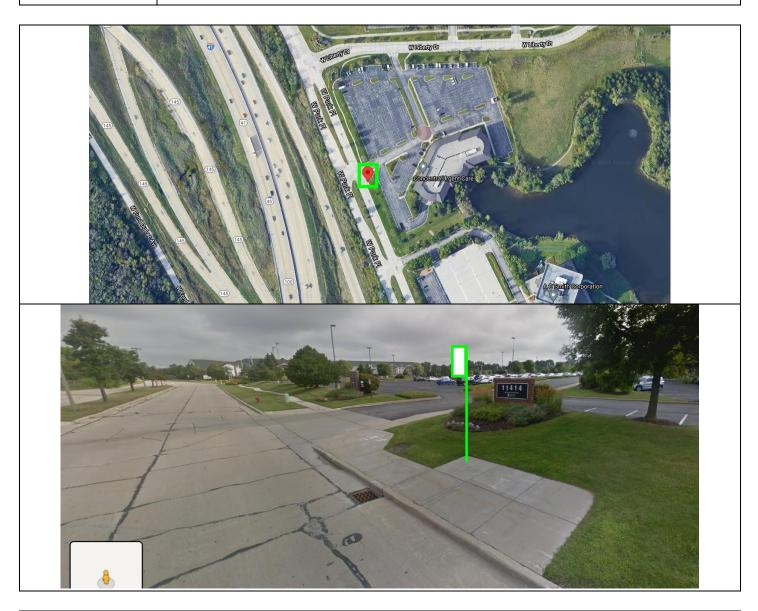
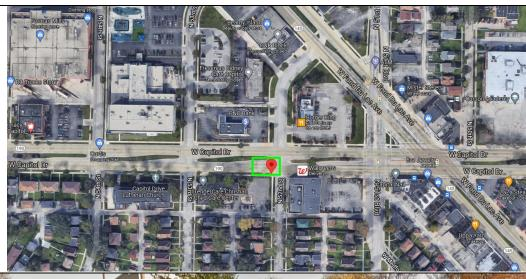
MCTS Proposed Bus Stop Locations City of Milwaukee September 2021



David Locher
Transportation Manager
414-343-1727
dlocher@mcts.org



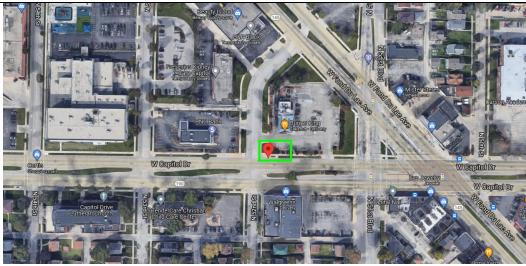
Route(s)	BlueLine
Reason for New Location	New routing for MCTS Next (MCTS NEXT MAP)
Distance from previous stop	0.4 miles, NB N110 & PARK PLACE #7586 (43.149191, -88.049520)
Distance to following stop	0.1 miles, NB PARK PLACE & 11600 W #7582 (43.154151, -88.055107)
Parking Impacts	NO PARKING BUS STOP signage not required at this time
Mobility/Accessibility	Mobility standards met
Pedestrian Safety	Access to sidewalk
County Supervisor	Russell Antonio Goodwin, Sr., Dist. 18
City Alderperson	Nikiya Dodd, Dist. 5





Route(s)	RedLine
Reason for New Location	Public request, reinstate previously active bus stop
Distance from previous stop	0.3 miles, EB CAPITOL & N56 #6027 (43.089817, -87.983444)
Distance to following stop	0.1 miles, EB CAPITOL & FOND DU LAC #6030 (43.089756, -87.976539)
Parking Impacts	Currently signed NO PARKING BUS STOP: S/S W Capitol Dr from N 52 nd St to west 80'
Mobility/Accessibility	Mobility standards met
Pedestrian Safety	
County Supervisor	Sequanna Taylor, Dist. 2
City Alderperson	Khalif J. Rainey, Dist. 7

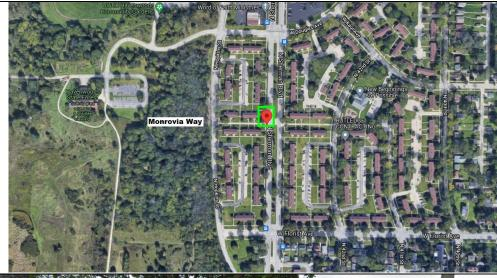
Active Route 62 stop until December 2017. NO PARKING BUS STOP remains posted.





Route(s)	RedLine
Reason for New Location	New routing for MCTS Next (MCTS NEXT MAP)
Distance from previous stop	0.1 miles, WB CAPITOL & FOND DU LAC #6088 (43.090016, -87.976176)
Distance to following stop	0.3 miles, WB CAPITOL & 56TH STREET #6091 (43.090077, -87.982981)
Parking Impacts	None
Mobility/Accessibility	Mobility standards met
Pedestrian Safety	
County Supervisor	Sequanna Taylor, Dist. 2
City Alderperson	Cavalier Johnson, Dist. 2

Active Route 62 stop until December 2017. Bench on site (owned by others).





Route(s)	Routes 30 & 35
Reason for New Location	Public request, reinstatement of retired bus stop
Distance from previous stop	400-ft, SB SHERMAN & DOUGLAS (FARSIDE) #906 (43.129509, -87.966260)
Distance to following stop	0.1 miles (528-ft), SB SHERMAN & FLORIST #4284 (43.126759, -87.966318)
Parking Impacts	Mid-block stop: 120' (Traffic Code 101-23-7-c-2) or as currently posted.
Mobility/Accessibility	Mobility standards met
Pedestrian Safety	
County Supervisor	Liz Sumner, Dist. 1
City Alder	Ashanti Hamilton, Dist. 1


NO PARKING BUS STOP remains posted, confirmed by MCTS.



Route(s)	Routes 30 & 35
Reason for New Location	Public request, reinstatement of retired bus stop
Distance from previous stop	0.1 miles (528-ft), NB SHERMAN & FLORIST #304 (43.126545, -87.965958)
Distance to following stop	479-ft, NB SHERMAN & DOUGLAS #5756 (43.129650, -87.965901)
Parking Impacts	Mid-block stop: 120' (Traffic Code 101-23-7-c-2) or as currently posted.
Mobility/Accessibility	Mobility standards met
Pedestrian Safety	
County Supervisor	Liz Sumner, Dist. 1
City Alders	Ashanti Hamilton, Dist. 1

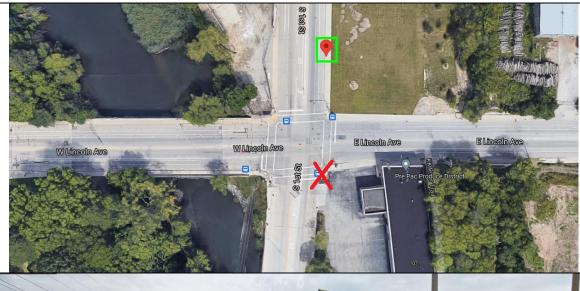
Additional Information

NO PARKING BUS STOP remains posted, confirmed by MCTS.



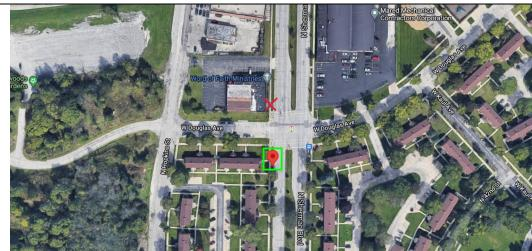
Route(s)	Route 54
Reason for New Location	New routing for MCTS Next (MCTS NEXT MAP)
Distance from previous stop	450-ft, WB HOLT & S1 (LAYOVER) #4959 (42.982553, -87.911337)
Distance to following stop	0.3 miles, WB HOLT & S6 #9570 (42.981863, -87.918762)
Parking Impacts	No impacts
Mobility/Accessibility	Mobility standards met
Pedestrian Safety	Signalized crosswalk
County Supervisor	Jason Haas, Dist. 14
City Alderperson	Marina Dimitrijevic, Dist. 14

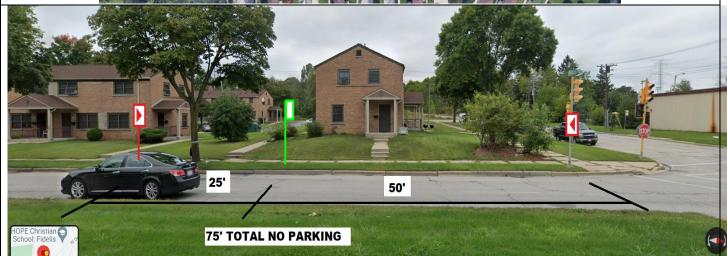
Former Route 50 stop. Route 50 was retired Summer of 2019; AM/PM school tripper that did not return for the Fall 2019 school year.





Route(s)	Route 54
Reason for New Location	Currently a nearside stop. Relocate to farside to improve mobility/accessibility.
Distance from previous stop	0.5 miles, NB CHASE & ROSEDALE #254 (42.995902, -87.911818)
Distance to following stop	0.2 miles, NB 1ST & BECHER #5332 (43.006427, -87.911114)
Parking Impacts	Request NO PARKING BUS STOP: E/S S 1st St from E Lincoln Ave to north 105'
Mobility/Accessibility	Mobility standards met
Pedestrian Safety	Signalized intersection & crosswalk
County Supervisor	Ryan Clancy, Dist. 4
City Alderperson	Marina Dimitrijevic, Dist. 14





Route(s)	Routes 30, 35
Reason for New Location	Business owner request. 5161 N Sherman Blvd Grace Funeral Home
Distance from previous stop	0.3 miles, EB SHERMAN & MILL (R TURN SLIP LANE) (43.133724, -87.966285)
Distance to following stop	400-ft SB SHERMAN & MONROVIA WAY (43.128339, -87.966284)
Parking Impacts	W/S N Sherman Blvd from W Douglas Ave radius traffic regulator to south 75'
Mobility/Accessibility	Currently no boarding pad, passengers board in grass terrace. Coordinate future upgrade if possible.
Pedestrian Safety	Near signalized intersection and crosswalk
County Supervisor	Sequanna Taylor, Dist. 2 (original location); Liz Sumner, Dist. 1 (proposed location)
City Alders	Chantia Lewis, Dist. 9 (original location); Ashanti Hamilton, Dist. 1 (proposed location)