



# SOUTH HARBOR CAMPUS

MILWAUKEE

OFFICE BUILDING 401 EAST GREENFIELD AVE

MANUFACTURING BUILDING 311 EAST GREENFIELD AVE

AL2-0-1 AL2-0 ALTA/NSPS SURVEY AL2-0-2 AL2-0 ALTA/NSPS SURVEY AL2-0-3 AL2-0 ALTA/NSPS SURVEY AL2-0-4 AL2-0 ALTA/NSPS SURVEY AL-3-1 ALTA/NSPS SURVEY C200 OVERALL SITE LAYOUT C202 SITE LAYOUT PLAN C203 SITE LAYOUT PLAN C400 SITE UTILITY PLAN C401 SITE UTILITY PLAN C402 SITE UTILITY PLAN L100 DETAILED LANDSCAPE PLAN L101 DETAILED LANDSCAPE PLAN L900 LANDSCAPE DETAILS, NOTES & PLANT LIST

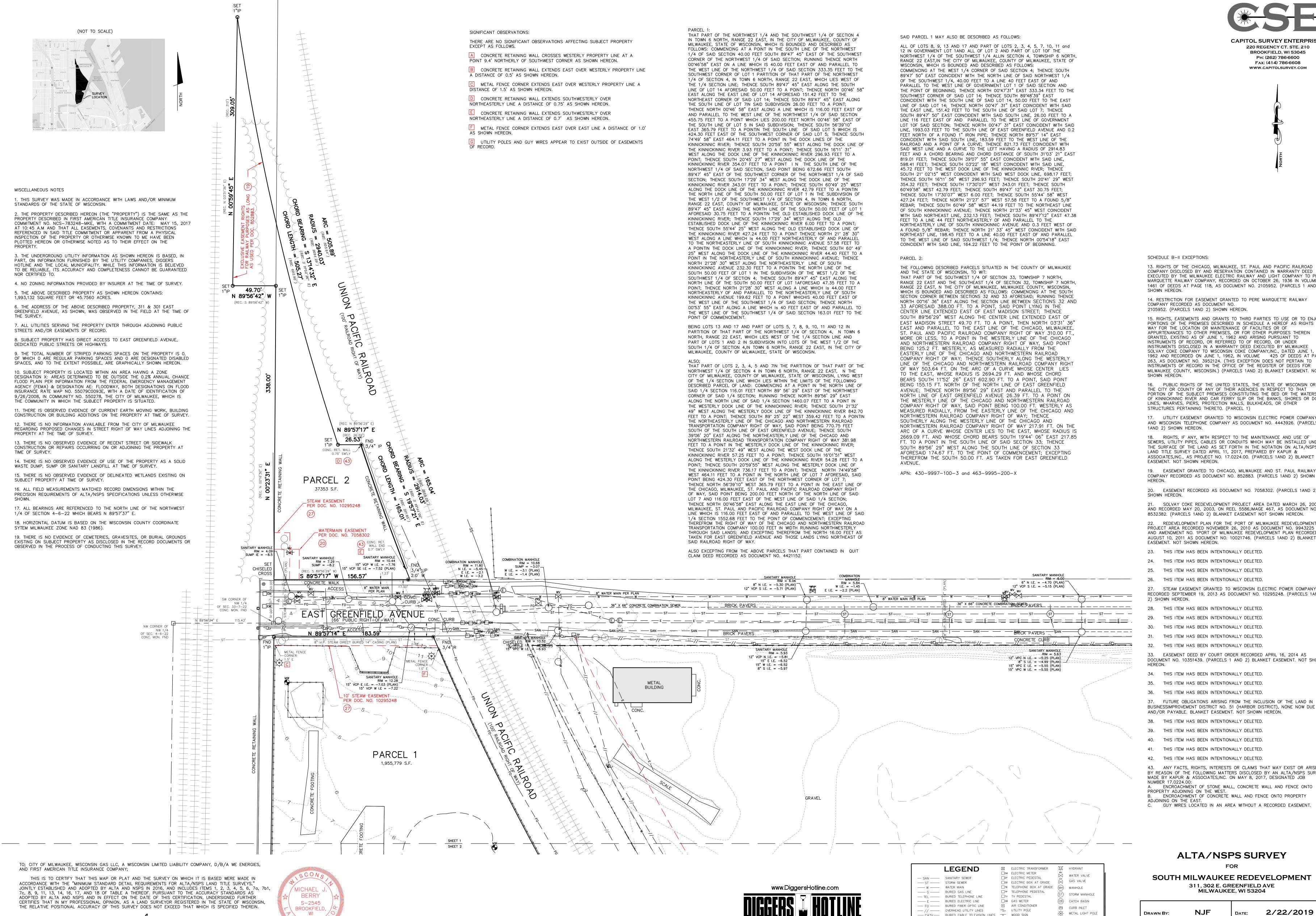




CITY DEVELOPMENT - SPROZ SUBMITTAL

06/28/19

PROJECT NUMBER: 218154-00



**GRAPHIC SCALE** 

(IN FEET)

1 INCH = 40 FT.

FEBRUARY 22, 2019

REGISTERED LAND SURVEYOR S-2545

**CAPITOL SURVEY ENTERPRISES** 220 REGENCY CT. STE. 210 BROOKFIELD, WI 53045 Рн: (262) 786-6600 Fax: (414) 786-6608 WWW.CAPITOLSURVEY.COM

SCHEDULE B-II EXCEPTIONS:

13. RIGHTS OF THE CHICAGO, MILWAUKEE, ST. PAUL AND PACIFIC RAILROAD COMPANY DISCLOSED BY AND RESERVATION CONTAINED IN WARRANTY DEED EXECUTED BY THE MILWAUKEE ELECTRIC RAILWAY AND LIGHT COMPANY TO PERE MARQUETTE RAILWAY COMPANY, RECORDED ON OCTOBER 26, 1936 IN VOLUME 1461 OF DEEDS AT PAGE 118, AS DOCUMENT NO. 2105952. (PARCELS 1 AND 2)

14. RESTRICTION FOR EASEMENT GRANTED TO PERE MARQUETTE RAILWAY COMPANY RECORDED AS DOCUMENT NO. 2105952. (PARCELS 1AND 2) SHOWN HEREON.

15. RIGHTS, EASEMENTS AND GRANTS TO THIRD PARTIES TO USE OR TO ENJOY PORTIONS OF THE PREMISES DESCRIBED IN SCHEDULE A HEREOF AS RIGHTS OF WAY FOR THE LOCATION OR MAINTENANCE OF FACILITIES OR OF APPURTENANCES TO OTHER PREMISES, OR FOR OTHER PURPOSES THEREIN GRANTED, EXISTING AS OF JUNE 1, 1962 AND ARISING PURSUANT TO INSTRUMENTS OF RECORD, OR REFERRED TO OF RECORD, OR UNDER INSTRUMENTS DISCLOSED IN A WARRANTY DEED EXECUTED BY MILWAUKEE SOLVAY COKE COMPANY TO WISCONSIN COKE COMPANY, INC., DATED JUNE 1 1962 AND RECORDED ON JUNE 1, 1962, IN VOLUME 425 OF DEEDS AT PAGE 263, AS DOCUMENT NO. 3952124. (THIS EXCEPTION DOES NOT PERTAIN TO INSTRUMENTS OF RECORD IN THE OFFICE OF THE REGISTER OF DEEDS FOR MILWAUKEE COUNTY, WISCONSIN.) (PARCELS 1AND 2) BLANKET EASEMENT. NOT SHOWN HEREON.

PUBLIC RIGHTS OF THE UNITED STATES, THE STATE OF WISCONSIN OR THE CITY OR COUNTY OR ANY OF THEIR AGENCIES IN RESPECT TO THAT PORTION OF THE SUBJECT PREMISES CONSTITUTING THE BED OR THE WATERS OF KINNICKINNIC RIVER AND CAR FERRY SLIP OR THE BANKS, SHORES OR DOCK LINES, WHARVES, PIERS, PROTECTION WALLS, BULKHEADS, OR OTHER STRUCTURES PERTAINING THERETO. (PARCEL 1)

17. UTILITY EASEMENT GRANTED TO WISCONSIN ELECTRIC POWER COMPANY AND WISCONSIN TELEPHONE COMPANY AS DOCUMENT NO. 4443926. (PARCELS 1AND 2) SHOWN HEREON.

RIGHTS, IF ANY, WITH RESPECT TO THE MAINTENANCE AND USE OF SEWERS, UTILITY PIPES, CABLES OR CONDUITS WHICH MAY BE INSTALLED UNDER THE SURFACE OF THE LAND AS SET FORTH IN THE NOTATION ON ALTA/NSPS LAND TITLE SURVEY DATED APRIL 11, 2017, PREPARED BY KAPUR & ASSOCIATES, INC., AS PROJECT NO. 17.0224.00. (PARCELS 1AND 2) BLANKET EASEMENT. NOT SHOWN HEREON.

COMPANY RECORDED AS DOCUMENT NO. 852883. (PARCELS 1AND 2) SHOWN

20. EASEMENT RECORDED AS DOCUMENT NO. 7058302. (PARCELS 1AND 2) SHOWN HEREON.

SOLVAY COKE REDEVELOPMENT PROJECT AREA DATED MARCH 26, 2003 AND RECORDED MAY 20, 2003, ON REEL 5586, IMAGE 467, AS DOCUMENT NO.

8532382. (PARCELS 1AND 2) BLANKET EASEMENT NOT SHOWN HEREON. REDEVELOPMENT PLAN FOR THE PORT OF MILWAUKEE REDEVELOPMENT PROJECT AREA RECORDED NOVEMBER 26, 2010 AS DOCUMENT NO. 9943225 AND AMENDMENT NO. 1PORT OF MILWAUKEE REDEVELOPMENT PLAN RECORDED AUGUST 10, 2011 AS DOCUMENT NO. 10021746. (PARCELS 1AND 2) BLANKET

EASEMENT. NOT SHOWN HEREON. 23. THIS ITEM HAS BEEN INTENTIONALLY DELETED.

24. THIS ITEM HAS BEEN INTENTIONALLY DELETED.

25. THIS ITEM HAS BEEN INTENTIONALLY DELETED.

26. THIS ITEM HAS BEEN INTENTIONALLY DELETED.

27. STEAM EASEMENT GRANTED TO WISCONSIN ELECTRIC POWER COMPANY RECORDED SEPTEMBER 19, 2013 AS DOCUMENT NO. 10295248. (PARCELS 1AND

THIS ITEM HAS BEEN INTENTIONALLY DELETED.

THIS ITEM HAS BEEN INTENTIONALLY DELETED.

THIS ITEM HAS BEEN INTENTIONALLY DELETED. THIS ITEM HAS BEEN INTENTIONALLY DELETED.

32. THIS ITEM HAS BEEN INTENTIONALLY DELETED.

EASEMENT DEED BY COURT ORDER RECORDED APRIL 16, 2014 AS DOCUMENT NO. 10351439. (PARCELS 1 AND 2) BLANKET EASEMENT. NOT SHOWN

34. THIS ITEM HAS BEEN INTENTIONALLY DELETED.

35. THIS ITEM HAS BEEN INTENTIONALLY DELETED.

36. THIS ITEM HAS BEEN INTENTIONALLY DELETED.

37. FUTURE OBLIGATIONS ARISING FROM THE INCLUSION OF THE LAND IN

AND/OR PAYABLE. BLANKET EASEMENT. NOT SHOWN HEREON. 38. THIS ITEM HAS BEEN INTENTIONALLY DELETED.

39. THIS ITEM HAS BEEN INTENTIONALLY DELETED.

40. THIS ITEM HAS BEEN INTENTIONALLY DELETED.

41. THIS ITEM HAS BEEN INTENTIONALLY DELETED.

42. THIS ITEM HAS BEEN INTENTIONALLY DELETED. 43. ANY FACTS, RIGHTS, INTERESTS OR CLAIMS THAT MAY EXIST OR ARISE

BY REASON OF THE FOLLOWING MATTERS DISCLOSED BY AN ALTA/NSPS SURVEY MADE BY KAPUR & ASSOCIATES, INC. ON MAY 8, 2017, DESIGNATED JOB A. ENCROACHMENT OF STONE WALL, CONCRETE WALL AND FENCE ONTO PROPERTY ADJOINING ON THE WEST.

ENCROACHMENT OF CONCRETE WALL AND FENCE ONTO PROPERTY ADJOINING ON THE EAST. C. GUY WIRES LOCATED IN AN AREA WITHOUT A RECORDED EASEMENT.

#### **ALTA/NSPS SURVEY**

SOUTH MILWAUKEE REDEVELOPMENT 311, 302 E. GREENFIELD AVE MILWAUKEE, WI 53204

— CATV—— BURIED CABLE TELEVISION LINES — WOOD SIGN

→ METAL SIGN

BOLLARD

₱ FLAG POLE

⇒ BOLLARD LIGHT

YARD LIGHT

FIRE DEPARTMENT CONNECTION

994.32 DS 🕀 DOOR SILL ELEVATION

EDGE OF TREES AND BRUSH

->---> METAL FENCE

DIAL OR (800) 242-851

C)- CONCRETE LIGHT F

□MB MAIL BOX

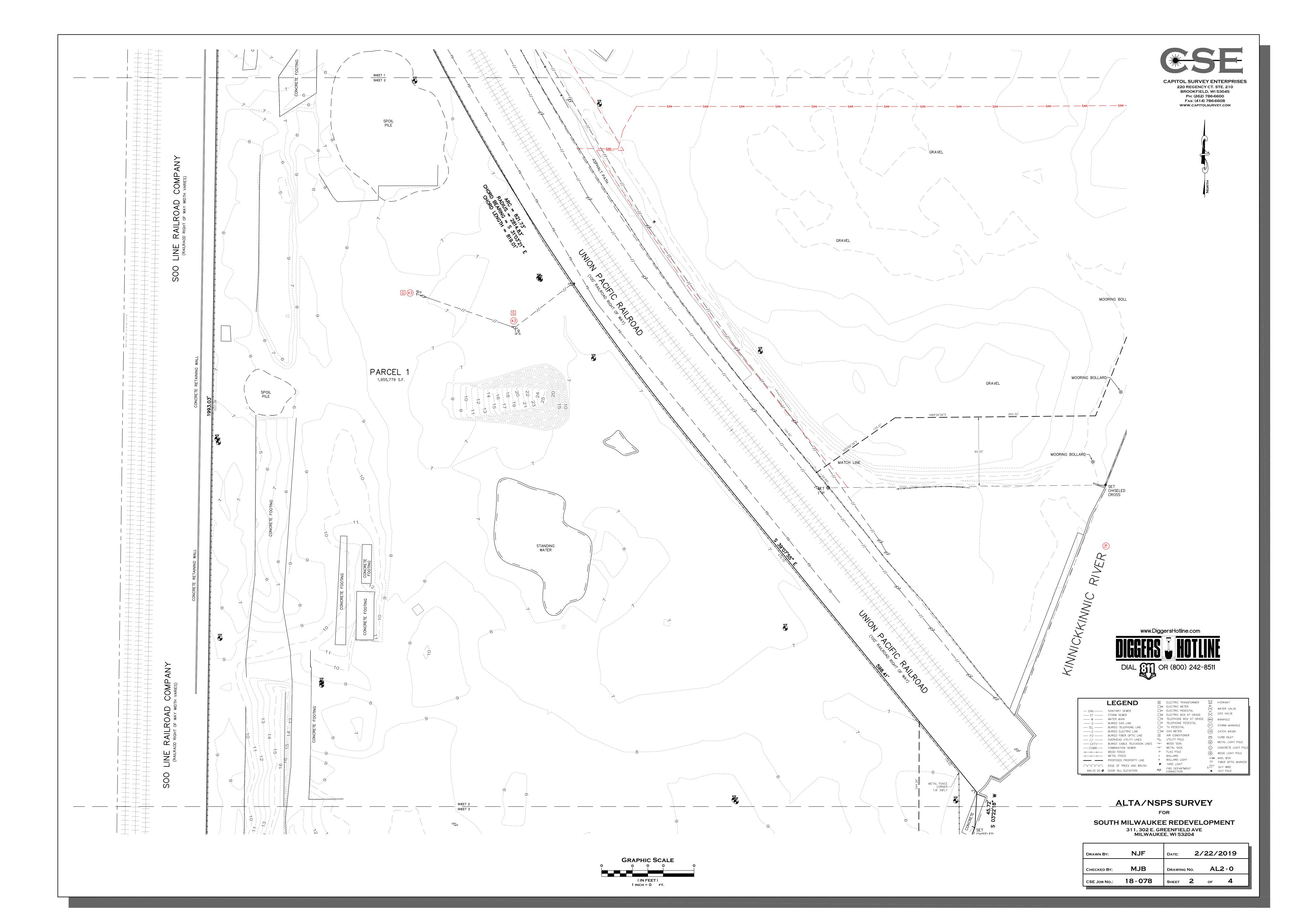
€GUY GUY WIRE

GUY POLE

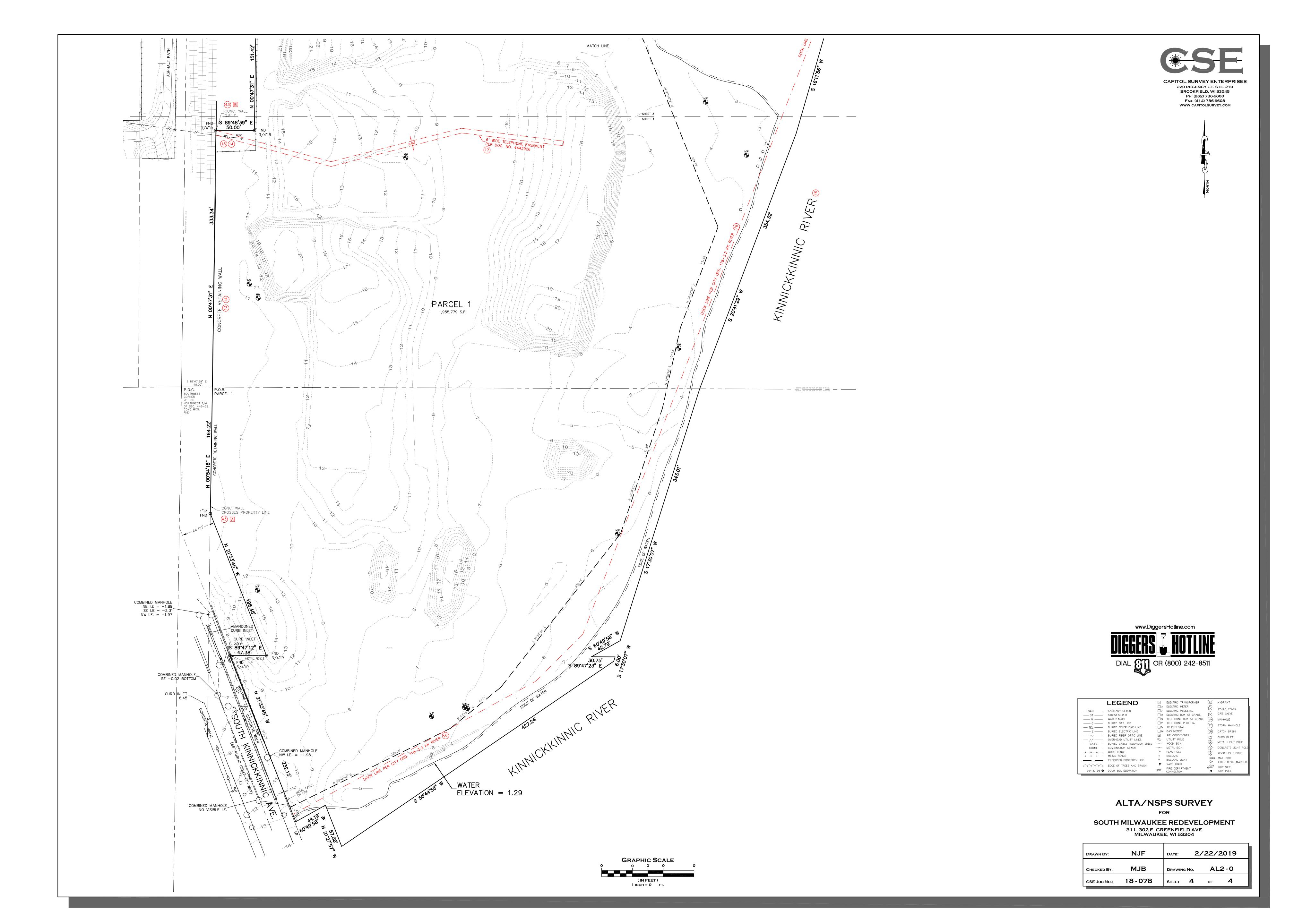
WOOD LIGHT POLE

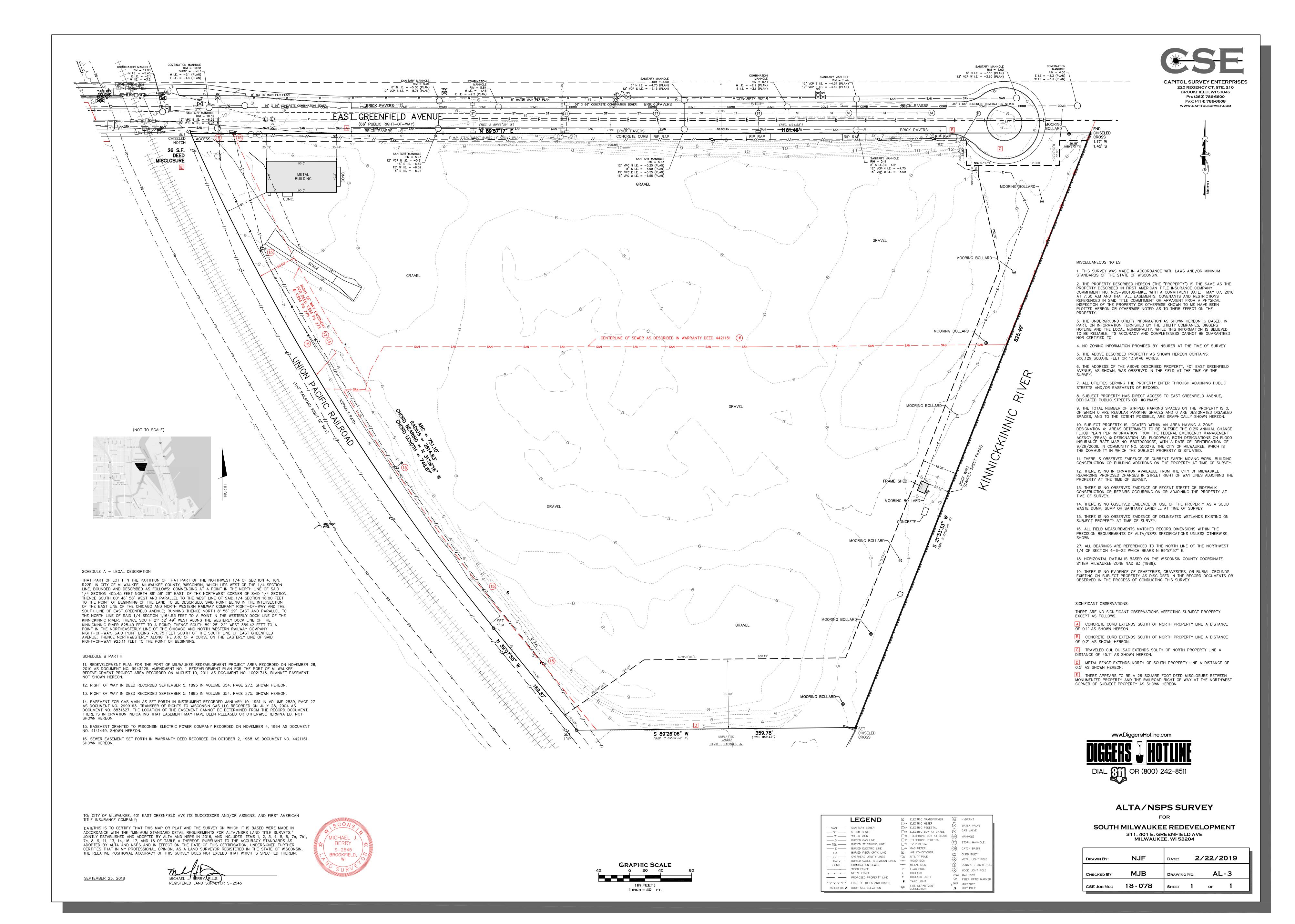
F FIBER OPTIC MARK

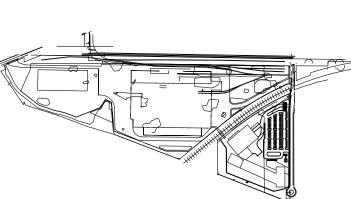
DRAWN BY:	NJF	DATE:	2	/22/2	2019
CHECKED BY:	МЈВ	DRAWING	No.	AL	2-0
CSE Job No.:	18-078	SHEET	1	OF	4

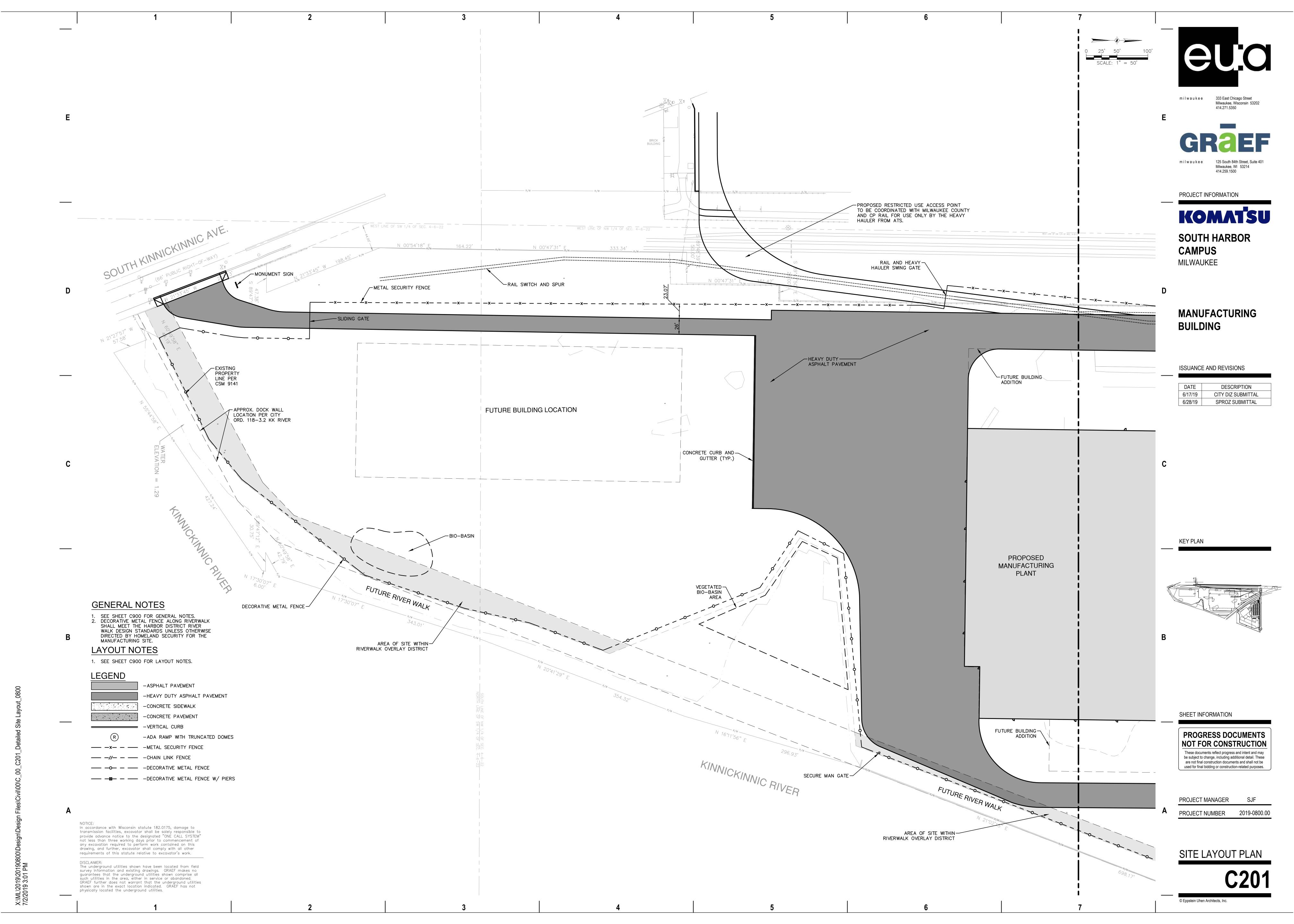


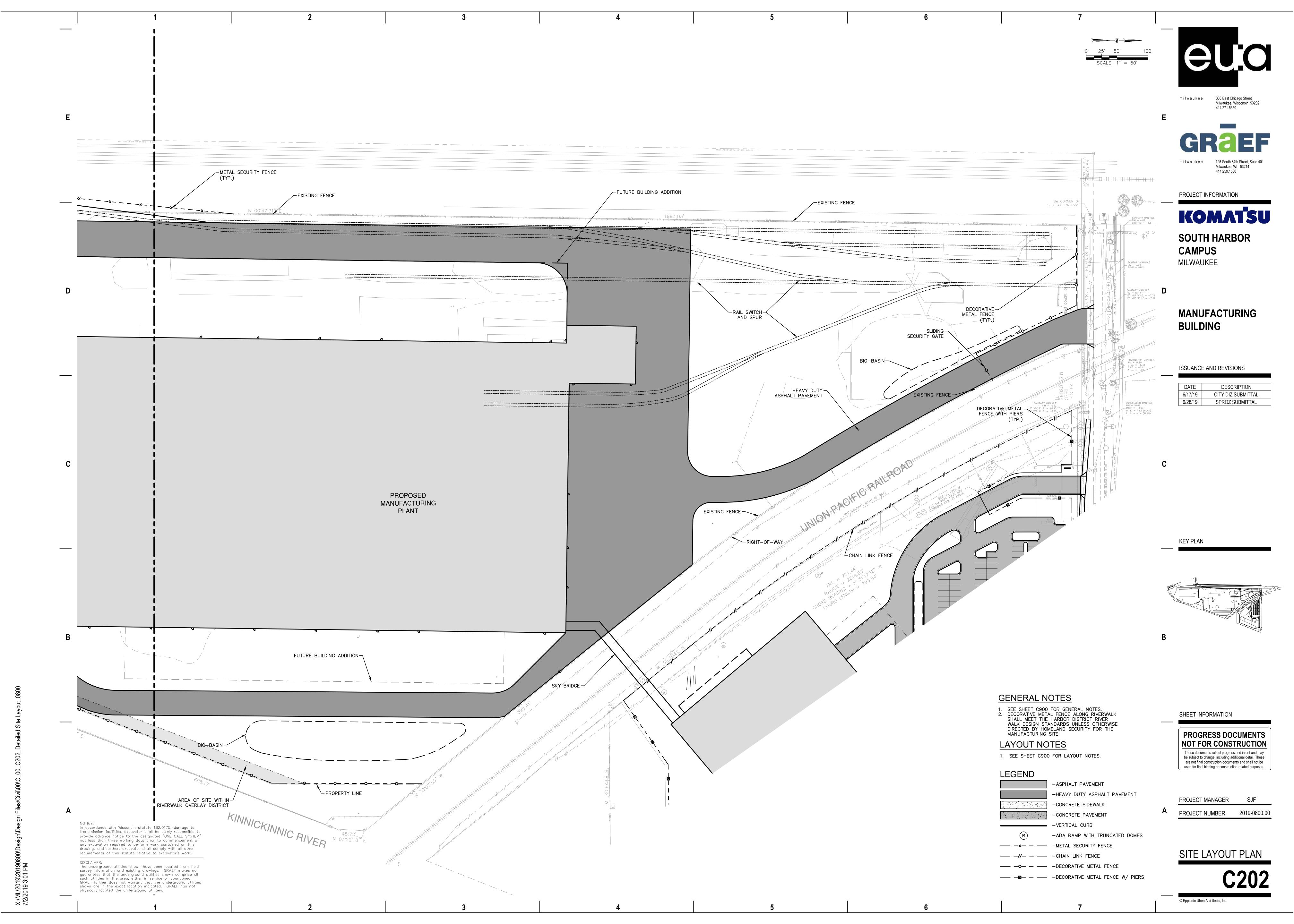


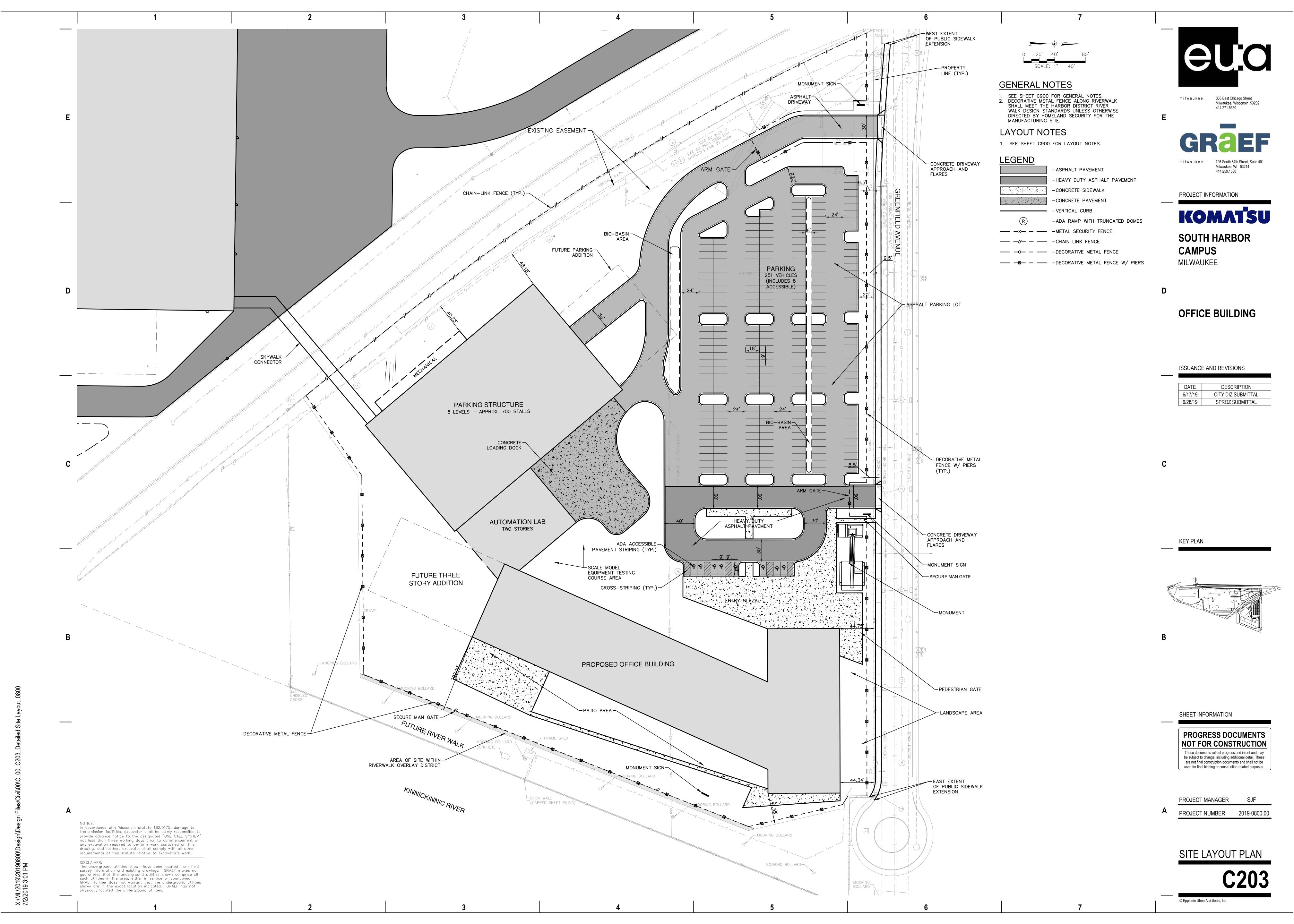


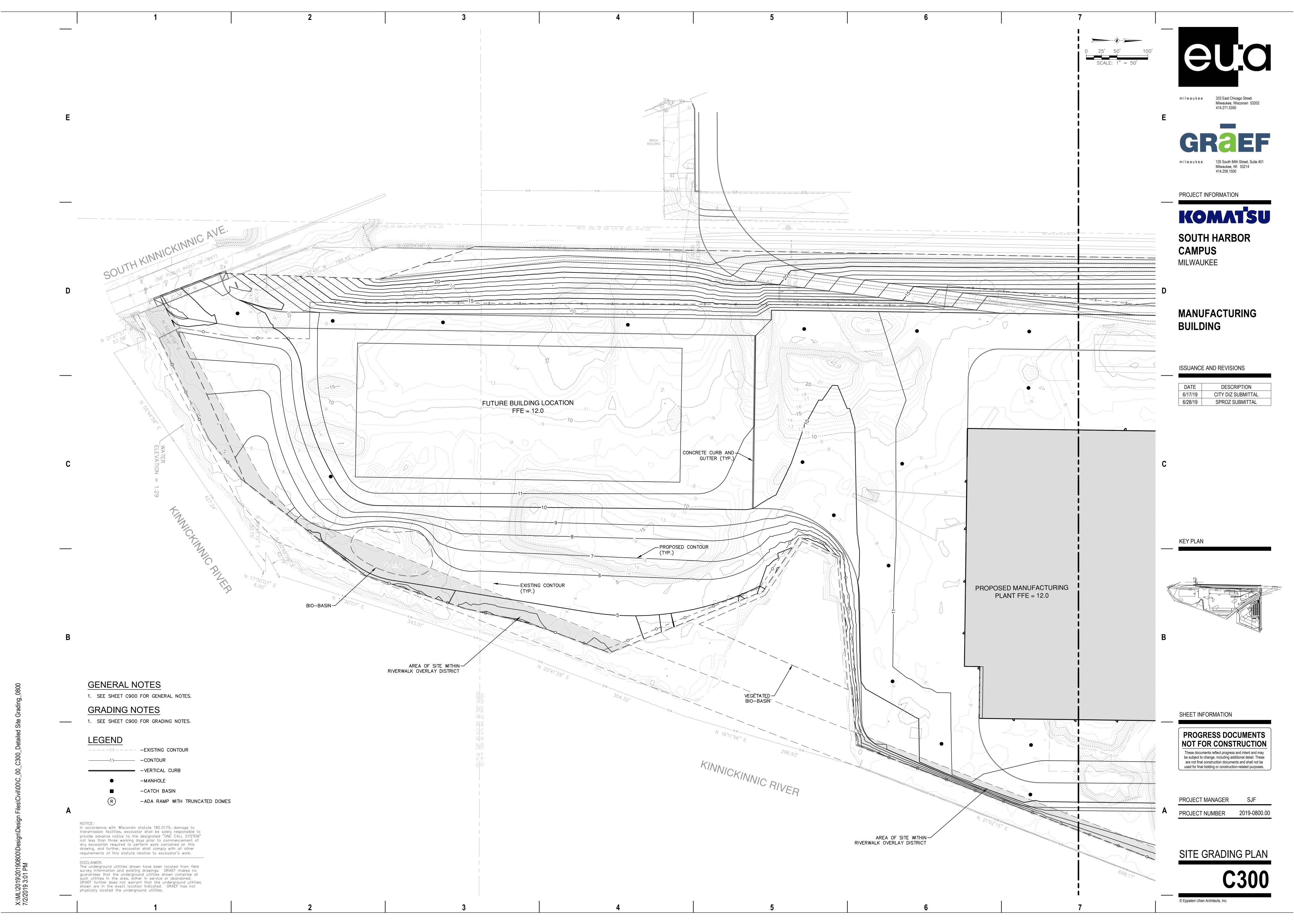


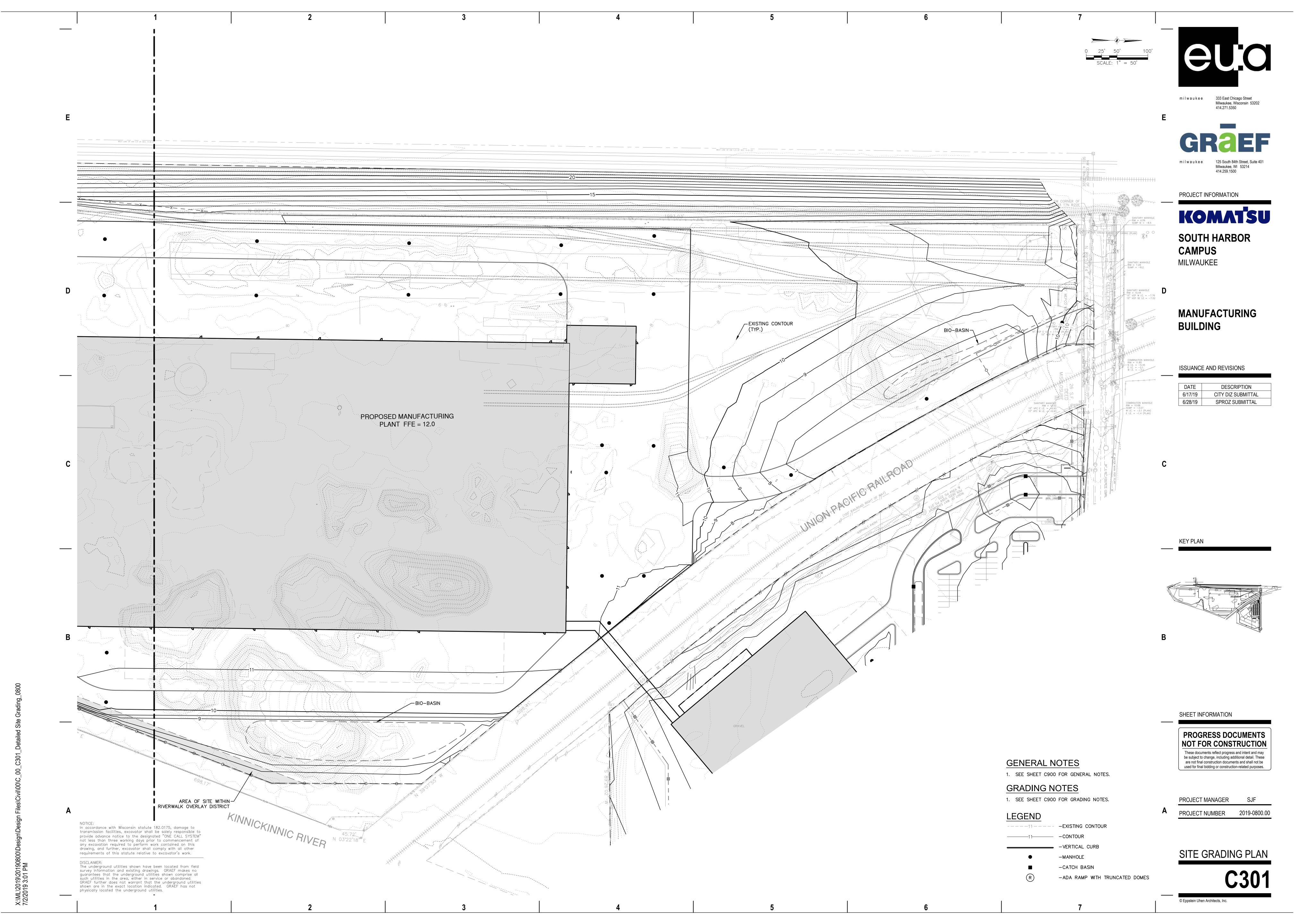


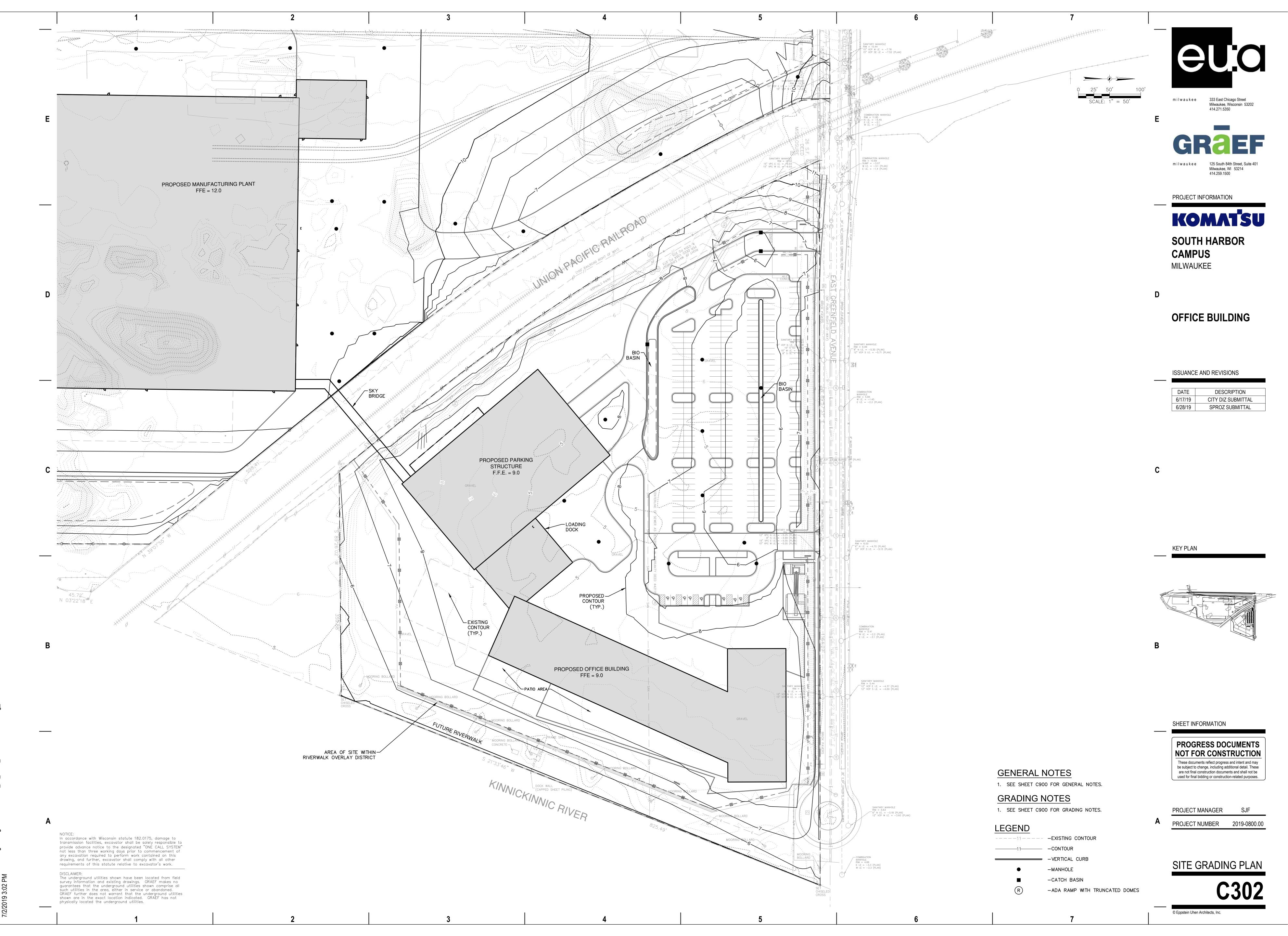




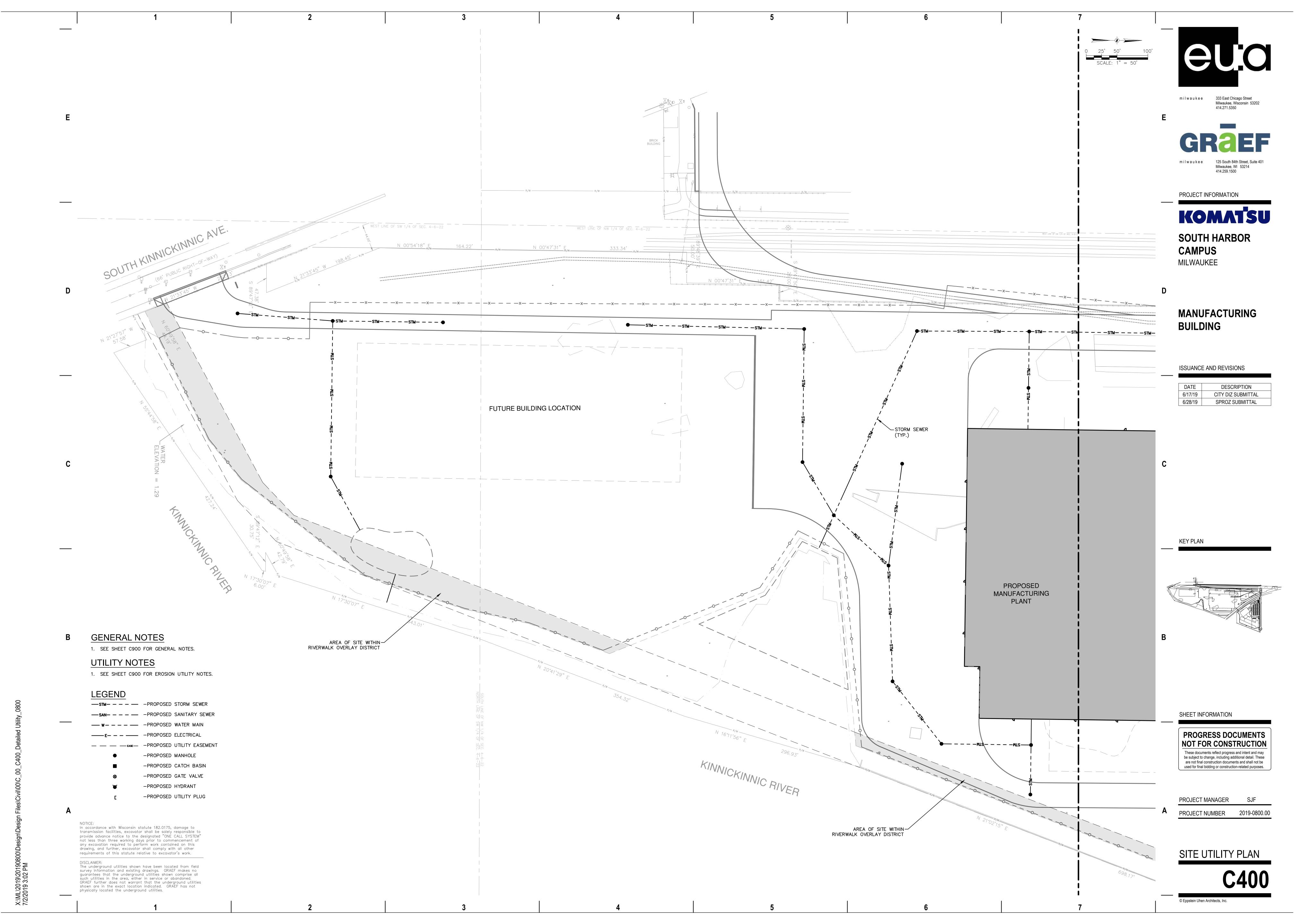


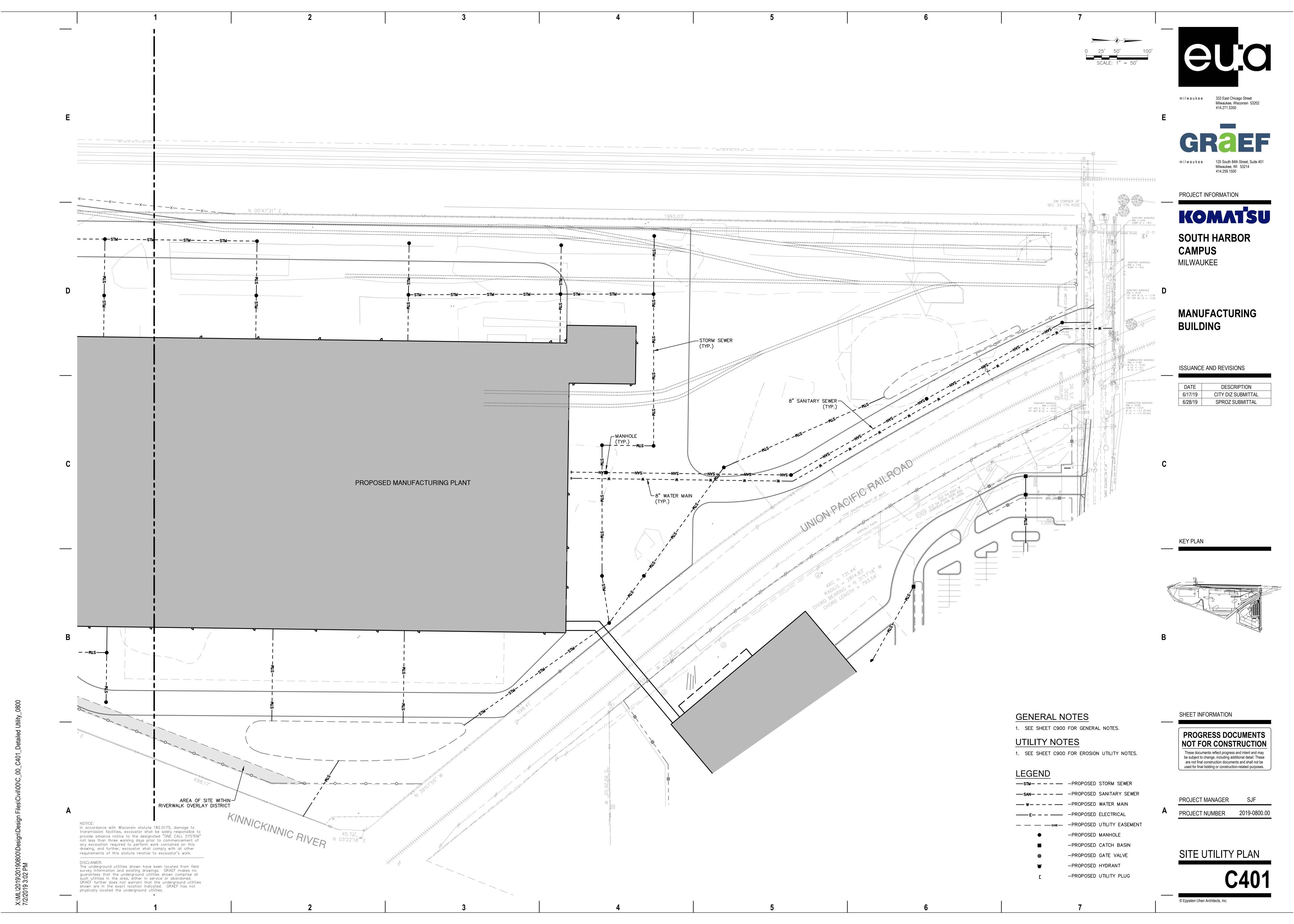


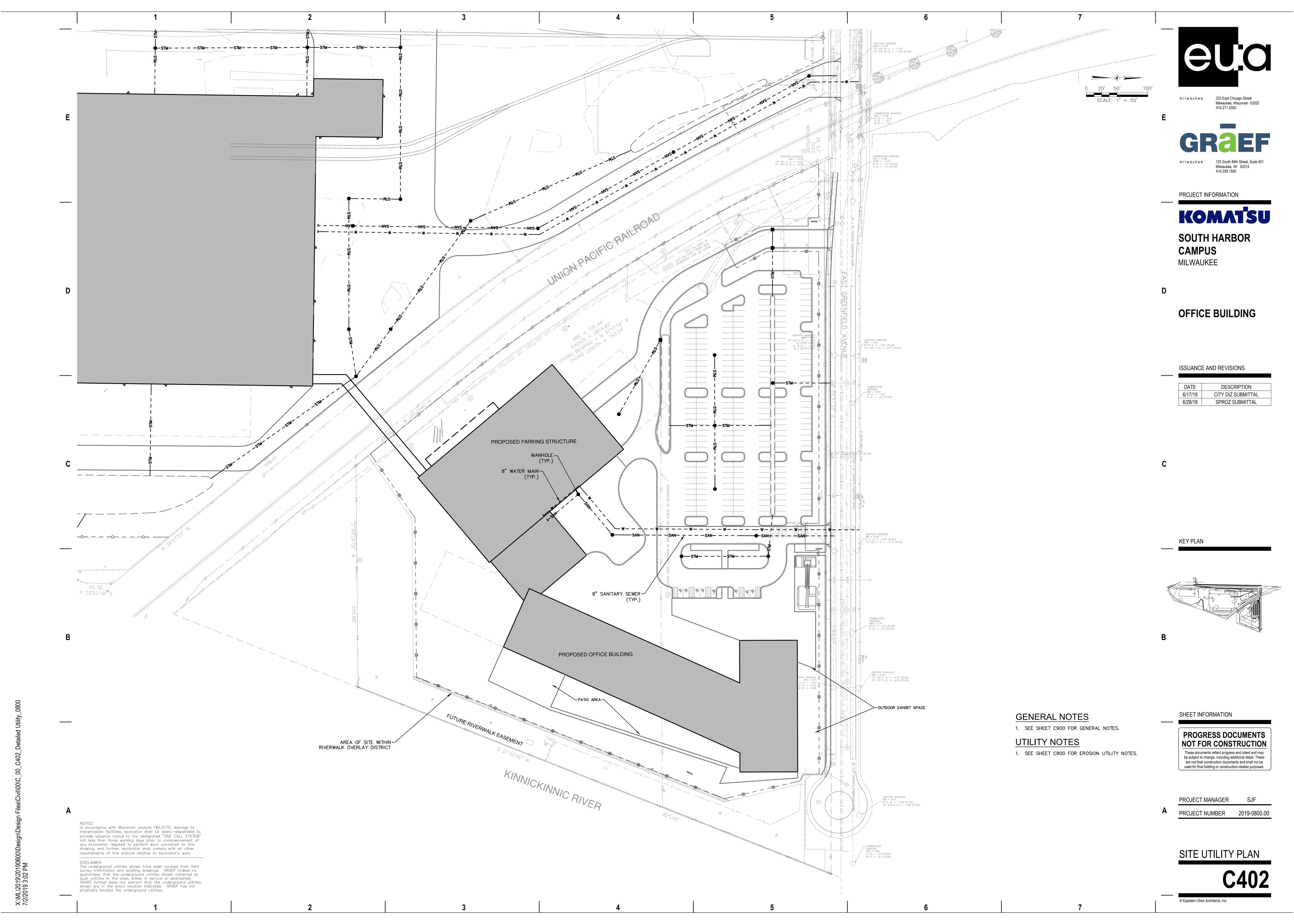


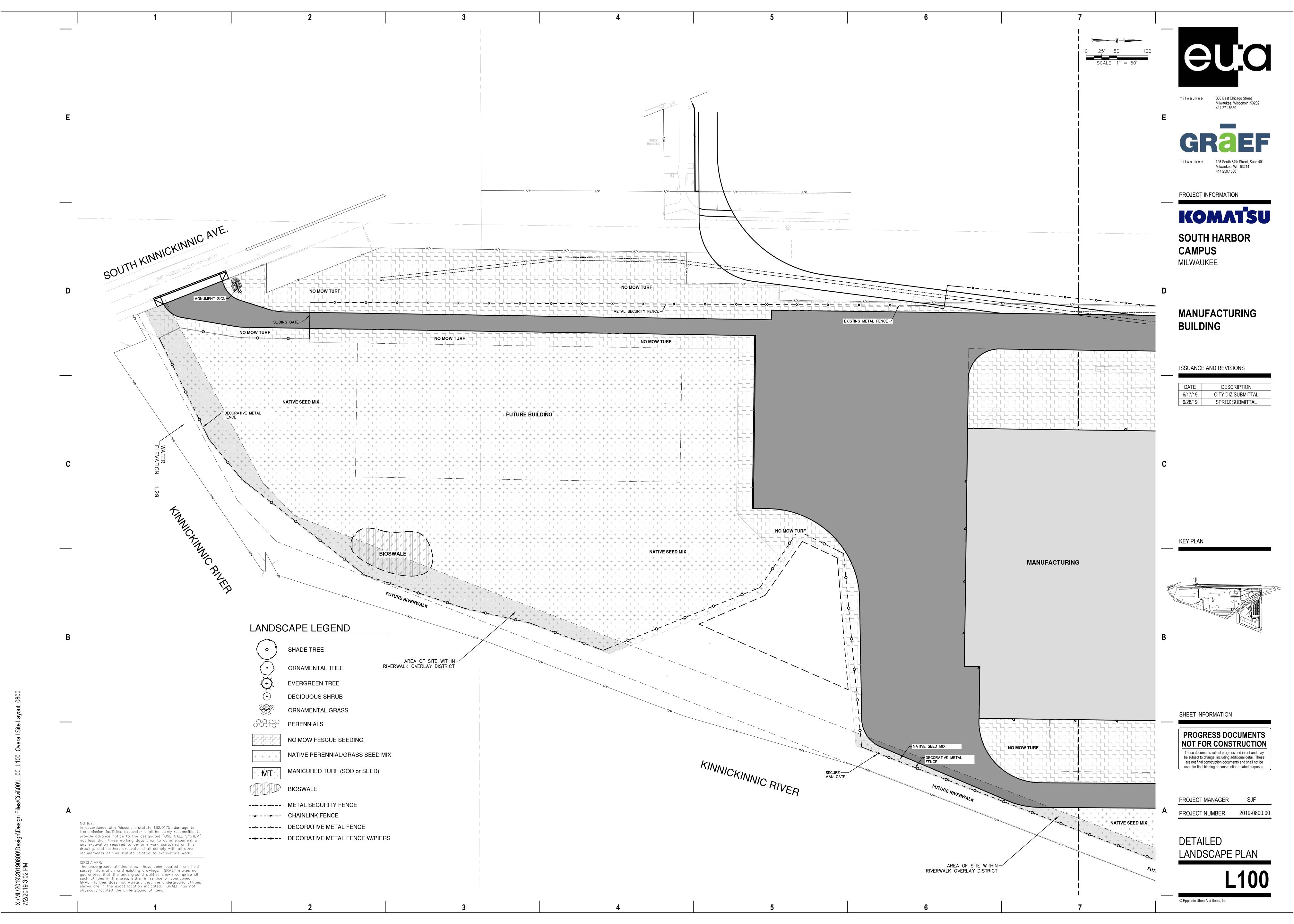


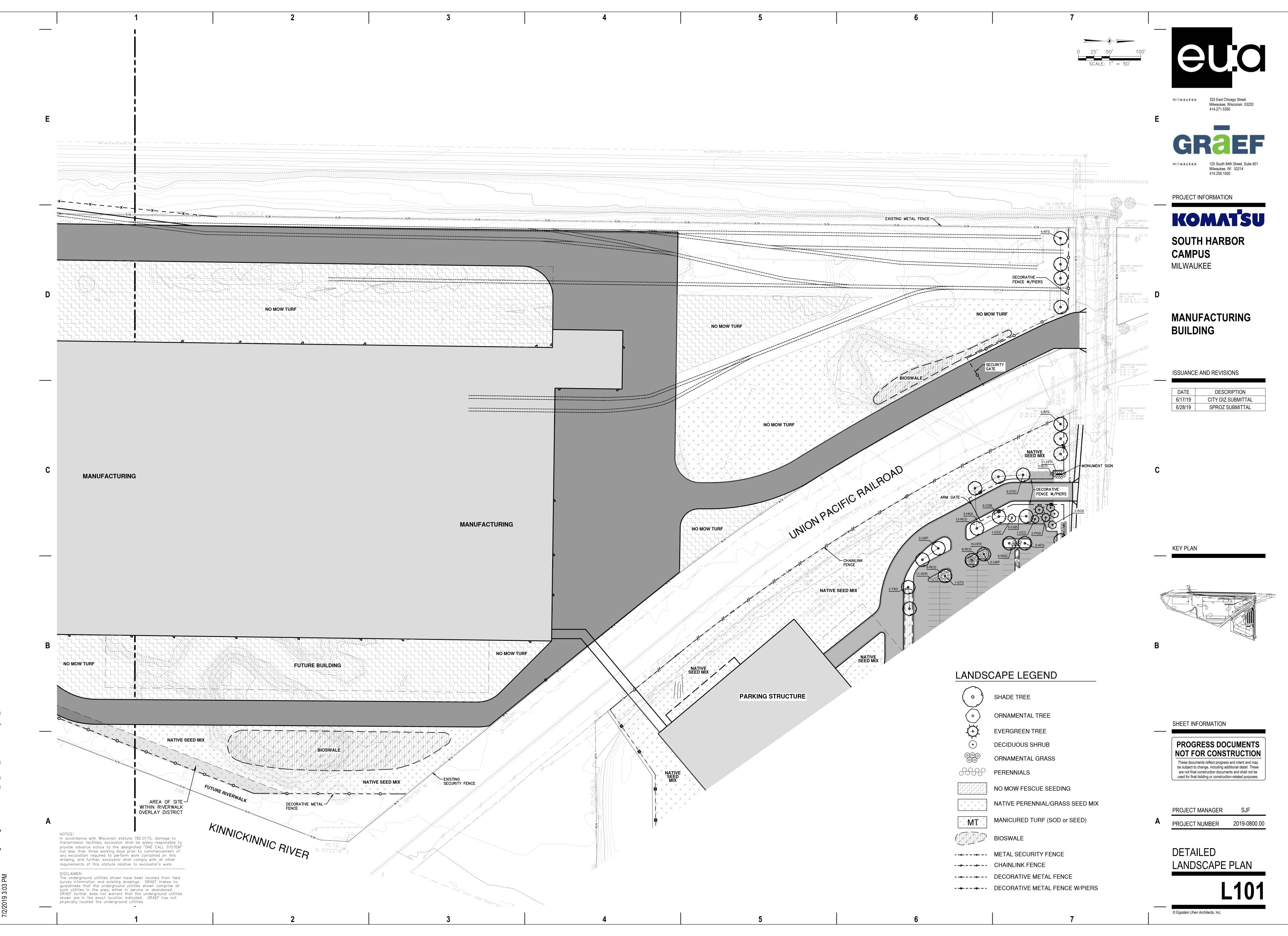
X:\ML\2019\20190800\Design\Design Files\Civil\00\C 00 C302 Detailed Site Grading



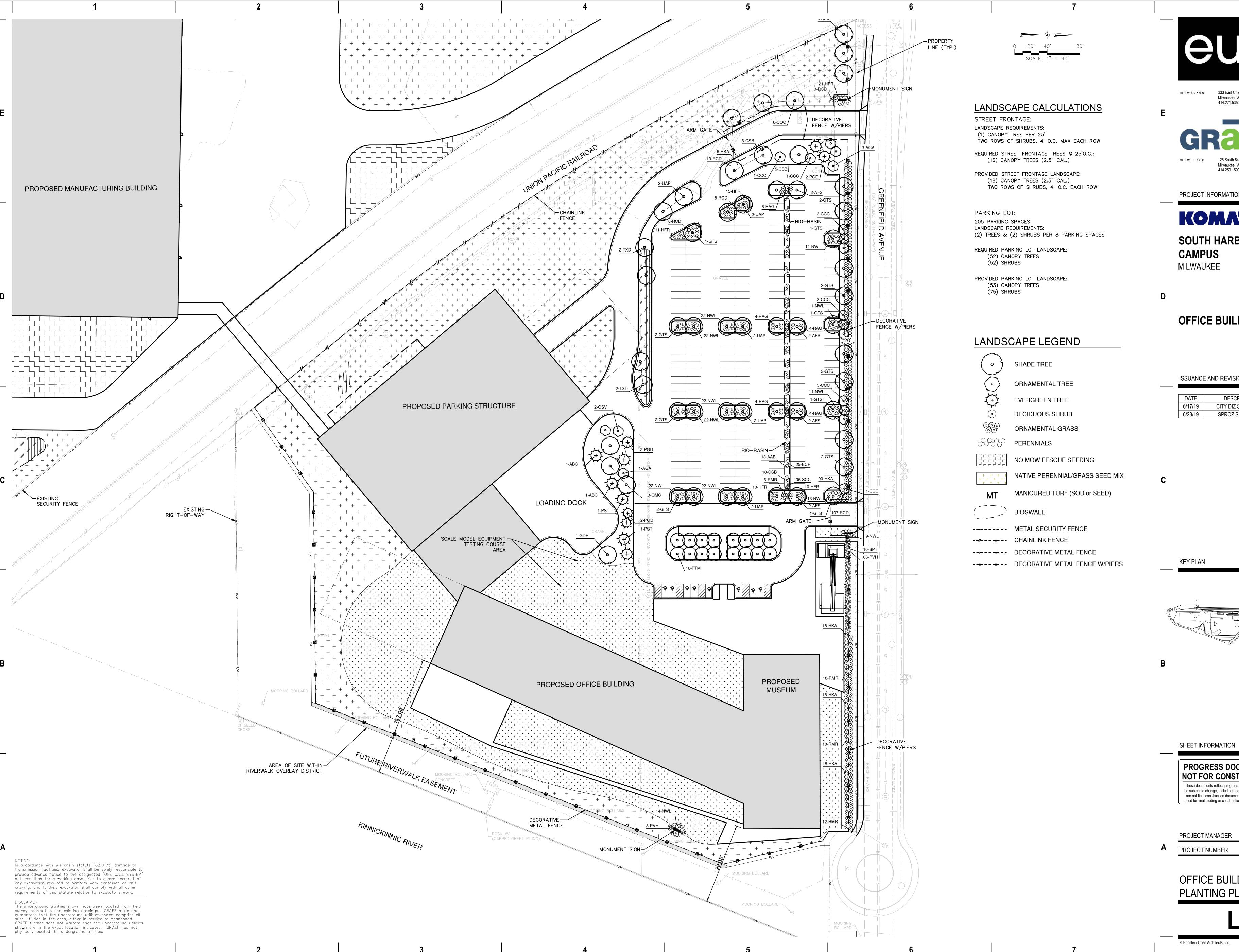








ML\2019\20190800\Design\Design Files\Civil\00\L 00 L101 Overall Site Layc



milwaukee 333 East Chicago Street Milwaukee, Wisconsin 53202 414.271.5350

125 South 84th Street, Suite 401 Milwaukee, WI 53214

PROJECT INFORMATION

# KOMATSU

414.259.1500

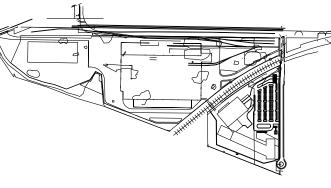
**SOUTH HARBOR CAMPUS** MILWAUKEE

OFFICE BUILDING

ISSUANCE AND REVISIONS

DATE	DESCRIPTION
6/17/19	CITY DIZ SUBMITTAL
6/28/19	SPROZ SUBMITTAL

KEY PLAN



SHEET INFORMATION

PROGRESS DOCUMENTS NOT FOR CONSTRUCTION These documents reflect progress and intent and may be subject to change, including additional detail. These are not final construction documents and shall not be used for final bidding or construction-related purposes.

PROJECT NUMBER 2019-0800.00

OFFICE BUILDING PLANTING PLAN

PLANT LIST

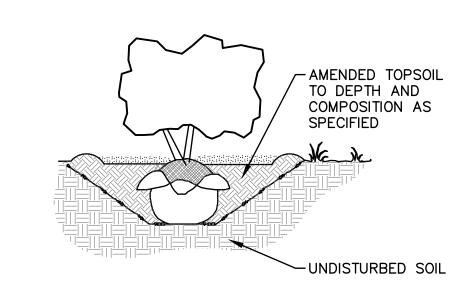
SHADE	TREES				
	DL BOTANICAL NAME	COMMON NAME	SIZE	SPACING	MATURE SIZE
AFS	Acer x freemanii 'Sienna'	Sienna Glenn Maple	2.5" BB	as shown	40'-50"h x 35'-40'w
COC	Celtis occidentalis 'Chicagoland'	Chicagoland Hackberry	2.5" BB	as shown	50'-60'h x 40'-50'w
GTS	Gleditsia triacanthos inermis 'Shademaster'	Shademaster Honeylocust	2.5" BB	as shown	50'-60'h x 30'-35'w
GDE	Gymnocladus dioicus 'Espresso'	Espresso Kentucky Coffeetree	2.5" BB	as shown	50'h x 50'w
PTM	Populus tremuloides	Quaking Aspen	2.5" BB	as shown	40'-50'h x 20'-30'w
QMC	Quercus macrocarpa	Bur Oak	2.0" BB	as shown	60'h x 80'w
TXD	Taxodium distichum	Baldcypress	2.5" BB	as shown	50'-70'h x 30'-40'w
UAP	Ulmus americana 'Princeton'	Princeton American Elm	2.5" BB	as shown	60'-80'h x 40'-60'w
EVERG	REEN TREES				
SYMBO	DL BOTANICAL NAME	COMMON NAME	SIZE	SPACING	<b>MATURE SIZE</b>
ABC	Abies concolor	White Fir	6'-8'-10' BB	as shown	50'h x 30'w
PGD	Picea glauca var. densata	Black Hills Spruce	6'-8'-10' BB	as shown	20'-40'h x 15-25'w
PST	Pinus strobus	White Pine	6'-8'-10' BB	as shown	80'h x 40'w
ORNAN	IENTAL TREES				
SYMBOL BOTANICAL NAME		COMMON NAME	SIZE	SPACING	MATURE SIZE
AGA	Amelanchier x grandiflora 'Autumn Brilliance'	•	10'-12'clump BB	as shown	20'h x 15'w
CCC	Cercis canadensis 'Columbus'	Eastern Redbud	8'-10'clump BB	as shown	20'h x 20'w
osv	Ostrya virginiana	Eastern Hop Hornbeam (Ironwood)	10'-12'clump BB	as shown	28'h x 24'w
DECIDU	JOUS SHRUBS				
SYMBOL BOTANICAL NAME		COMMON NAME	SIZE	SPACING	<b>MATURE SIZE</b>
AAB	Aronia arbutifolia 'Brilliantissima'	Brilliant Red Chokeberry	36" ht	5'	5'h x 5"w
CSB	Cornus sericea 'Bergeson Compact'	sericea 'Bergeson Compact' Bergeson Compact Dogwood		5'	4'-6'h x 4'-6"w
HKA	Hypericum kalmianum 'Ames' Ames St. John's Wort		18" ht	30"	2'-3'h x 2'-3'w
RAG Rhus aromatica 'Gro Low'		Gro Low Sumac	24" spread	5'	2'h x 7'w
RCD	Rosa 'Meidrifora' Coral Drift Rose		12" ht	30"	18"h x 30"w
RMR	Rosa 'Red Meidiland' Red Meidiland Rose		24" ht	3'	3'h x 3'w
PEREN	NIALS				
SYMB	BOTANICAL NAME	COMMON NAME	SIZE ▼	SPACIN -	MATURE SIZE
ECP	Echinacea purpurea	Purple Coneflower	1 gal.	24"	36"h x 24"w
HFR	Hemerocallis 'Fragrant Returns'	Fragrant Returns Daylily	1 gal.	18"	16"h x 18"w
NWL	Nepeta x faassenii 'Walker's Low'	Walker's Low Catmint	1 gal.	36"	24"h x 24-36"w
	IENTAL GRASSES & SEDGES				
SYMB		COMMON NAME		SPACIN -	MATURE SIZE
PVH	Panicum virgatum 'Heavy Metal'	Heavy Metal Switch Grass	1 gal.	36"	4'-5'h x 30"w
SCC	Schizachyrium scoparium 'Carousel'	Carousel Little Bluestem	1 gal.	24"	30"h x 30:w
SPT	Sporobolus heterolepis 'Tara'	Tara Dwarf Prairie Dropseed	1 gal.	24"	18"h x 24"w

-EXCAVATE PLANTING PIT TWICE THE DIAMETER OF BALL & EQUAL IN DEPTH -LOOSEN SUBSOIL W/PICK TO ENSURE POROSITY -PLACE PLANTING SOIL IN PLANTING PIT & FOOT TAMP -SELECT BEST VIEWING ANGLE, LIFT STOCK BY BALL &

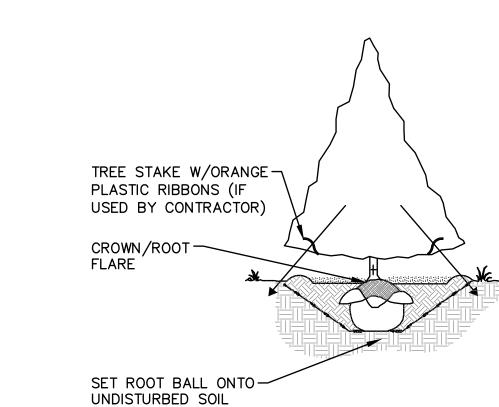
PLACE IN PLANTING PIT -UNWRAP TOP HALF OF ROOT BALL -BACKFILL TO FINISHED GRADE WITH AMENDED TOPSOIL & TAMP

-FORM 3" SAUCER TO ENCIRCLE STOCK & FILL WITH 3" SHREDDED BARK MULCH -WATER IMMEDIATELY & FREQUENTLY.

-PLANT SIZES SPECIFIED ARE MINIMUM ACCEPTABLE



## SHRUB PLANTING DETAIL



- PRIOR TO DIGGING TREE, MARK NORTH SIDE OF TRUNK. INSTALL TREE IN SAME ORIENTATION. - EXCAVATE PLANTING PIT 3-TIMES THE DIA. &

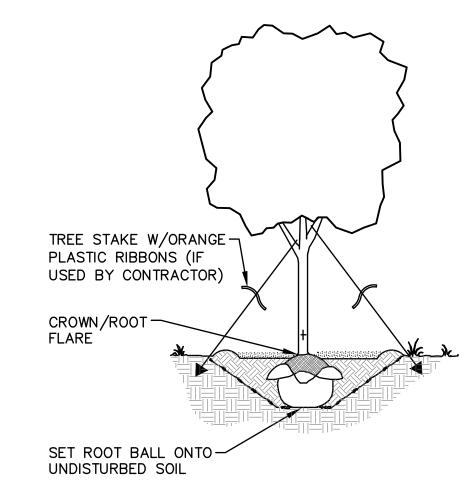
APROXIMATELY THE HEIGHT OF ROOT BALL DEPTH. ROOT FLARE SHALL BE AT OR SLIGHTLY HIGHER THAN ADJACENT F.G.

- LOOSEN SUBSOIL W/PICK TO ENSURE POROSITY. - SELECT BEST VIEWING ANGLE, LIFT STOCK BY BALL AND PLACE IN PLANTING PIT.

- CUT AND REMOVE ALL STRING AND WIRE AND UNWRAP TOP HALF OF ROOT BALL. BACKFILL PLANTING PIT WITH EXISTING SOIL UP TO BASE OF ROOT FLARE. PACK BACKFILL AROUND BASE OF ROOT BALL TO STABILIZE IT.

- BACKFILL REMAINDER OF PLANTING HOLE USING WATER PERIODICALLY TO REDUCE AIR POCKETS. - FORM 3" HT. SAUCER IN 6'-0" DIAMETER AROUND TREE & FILL WITH 3" SHREDDED HARDWOOD BARK MULCH. - KEEP MULCH 1-2 INCHES AWAY FROM TRUNK. WATER IMMEDIATELY & FREQUENTLY. - PLANT SIZES SPECIFIED ARE MINIMUM ACCEPTABLE.

#### VERGREEN PLANTING DETAIL



- PRIOR TO DIGGING TREE, MARK NORTH SIDE OF TRUNK. INSTALL TREE IN SAME ORIENTATION.

- EXCAVATE PLANTING PIT 3-TIMES THE DIA. & APROXIMATELY THE HEIGHT OF ROOT BALL DEPTH. ROOT FLARE SHALL BE AT OR SLIGHTLY HIGHER THAN ADJACENT F.G.

- LOOSEN SUBSOIL W/PICK TO ENSURE POROSITY.

- SELECT BEST VIEWING ANGLE, LIFT STOCK BY BALL AND PLACE IN PLANTING PIT.

- CUT AND REMOVE ALL STRING AND WIRE AND UNWRAP TOP HALF OF ROOT BALL. BACKFILL PLANTING PIT WITH EXISTING SOIL UP TO BASE OF ROOT FLARE. PACK BACKFILL AROUND BASE OF ROOT BALL TO

STABILIZE IT. - BACKFILL REMAINDER OF PLANTING HOLE USING WATER

PERIODICALLY TO REDUCE AIR POCKETS. - FORM 3" HT. SAUCER IN 6'-0" DIAMETER AROUND TREE & FILL WITH 3" SHREDDED HARDWOOD BARK MULCH. - KEEP MULCH 1-2 INCHES AWAY FROM TRUNK.

 WATER IMMEDIATELY & FREQUENTLY. - PLANT SIZES SPECIFIED ARE MINIMUM ACCEPTABLE.

## TREE PLANTING DETAIL

#### LANDSCAPING NOTES:

1. PLANT NAMES ARE ABBREVIATED ON THE DRAWINGS. SEE PLANT LIST FOR SYMBOLS, ABBREVIATIONS, BOTANICAL/COMMON NAMES, SIZES, ESTIMATED QUANTITIES (IF GIVEN) AND OTHER REMARKS.

2. PLANT MATERIALS ARE TO BE FURNISHED FREE OF PESTS OR PLANT DISEASES. PLANTS ARE SUBJECT TO OWNER'S ACCEPTANCE PRIOR TO INSTALLATION.

3. PLANT BEDS AND TREE PLANTING PITS ARE TO RECEIVE 3" DEEP LAYER OF SHREDDED HARDWOOD BARK MULCH.

5. MAINTAIN 72-INCH DIAMETER MINIMUM CLEAR SOIL AREA AROUND TREES IN MANICURED TURF AREAS. MULCH TREE

4. FORM 72-INCH, OR AS OTHERWISE INDICATED, WATERING BASIN AROUND ALL TREES NOT INSTALLED IN PAVED AREAS.

6. UNLESS OTHERWISE INDICATED, PLACE SHRUBS, PERENNIALS AND ORNAMENTAL GRASSES IN STRAIGHT ROWS, EQUALLY

7. FOLLOWING TESTING & ANALYSIS OF TOPSOIL, INCORPORATION OF RECOMMENDED AMENDMENTS, AND TOPSOIL PLACEMENT, ALL PLANT BED AREAS SHALL RECEIVE AMENDED PLANTING SOIL FOR A TOTAL OF 18" NON-COMPACTED PLANTING SOIL.

8. SEPARATE PLANTING BEDS FROM ADJACENT TURF AREAS WITH ALUMINUM EDGING.

RING WITH SPECIFIED DEPTH OF HARDWOOD BARK MULCH. SEE PLANTING DETAILS.

9. PLANT SUBSTITUTIONS WILL NOT BE PERMITTED UNLESS THE LANDSCAPE CONTRACTOR CAN DEMONSTRATE THE PLANTS ARE NOT AVAILABLE FROM NURSERY SOURCES LOCATED WITHIN 100 MILES FROM THE PROJECT SITE. ANY PROPOSED PLANT SUBSTITUTION WILL REQUIRE PRIOR REVIEW AND WRITTEN ACCEPTANCE BY THE LANDSCAPE ARCHITECT.

333 East Chicago Street milwaukee Milwaukee, Wisconsin 53202 414.271.5350

125 South 84th Street, Suite 401

Milwaukee, WI 53214 414.259.1500

PROJECT INFORMATION

milwaukee



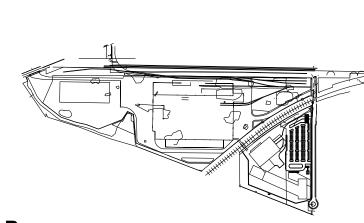
**SOUTH HARBOR CAMPUS** MILWAUKEE

MANUFACTURING **BUILDING** 

ISSUANCE AND REVISIONS

DATE	DESCRIPTION
6/17/19	CITY DIZ SUBMITTAL
6/28/19	SPROZ SUBMITTAL

KEY PLAN



SHEET INFORMATION

PROGRESS DOCUMENTS

NOT FOR CONSTRUCTION These documents reflect progress and intent and may be subject to change, including additional detail. These are not final construction documents and shall not be used for final bidding or construction-related purposes.

PROJECT MANAGER

PROJECT NUMBER 2019-0800.00

LANDSCAPE DETAILS, NOTES & PLANT LIST

© Eppstein Uhen Architects, Inc.

GROUND COVER / ORNAMENTAL GRASS / PERENNIAL PLANTING DETAIL

MANICURED TURF SEEDING

-TOPSOIL SHALL CONFORM TO PROPERTIES AS SPECIFIED.

IN WRITTEN SPECIFICATION

MOW & MAINTAIN AS SPECIFIED.

-CONTRACTOR TO PROVIDE FINISHED TURF GRADE PER DRAWINGS

WITH UNIFORM, NATURAL SLOPES PRIOR TO THE SOWING OF SEED. SEED BLEND & APPLICATION PROCEDURES ARE DESCRIBED

-LANDSCAPE CONTRACTOR SHALL ESTABLISH VIGOROUS GROWTH AND

3 → 3" BARK MULCH GROUNDCOVER/PERENNIAL OR ORNAMENTAL GRASS - AMENDED TOPSOIL TO DEPTH AND COMPOSITION AS SPECIFIED

SEED BLEND WITH EROSION CONTROL

AMENDED TOPSOIL TO DEPTH AND

COMPOSITION AS SPECIFIED.

SEED BLEND WITH 1/2" TO 1 1/2"

COMPOSITION AS SPECIFIED.

CHOPPED, WEED-FREE STRAW

- AMENDED TOPSOIL TO DEPTH AND

-TOPSOIL SHALL CONFORM TO PROPERTIES AS DESCRIBED IN WRITTEN SPECIFICATION.

-CONTRACTOR SHALL PROVIDE SEED GERMINATION AND ESTABLISH VIGOROUS PLANT

-CONTRACTOR SHALL PERFORM MAINTENANCE SERVICES IN ORDER TO PROVIDE

ADEQUATE WEED CONTROL. SEE WRITTEN SPECIFICATION FOR DETAILED

PRAIRIE / WILDFLOWER SEEDING

-CONTRACTOR TO PROVIDE FINISHED TURF GRADE PER DRAWINGS WITH UNIFORM,

-SEED BLEND & APPLICATION PROCEDURES ARE DESCRIBED IN WRITTEN

-SEE LANDSCAPE PLAN FOR LOCATION OF VARIOUS SEED MIXES.

NATURAL SLOPES PRIOR TO THE SOWING OF SEED.

GROWTH AS DESCRIBED IN WRITTEN SPECIFICATION.

MAINTENANCE SERVICES AND DURATION.

MAT OR 1" OR 2" CHOPPED, WEED FREE

STRAW. SEE WRITTEN SPECIFICATIONS

-LAYOUT PLANT MATERIAL AT SPACING AS SHOWN PER PLANT MATERIALS SCHEDULE -HAND BROADCAST UNIFORM 3" HARDWOOD MULCH THROUGHOUT GROUNDCOVER / PERENNIAL / ORNAMENTAL GRASS BED. -FLOOD IMMEDIATELY & WATER FREQUENTLY PER WRITTEN SPECIFICATIONS -PLANT SIZES SPECIFIED ARE MINIMUM ACCEPTABLE