# **City of Milwaukee**

# New Bus Stop Proposals from MCTS for Service Improvements (June 2021 Submittal)

Jeff Sponcia, Planning Manager – 414-343-1726 jsponcia@mcts.org



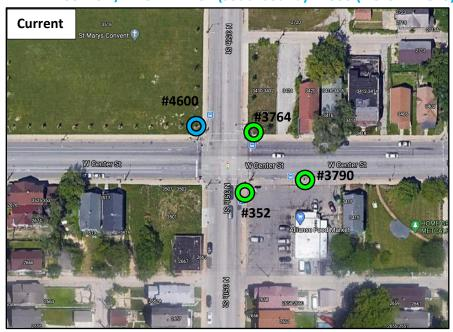
= proposed new bus stop location

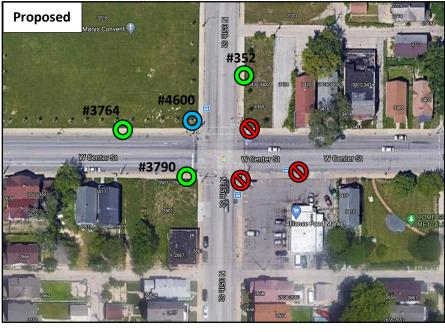


= existing bus stop location to be removed

# N 35<sup>TH</sup> ST / W CENTER ST – THREE BUS STOP RELOCATIONS

- N 35<sup>TH</sup> ST / W CENTER ST (northbound) #352
- N 35<sup>TH</sup> ST / W CENTER ST (westbound) #3764
- N 35<sup>TH</sup> ST / W CENTER ST (eastbound) #3790
- N35<sup>TH</sup> ST / W CENTER ST (southbound) #4600 (NO CHANGES)





# N 35<sup>TH</sup> ST / W CENTER ST (northbound) #352







## Route

Northbound Route 35

https://platform.remix.com/map/e11b23f5?latlng=43.04913,-87.99589,10.048

## **Reasons for Bus Stop Relocation**

Current location abuts busy parking lot. Relocating away from parking lot enhances pedestrian safety. Current location allows service to front door only, rear door in driveway. Adjusting to farside of Center allows service at both front and rear doors.

#### Rides per Weekday

21 on/40 off (Fall 2019 data)

#### **Proximity to Adjacent Stops**

Preceded by stop 825' to south (NB 35<sup>th</sup> & Clarke); Followed by stop 515' to north (NB 35<sup>th</sup> & Hadley)

#### **County Supervisory District**

Sup. Marcelia Nicholson #5

#### **City Aldermanic District**

Russell W. Stamper, II #15

#### **Current ADA-Compliance Status**

ADA compliant, meets standards

### **Pedestrian Safety**

Enhances safety. Room for bus shelter if desired.

## **Parking Spaces Impacted**

Requesting No Parking Bus Stop from NEC radius to 105' north

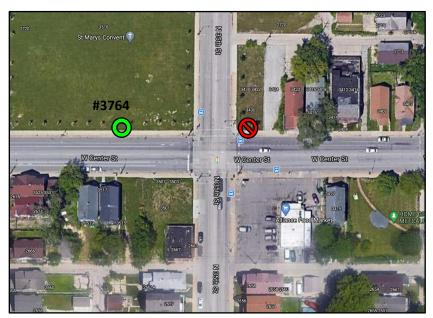
#### **Stop History**

Long-standing Route 35 bus stop. Bus operators ride the Route 35 back to FDL Station (35<sup>th</sup> & Chambers) following shift changes on the Route 22 (35<sup>th</sup> & Center).

#### **Transit Stop Committee Feedback**

Recommends relocation of bus stop to improve pedestrian safety.

# N 35<sup>TH</sup> ST / W CENTER ST (westbound) #3764







#### Route

Northbound Route 35

https://platform.remix.com/map/e11b23f5?latlng=43.04913,-87.99589,10.048

#### **Reason for New Bus Stop Location**

Move farside to accommodate Bus Operator relief point, keeping the WB right turn lane open when bus is stopped.

#### Rides per Weekday

38 on/52 off (Fall 2019 data)

#### **Proximity to Adjacent Stops**

Preceded by stop 1,050' to east (WB Center & 32nd);

Followed by stop 490' to west (WB Center & 37th)

#### **County Supervisory District**

Sup. Marcelia Nicholson #5

#### **City Aldermanic Districts**

Russell W. Stamper, II #15

#### **Current ADA-Compliance Status**

ADA compliant, meets standards

#### **Pedestrian Safety**

No concerns. Room for bus shelter, if desired.

#### **Parking Spaces Impacted**

Requesting No Parking Bus Stop from NWC radius to 105' west

#### **Stop History**

Long-standing Route 22 stop. Relief point for the WB Route 22, where buses switch drivers during shift changes.

#### **Transit Stop Committee Feedback**

Recommends relocation of bus stop to improve pedestrian safety.

N 35<sup>TH</sup> ST / W CENTER ST (eastbound) #3790







#### Route

Northbound Route 35

https://platform.remix.com/map/e11b23f5?latlng=43.04913,-87.99589,10.048

#### **Reason for New Bus Stop Location**

Current location abuts busy parking lot. Relocating away from parking lot enhances pedestrian safety.

#### Rides per Weekday

58 on/28 off (Fall 2019 data)

#### **Proximity to Adjacent Stops**

Preceded by stop 630' to west (EB Center & 37<sup>th</sup>);

Followed by stop 915' to east (EB Center & 32<sup>nd</sup>)

#### **County Supervisory District**

Sup. Marcelia Nicholson #5

#### **City Aldermanic District**

Russell W. Stamper, II #15

#### **Current ADA-Compliance Status**

ADA compliant, meets standards

#### **Pedestrian Safety**

No concerns. Room for bus shelter, if desired.

#### **Parking Spaces Impacted**

Requesting No Parking Bus Stop from SWC radius to 100' west, mount on existing light pole.

#### **Stop History**

Long-standing Route 22 stop. Relief point for the EB Route 22, where buses switch drivers during shift changes.

## **Transit Stop Committee Feedback**

Recommends relocation of bus stop to improve pedestrian safety.