

3122 NORTH PINE ISLAND ROAD, SUNRISE, FLORIDA 33351 TEL. (954) 742-0797 FAX (954) 742-3093

GOLDENHOLZ & ASSOCIATES ARCHITECTS & PLANNERS P.A.



7-23-2014

PROJECT No. 14010

HEET NO.

NOTES: 1. BEARINGS ARE REFERENCED TO GRID NORTH OF THE WISCONSIN COORDINATE SYSTEM, SOUTH ZONE (NAD '27). THE SOUTH LINE OF THE SOUTHWEST 1/4 OF SECTION 20 HAS A BEARING OF SOUTH 88°57'51" WEST (JANUARY 1993 DATUM) 2. THIS SURVEY WAS PREPARED BASED ON CHICAGO TITLE INSURANCE COMPANY TITLE COMMITMENT NO. 1172714, EFFECTIVE DATE OF OCTOBER 30, 2003, WHICH LISTS THE FOLLOWING EASEMENTS AND/OR RESTRICTIONS: 10. THE SUBJECT PREMISES ARE SITUATED WITHIN THE AREA DESIGNATED AS THE PABST BREWING COMPANY HISTORIC DISTRICT PURSUANT TO A RESOLUTION ADOPTED BY THE COMMON COUNCIL OF THE CITY OF MILWAUKEE ON JULY 30, 1985, A CERTIFIED COPY OF WHICH WAS RECORDED IN THE OFFICE OF THE REGISTER OF DEEDS FOR MILWAUKEE COUNTY SITUATED ON WEST JUNEAU AVENUE IN THE CITY OF MILWAUKEE, MILWAUKEE COUNTY, WISCONSIN ON AUGUST 16, 1985, ON REEL 1784, IMAGE 836, AS DOCUMENT NO. 5836790. COMPRISES PARCELS 1, 2, 3, 5 AND 7 EXCEPT VACATED NORTH 10TH STREET AND LANDS WEST OF VACATED NORTH 9TH STREET. DECEMBER 9, 2003 JUNEAU AVENUE PARTNERS LLC SURVEY NO. 160603 - MHK 11. EASEMENT RECORDED AS DOCUMENT NO. 3810696. AFFECTS SITE BY LOCATION -SHOWN 12. UTILITY EASEMENT GRANTED TO WISCONSIN ELECTRIC POWER COMPANY RECORDED AS DOCUMENT NO. 3875202. AFFECTS SITE BY LOCATION - SHOWN PLAT OF THE THE TOWN 13. EASEMENT RECORDED AS DOCUMENT NO. 4001251. AFFECTS SITE BY LOCATION -SHOWN OF MILWAUKEE ON THE 14. EASEMENT RECORDED AS DOCUMENT NO. 4976875. AFFECTS SITE BY LOCATION -WEST SIDE OF THE SHOWN 15. COVENANTS, CONDITIONS AND RESTRICTIONS AND EASEMENTS (BUT OMITTING ANY RIVER SUCH COVENANT. CONDITION OR RESTRICTION BASED ON RACE, COLOR, RELIGION, SEX, HANDICAP, FAMILIAL STATUS, OR NATIONAL ORIGIN, UNLESS AND ONLY TO THE EXTENT METAL THAT SAID COVENANT (A) IS EXEMPT UNDER CHAPTER 42, SECTION 3607 OF THE UNITED STORAGE TANK STATES CODE. OR (B) RELATES TO HANDICAP BUT DOES NOT DISCRIMINATE AGAINST HANDICAPPED PERSONS) SET FORTH IN INDENTURE RECORDED AS DOCUMENT NO. 4527503, AAG PROVIDING FOR NO FORFEITURE OR REVERSION OF TITLE IN CASE OF VIOLATION. SHOWN PARA $\langle \rangle$ 16. EASEMENT RECORDED AS DOCUMENT NO. 4524470. SHOWN. FREEWAY LOT 12 17. EASEMENT RECORDED AS DOCUMENT NO. 4524471. SHOWN. WEST 580.437 sq.ft. 13.3250 acres 18. EASEMENT RECORDED AS DOCUMENT NO. 4413097. SHOWN. BLOCK 121 LOT 14 19. EASEMENT RECORDED AS DOCUMENT NO. 7046592. SHOWN. PARCEL 6 20. DEED OF EASEMENT GRANTED TO WARNER AMEX CABLE COMMUNICATIONS COMPANY ATER MAIN OF MILWAUKEE RECORDED AS DOCUMENT NO. 5805474. GENERAL IN NATURE - CANNOT DWATER MAIN FASEMENT - DOC. NO. 4524 BE PLOTTED. W. MCKINLEY AVE VACATED 3. TUNNELS ARE SHOWN BY APPROXIMATE CENTER LINE FROM RECORD PLANS AND INFORMATION PROVIDED BY OTHERS. R SEWER EASEMENT - DOC. NO. 4413097-LOT 10 ICK BUILDING VACATED ALLEY 4. Z Z ずみだの LOT 8 PARCEL BLOCK 126 CONCRETE SILOS LOT 14 PARCEL 1 LOT 9 ΕΑΣΈΜΕΝΤ ΤΟ WISCÓNSIN CTRIC POWER COMPANY AND WISCONSIN /TELEPHONE DÓC. NO. ERE B 2 STORY ASPHALT LOT 9 PARCEL Г 16 🕴 LOT 17 5 STORY BRICK BUILDING LOT 10 I OT 11 BRICK BUILDING ASPHAL BLOCK 128 WER EASEN NO. 4368795 S 88°57'51" W 2643.24' SW CORNER, SW 1/4 SOUTH LINE, SW 1/4, SECTION 20-7-22 SECTION 20-7-22 S 88'58'32" W 285.69' NORTH LINE, NW 1/4, SECTION 29-7-22 89°02'07" W 801.41' WEST JUNEAU AVENUE NW CORNER, NW 1/4 PUBLIC STREF N<u>88'58'32" E 301.73</u> SECTION 29-7-22 89°02'07" E 742.30' A A ASPHAL ALSO DESCRIBED AS: **3 STORY BRICK BUILDING** PARCEL 2 LOTS 1 THRU 5 INCLUSIVE, AND LOTS 10 THRU 14 INCLUSIVE, IN BLOCK 121, LOTS 1 THRU 16 7 STORY BRICK BUILDING VFRHFAD 7.877 dcres C 20103'49" W 342.56' **WALKWAY** 1/2 OF N.W. 1/4 SEC. 29 SUBD. OF N. 30 ACRES OF W. BOUNDED AND DESCRIBED AS FOLLOWS: IOT 14 BLOCK 200 1124 N. 11TH ST. 5 STORY BRICK AND CONCRETE BUILDING OT 6 LOT 6 S S

INCLUSIVE IN BLOCK 126, LOTS 1 THRU 21 INCLUSIVE IN BLOCK 127, LOTS 1 THRU 13 INCLUSIVE IN BLOCK 128, THE VACATED ALLEYS IN SAID BLOCKS, VACATED NORTH 9TH STREET, VACATED NORTH 10TH STREET, VACATED 11TH STREET AND VACATED WEST MCKINLEY AVENUE ADJOINING SAID BLOCKS, EXCEPTING THEREFROM THAT PART OF SAID LOTS AND VACATED STREETS AND ALLEYS TAKEN FOR NORTH-SOUTH FREEWAY, ALL IN THE PLAT OF MILWAUKEE ON THE WEST SIDE OF THE RIVER IN THE SOUTHWEST 1/4 AND SOUTHEAST 1/4 OF THE SOUTHWEST 1/4 OF SECTION 20, TOWN 7 NORTH, RANGE 22 EAST, IN THE CITY OF MILWAUKEE, MILWAUKEE COUNTY, WISCONSIN,

COMMENCING AT THE SOUTHEAST CORNER OF SAID SOUTHWEST 1/4 SECTION; THENCE SOUTH 88'57'51" WEST ALONG THE SOUTH LINE OF SAID SOUTHWEST 1/4 SECTION 661.72 FEET A POINT; THENCE NORTH 57'04'02" WEST 270.43 FEET TO THE MOST EASTERLY CORNER OF LOT 1 IN SAID BLOCK 128 AND THE POINT OF BEGINNING OF LANDS TO BE DESCRIBED; THENCE SOUTH 32'55'58" WEST ALONG THE NORTHWESTERLY LINE OF NORTH 8TH STREET 150.00 FEET TO A POINT; THENCE SOUTH 49'39'57" WEST ALONG SAID NORTHWESTERLY LINE 15.66 FEET TO A POINT; THENCE SOUTH 44°26'50" WEST 23.62 FEET TO THE NORTH LINE OF WEST JUNEAU AVENUE; THENCE SOUTH 88'58'32" WEST ALONG SAID NORTH LINE 285.69 FEET TO A POINT; THENCE SOUTH 89'02'07" WEST ALONG SAID NORTH LINE 801.41 FEET TO THE EAST LINE OF THE NORTH-SOUTH FREEWAY; THENCE NORTH 00'35'01" WEST 441.62 FEET TO A POINT; THENCE NORTHEASTERLY 44.42 FEET ALONG SAID EAST LINE AND THE ARC OF A CURVE WHOSE CENTER LIES TO THE SOUTHEAST. WHOSE RADIUS IS 53.00 FEET AND WHOSE CHORD BEARS NORTH 23'02'48" EAST 43.13 FEET TO A POINT; THENCE NORTH 50°25'01" EAST ALONG SAID EAST LINE 40.96 FEET TO A POINT; THENCE NORTH 31°43'20" EAST ALONG SAID EAST LINE 89.02 FEET TO A POINT; THENCE NORTH 44°26'31" EAST ALONG SAID EAST LINE 55.38 FEET TO A POINT; THENCE NORTH 43"13" EAST ALONG SAID EAST LINE 37.24 FEET TO A POINT; THENCE NORTH 44"14'44" EAST ALONG SAID EAST LINE 15.29 FEET TO A POINT; THENCE NORTH 69'46'25" EAST ALONG SAID EAST LINE 187.43 FEET TO THE SOUTHWESTERLY LINE OF WEST WINNEBAGO STREET; THENCE SOUTH 57'04'02" EAST ALONG SAID SOUTHWESTERLY LINE 1019.13 FEET TO THE POINT OF BEGINNING. CONTAINING 13.3250 ACRES.

BLOCK 161 IN PLAT OF THE EAST 1/2 OF THE NORTHWEST 1/4 OF SECTION 29, LOTS 2 THRU 17 INCLUSIVE IN BLOCK 197 AND LOTS 2, 3, 16 AND 17 IN BLOCK 200 IN SUBDIVISION OF THE NORTH 30 ACRES OF THE WEST 1/2 OF THE NORTHWEST 1/4 OF SECTION 29, VACATED NORTH 9TH STREET ADJOINING SAID BLOCKS, THE EAST 1/2 OF VACATED NORTH 10TH STREET ADJOINING SAID BLOCK 197, THE WEST 1/2 OF VACATED NORTH 10TH STREET ADJOINING LOTS 16 AND 17 IN SAID BLOCK 200 AND THE VACATED PORTION OF NORTH 11TH STREET ADJOINING LOTS 2 AND 3 IN SAID BLOCK 200. ALL IN THE NORTHEAST 1/4 AND NORTHWEST 1/4 OF THE NORTHEAST 1/4 OF SECTION 29, TOWN 7 NORTH, RANGE 22 EAST, IN THE CITY OF MILWAUKEE, MILWAUKEE COUNTY, WISCONSIN, BOUNDED AND DESCRIBED AS FOLLOWS:

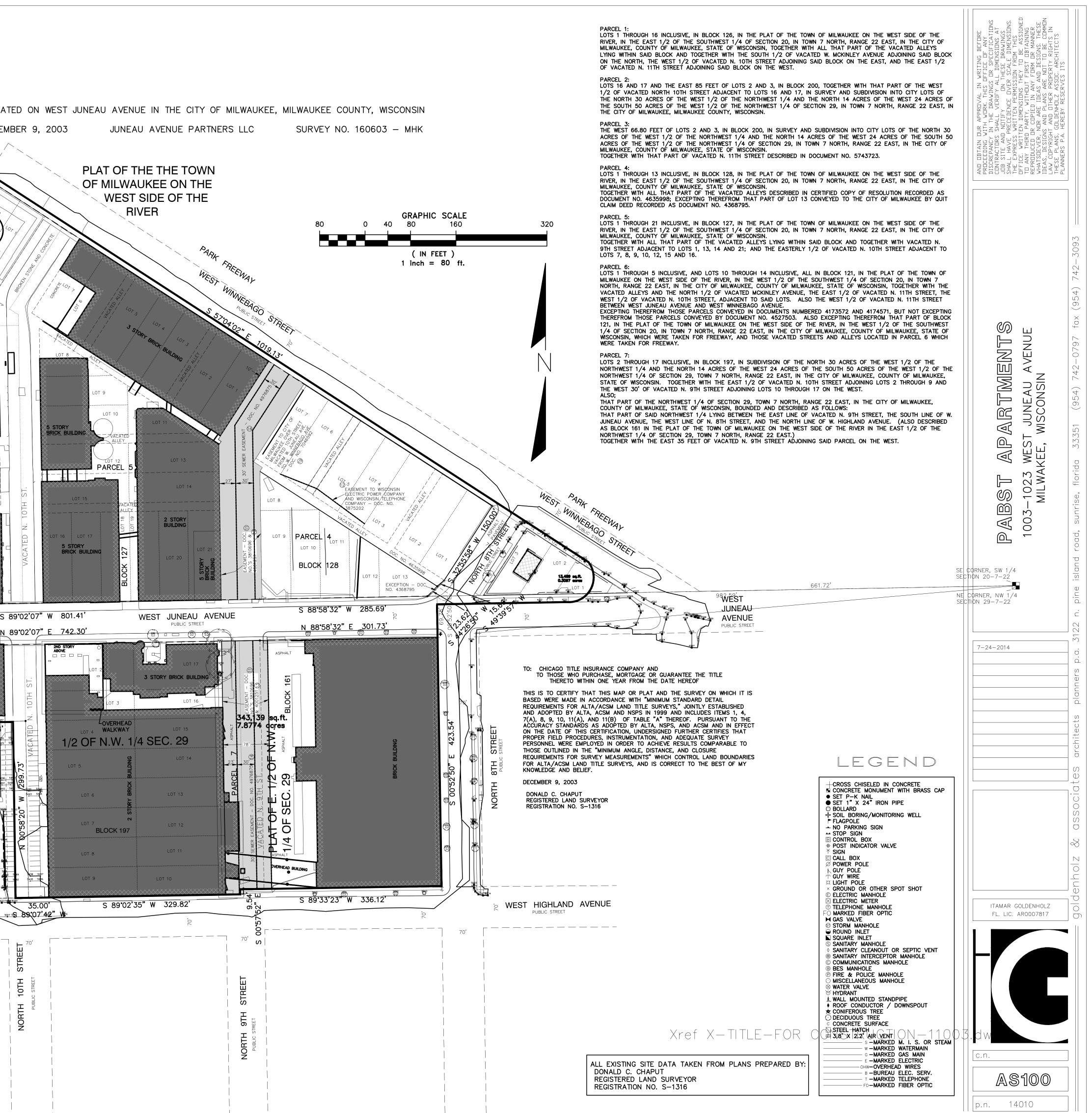
COMMENCING AT THE NORTHEAST CORNER OF SAID NORTHWEST 1/4 SECTION; THENCE SOUTH 88*57'51" WEST ALONG THE NORTH LINE OF SAID NORTHWEST 1/4 SECTION 982.59 FEET TO THE NORTHERLY EXTENSION OF THE WEST LINE OF NORTH 8TH STREET; THENCE SOUTH 00"52'50" EAST 69.78 FEET TO THE NORTHEAST CORNER OF SAID BLOCK 161 AND THE POINT OF BEGINNING OF THE LANDS TO BE DESCRIBED; THENCE CONTINUING SOUTH 00°52'50" EAST ALONG THE WEST LINE OF NORTH 8TH STREET 423.54 FEET TO THE NORTH LINE OF WEST HIGHLAND AVENUE; THENCE SOUTH 89'33'23" WEST ALONG SAID NORTH LINE 336.12 FEET TO A POINT; THENCE SOUTH 00'57'52" EAST ALONG SAID NORTH LINE 9.54 FEET TO A POINT; THENCE SOUTH 89'02'35" WEST ALONG SAID NORTH LINE 329.82 FEET TO A POINT; THENCE SOUTH 89'07'42" WEST 35.00 FEET TO A POINT: THENCE NORTH 00°58'20" WEST 299.73 FEET TO A POINT: THENCE SOUTH 89°03'49" WEST 342.56 FEET TO THE EAST LINE OF NORTH 11TH STREET; THENCE NORTH 00'54'34" WEST ALONG SAID EAST LINE 129.71 FEET TO THE SOUTH LINE OF WEST JUNEAU AVENUE: THENCE NORTH 89°02'07" EAST ALONG SAID SOUTH LINE 742.30 FEET TO A POINT; THENCE NORTH 88'58'32" EAST ALONG SAID SOUTH LINE 301.73 FEET TO THE POINT OF BEGINNING. CONTAINING 7.8774 ACRES.

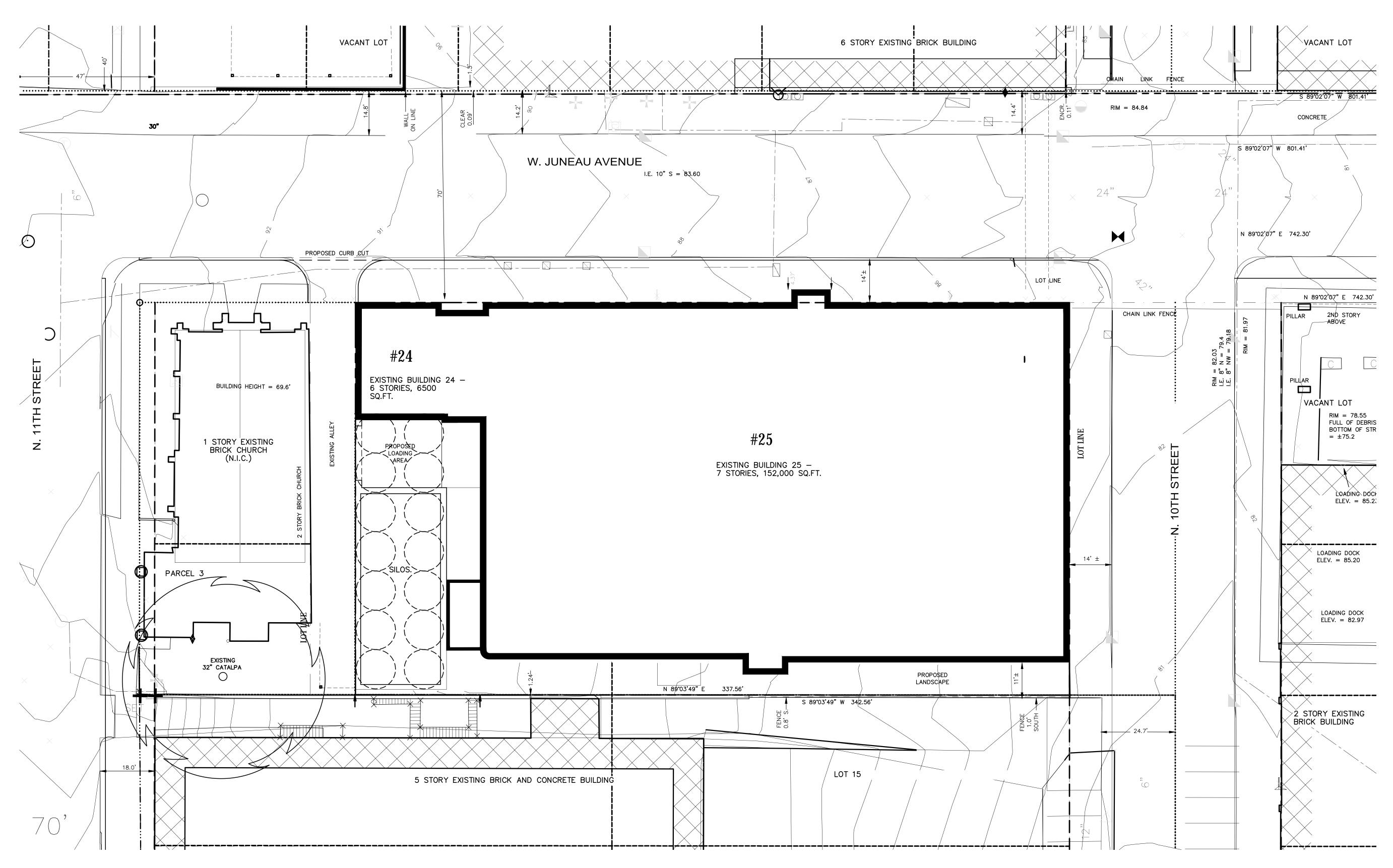
THE UNDERGROUND UTILITY INFORMATION AS SHOWN HEREON IS BASED. IN PART. UPON INFORMATION FURNISHED BY UTILITY COMPANIES AND THE LOCAL MUNICIPALITY. WHILE THIS INFOR-MATION IS BELIEVED TO BE RELIABLE, ITS ACCURACY AND COMPLETENESS CANNOT BE GUARANTEED NOR CERTIFIED TO.

76 5179 5199186 5198198

WEST HIGHLAND AVENUE

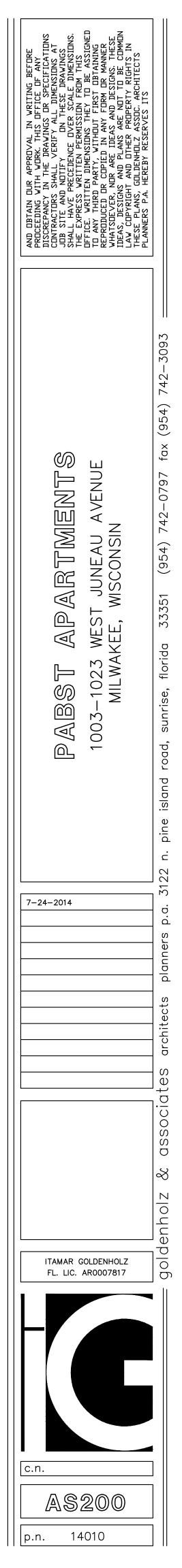
_____PUBLIC_STREET_____

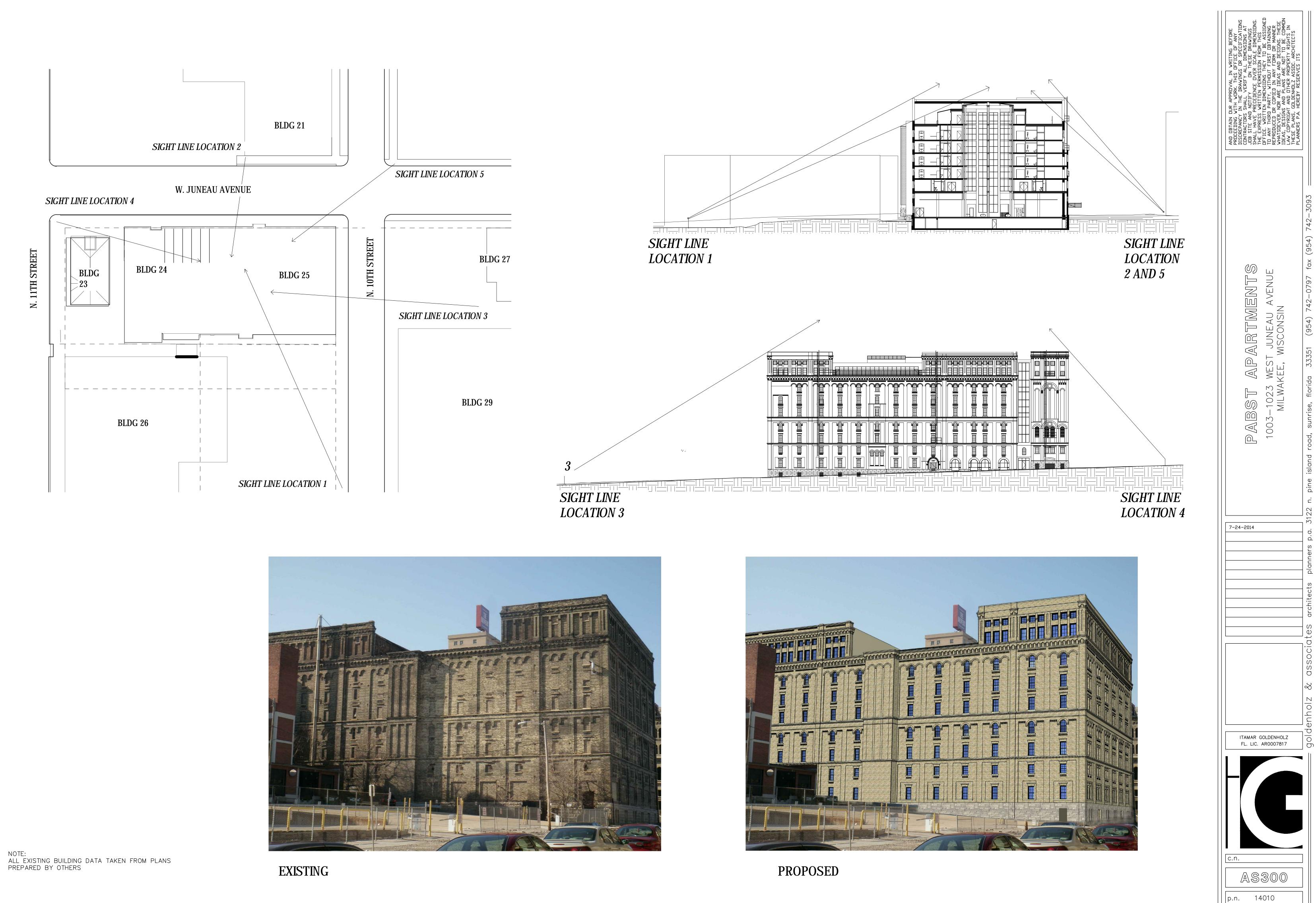





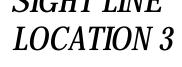





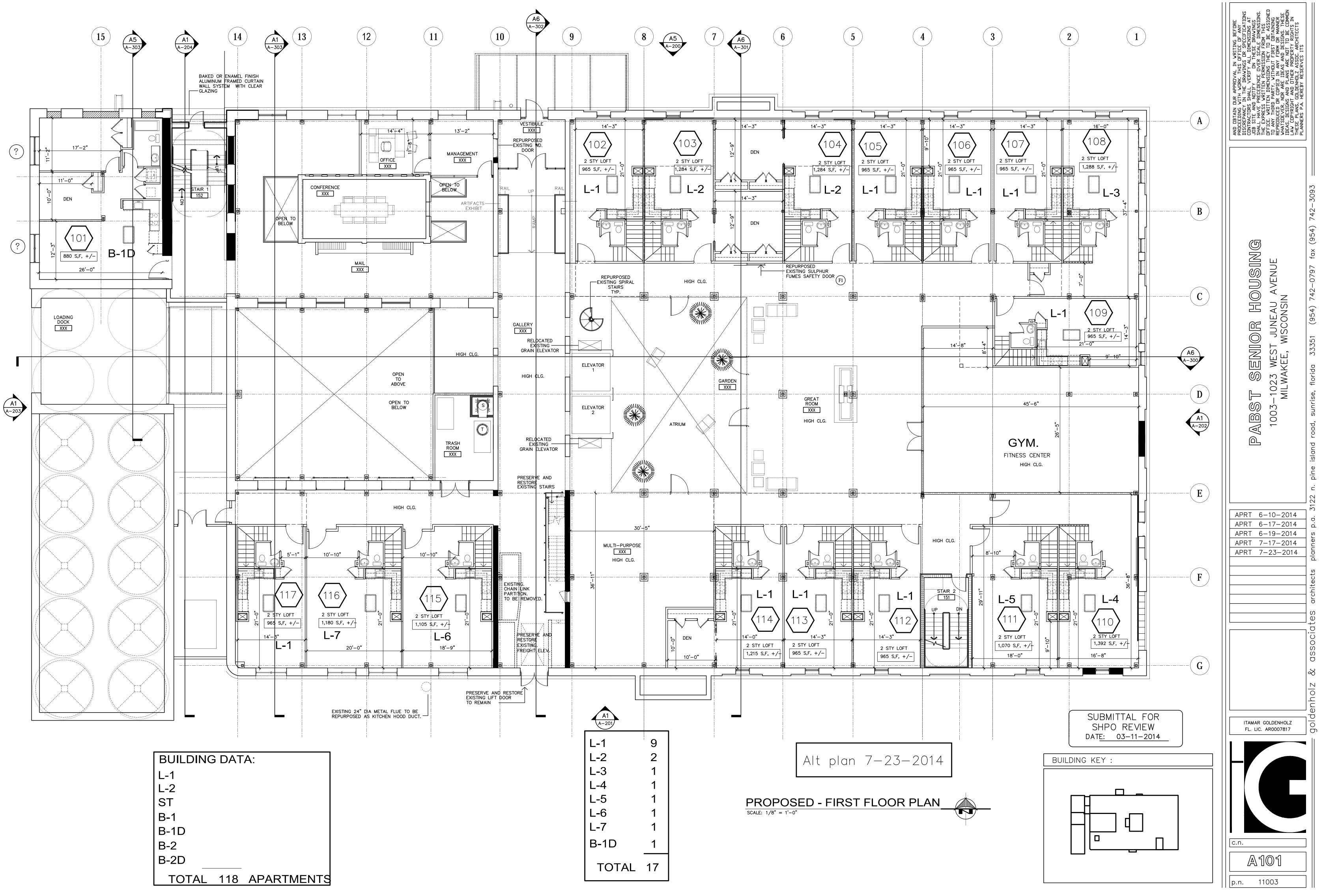






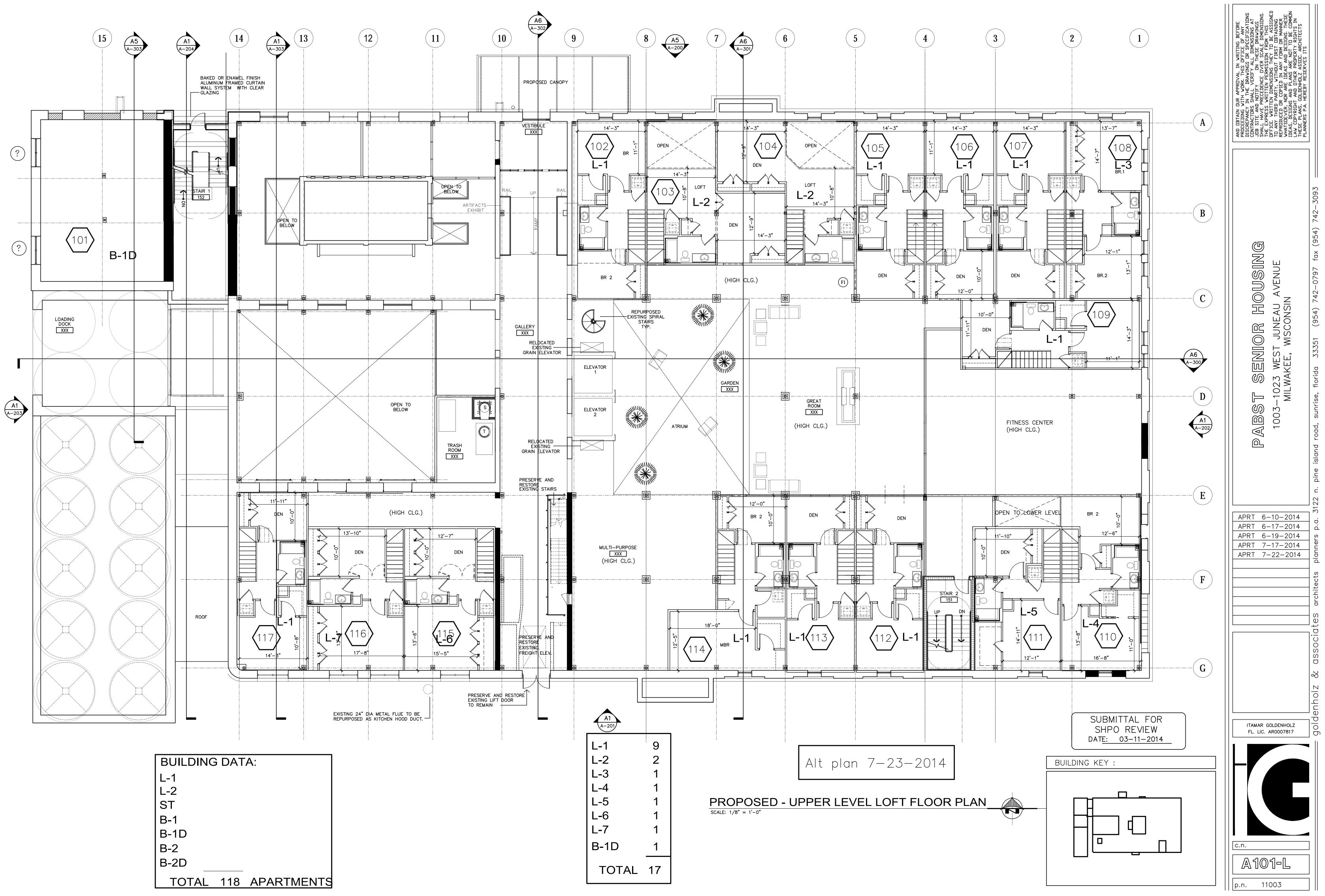




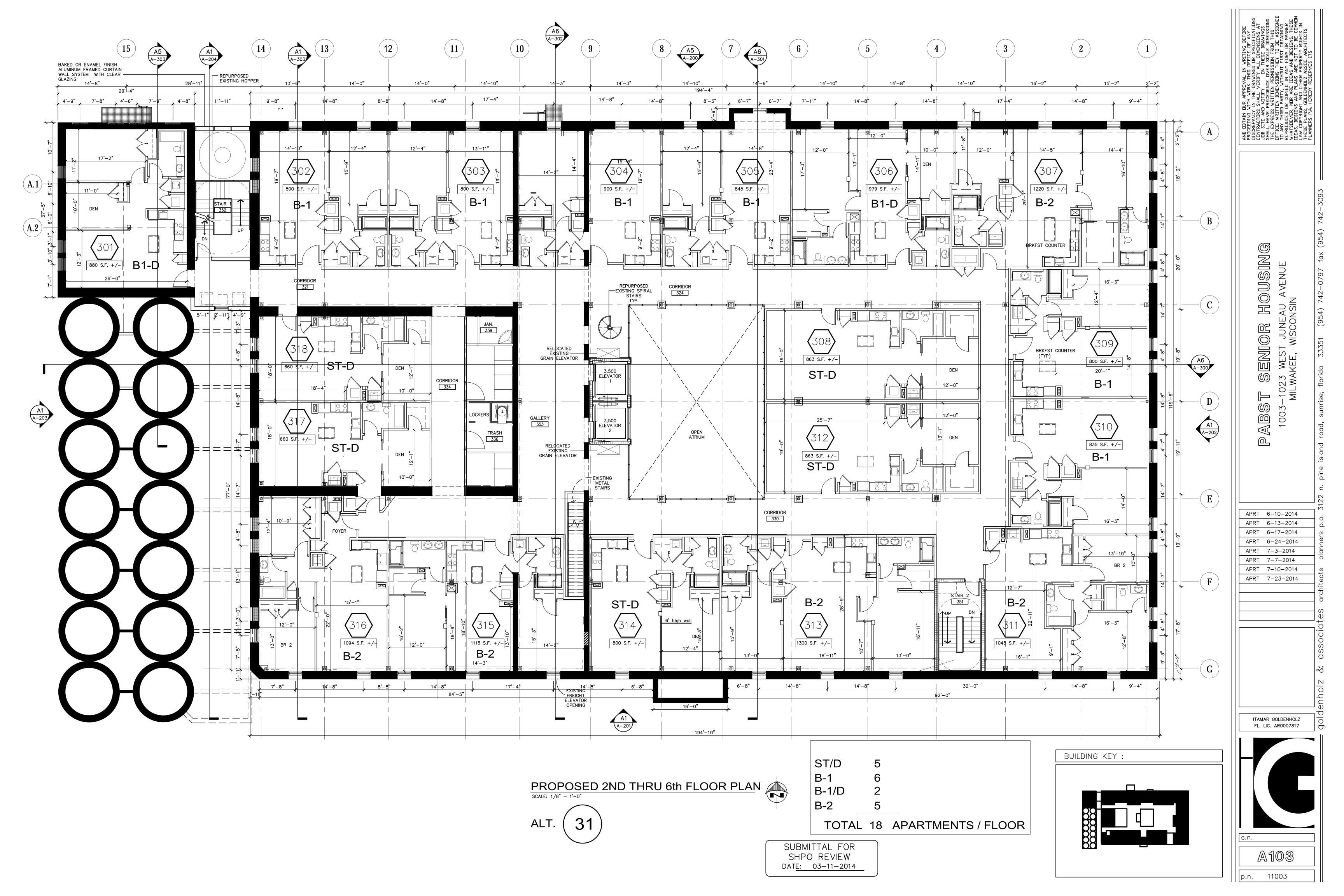


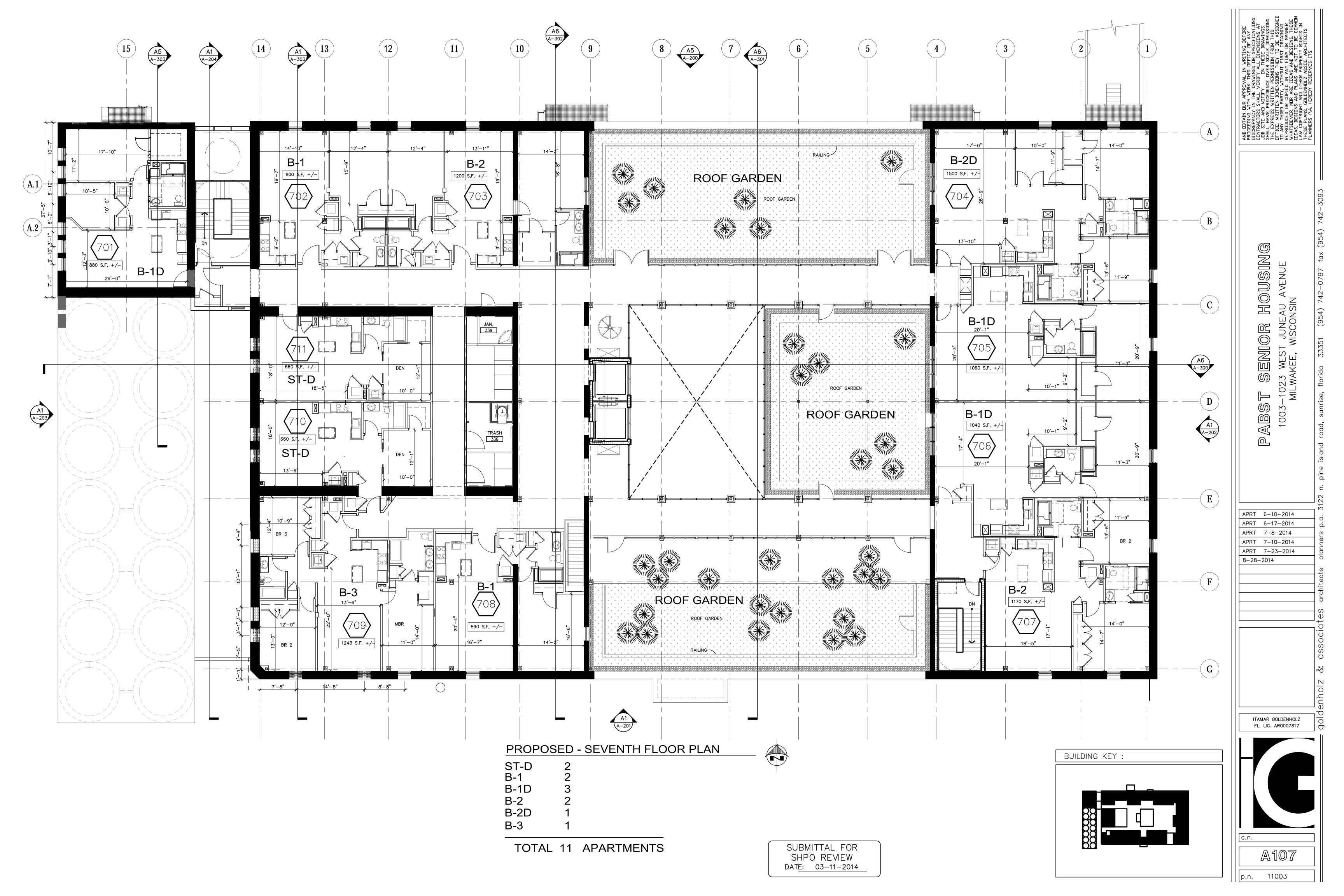


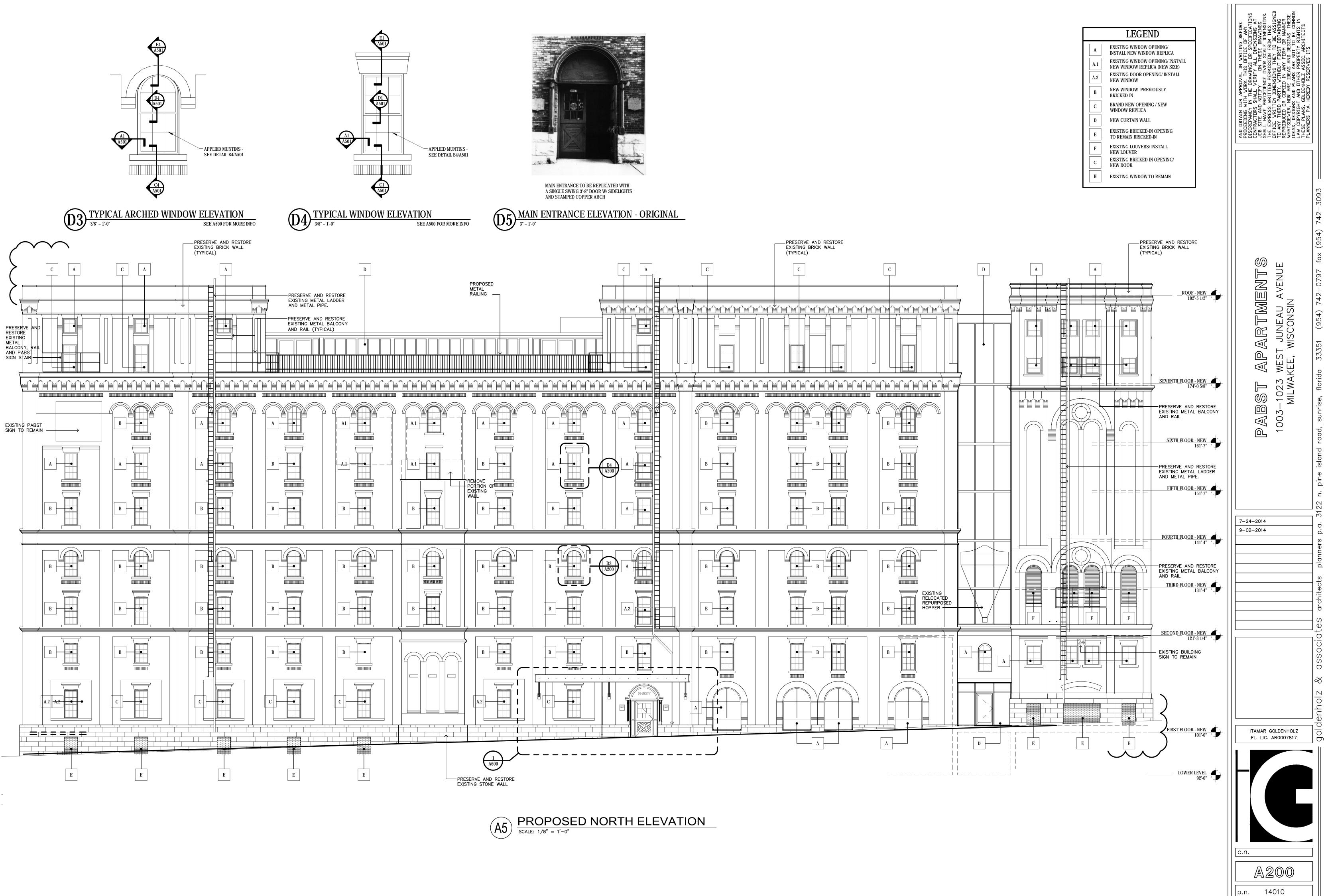





BUILDING	G DAT	A:
L-1		
L-2		
ST		
B-1		
B-1D		
B-2		
B-2D		
TOTAL	118	APARTMENTS




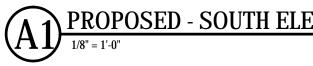




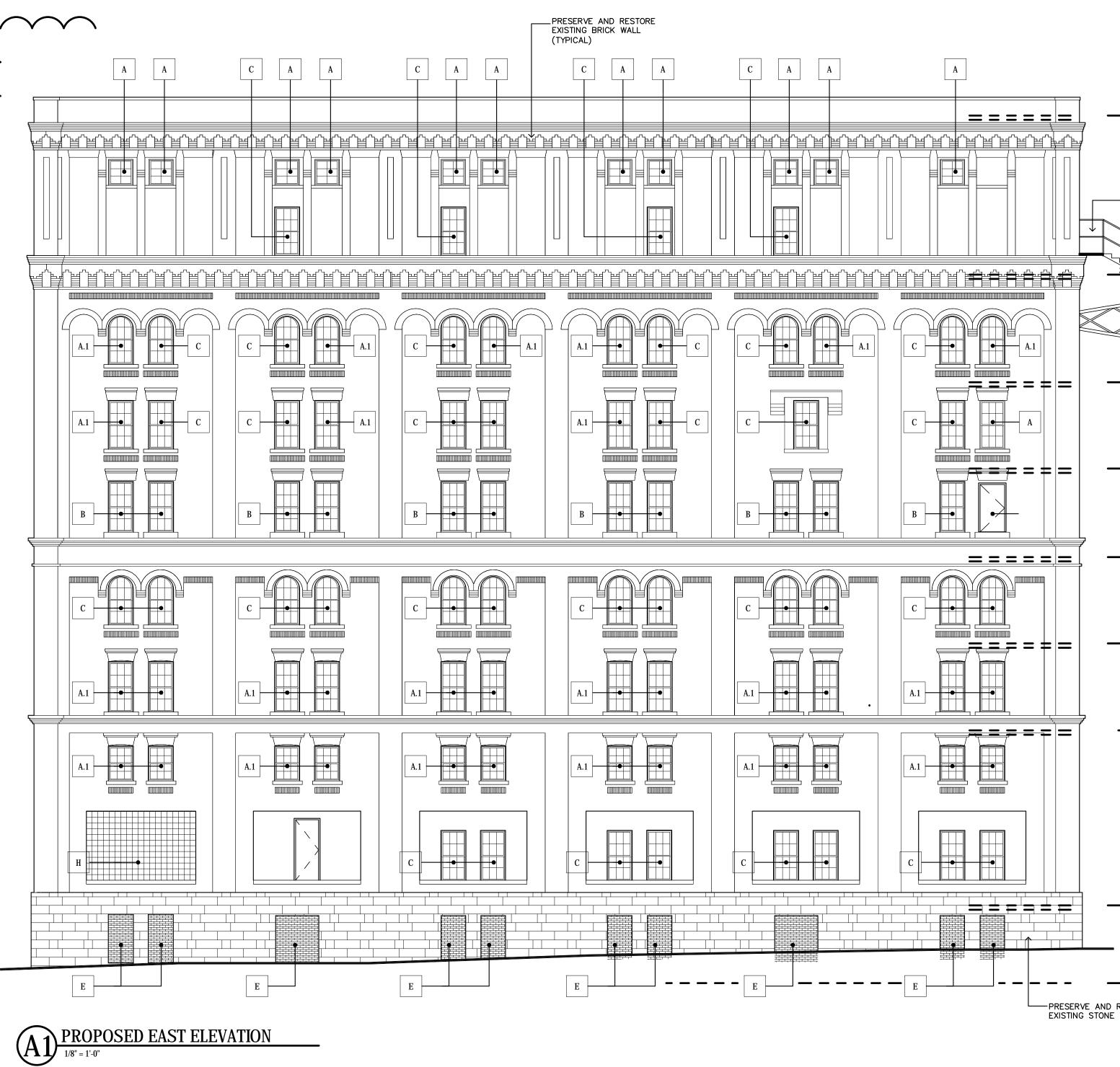


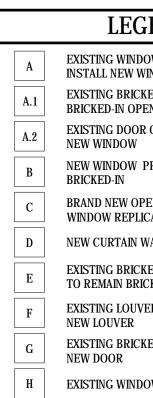






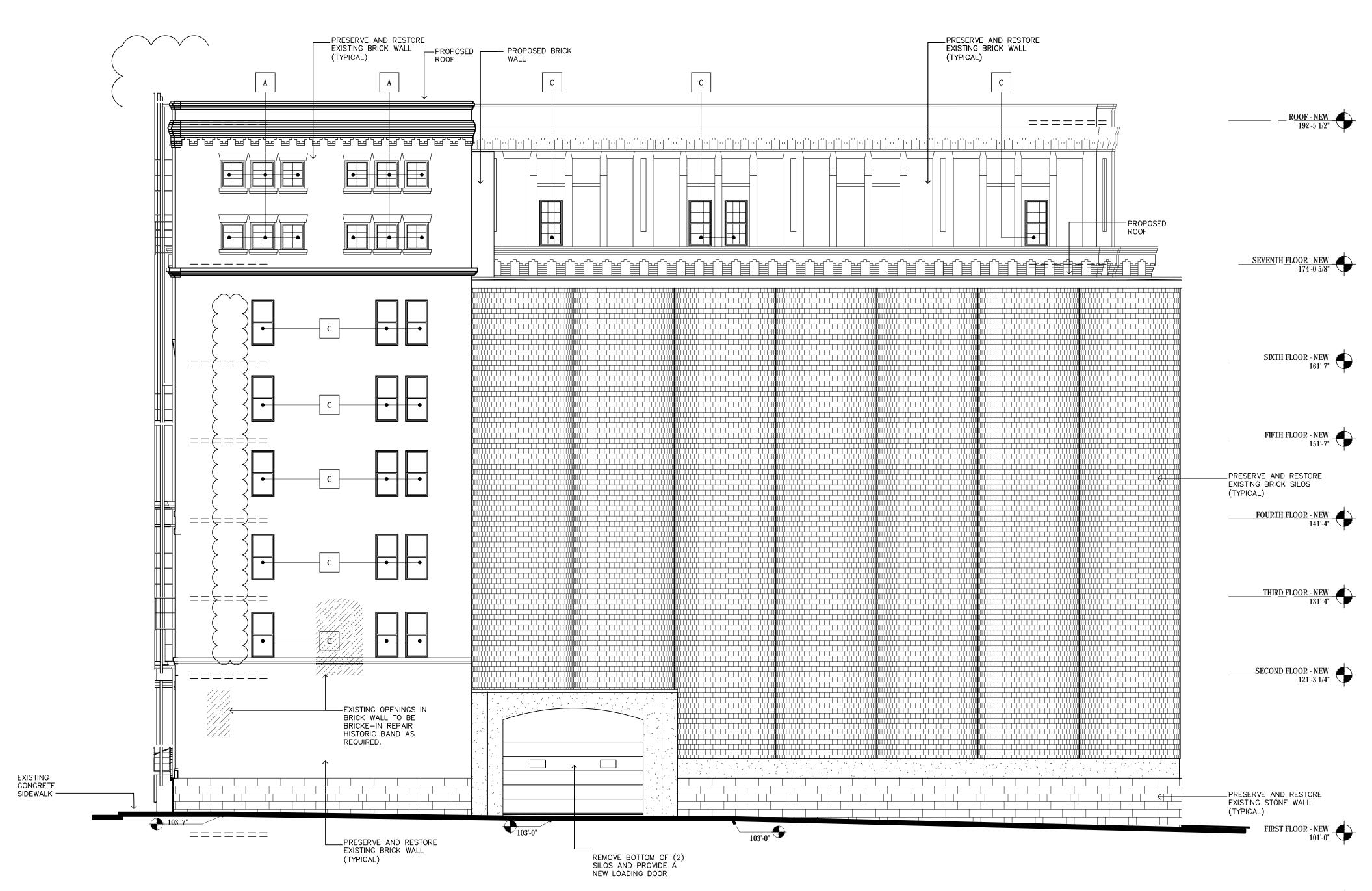
LEGEND			
Α	EXISTING WINDOW OPENING/ INSTALL NEW WINDOW REPLICA		
A.1	EXISTING BRICKED-IN OR PARTIALLY BRICKED-IN OPENING/ INSTALL NEW WINDOW		
A.2	EXISTING DOOR OPENING/ INSTALL NEW WINDOW		
В	NEW WINDOW PREVIOUSLY BRICKED-IN		
С	BRAND NEW OPENING / NEW WINDOW REPLICA		
D	NEW CURTAIN WALL		
Е	EXISTING BRICKED-IN OPENING TO REMAIN BRICKED-IN		
F	EXISTING LOUVERS/ INSTALL NEW LOUVER		
G	EXISTING BRICKED-IN OPENING/ NEW DOOR		
Н	EXISTING WINDOW TO REMAIN		





PRESERVE AND RESTORE EXISTING METAL BALCONY, RAIL AND PABET SIGN STAR	AND DBTAIN DUR APPROVAL IN WRITING BEFDRE PROCEEDING WITH WORK. THIS DFFICE DF ANY DISCREPANCY IN THE DRAWINGS OR SPECIFICATIONS CONTRACTORS SHALL VERIFY ALL DIMENSIONS AT JOB SITE AND NOTIFY ON THESE DRAWINGS SHALL HAVE PRECEDINE ON THESE DRAWINGS SHALL HAVE PRECEDINE OF ROMISSION FROM THIS DFFICE. WRITTEN PERMISSION FROM THIS DFFICE. WRITTEN DIMENSIONS THEY TO BE ASSIGNED TO ANY THIRD PARIY, WITHOUT FIRST DBTAINING REPRODUCED OR COPIED IN ANY FORM OR MANNER WHATSDEVER, NOR ARE IDEAS AND DESIGNS. THESE IDEAS, DESIGNS AND PLANS ARE NOT TO BE COMMON LAW COPYRIGHT AND OTHER PROPERTY RIGHTS IN THESE PLANS, GOLDENHOLZ ASSOC. ARCHITECTS PLANNERS P.A. HEREBY RESERVES ITS
AND PABST SIGN STAIR SEVENTH FLOOR - NEW SIXTH FLOOR - NEW 161'-7"	了 fax (954) 742-3093
$FIFTH FLOOR - NEW$ $FOURTH FLOOR - NEW$ 141^{-4} $THIRD FLOOR - NEW$ 131^{-4}	了 為 常 不 了 M E M T M E M T S 23 WEST JUNEAU AVENUE - WAKEE, WISCONSIN florida 33351 (954) 742-0797 fa
<u>SECOND FLOOR - NEW</u> 121'-3 1/4"	PABST A PABST A 1003-1023 WE MILWAKEE MILWAKEE 122 n. pine island road, sunrise, florida 3
FIRST FLOOR - NEW 101'-0" LOWER LEVEL 92'-0" D RESTORE NE WALL	Cidtes architects planners p.a.
EGEND NDOW OPENING/ N WINDOW REPLICA RICKED-IN OR PARTIALLY OPENING/ INSTALL NEW WINDOW DOR OPENING/ INSTALL W W PREVIOUSLY	ITAMAR GOLDENHOLZ FL. LIC. AR0007817
OPENING / NEW PLICA IN WALL RCKED-IN OPENING BRICKED-IN JUVERS/ INSTALL R RCKED-IN OPENING/ INDOW TO REMAIN	c.n. A202 p.n. 14010

A1 PROPOSED WEST ELEVATION 1/8" = 1'-0"

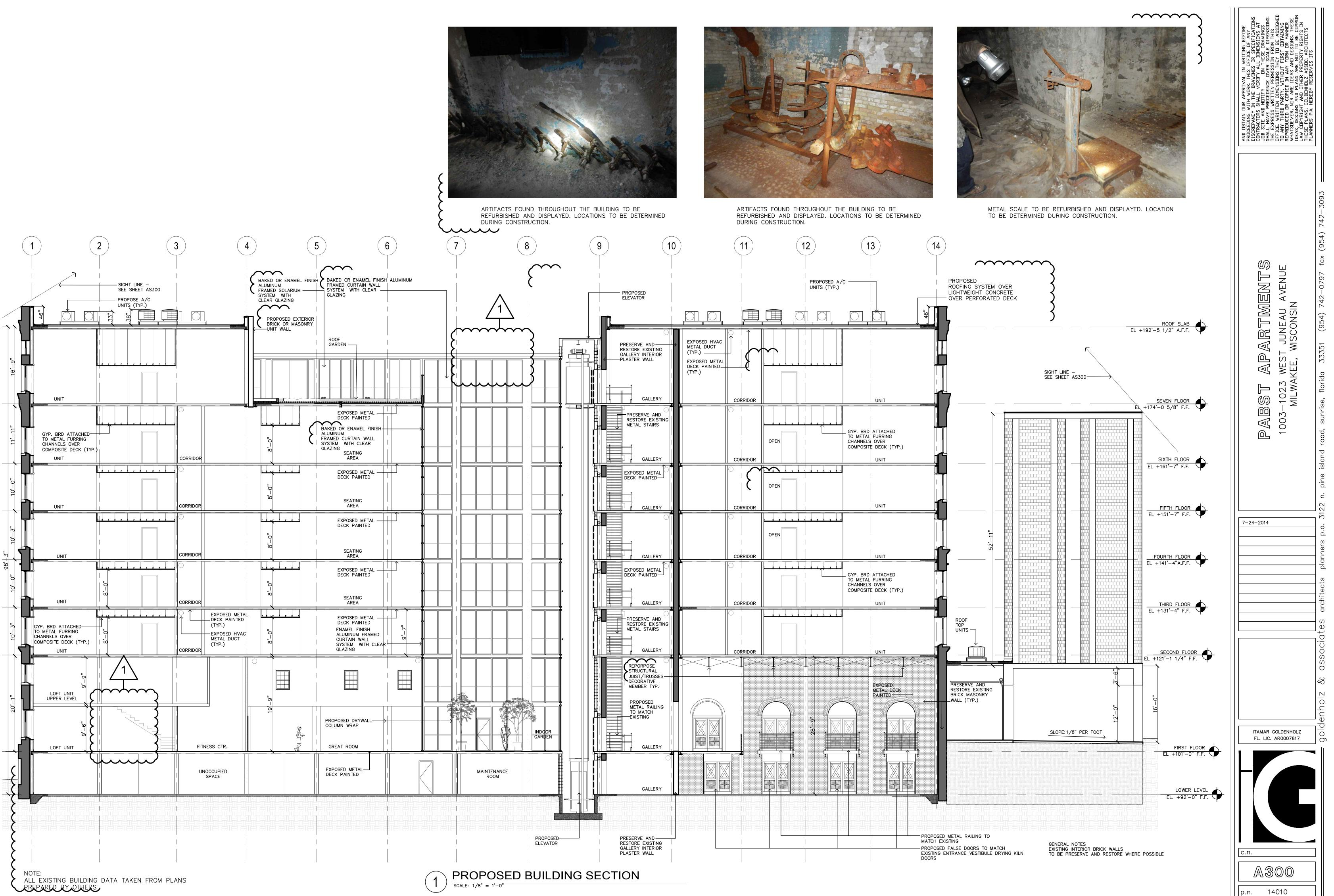


LOWER LEVEL 92'-0"

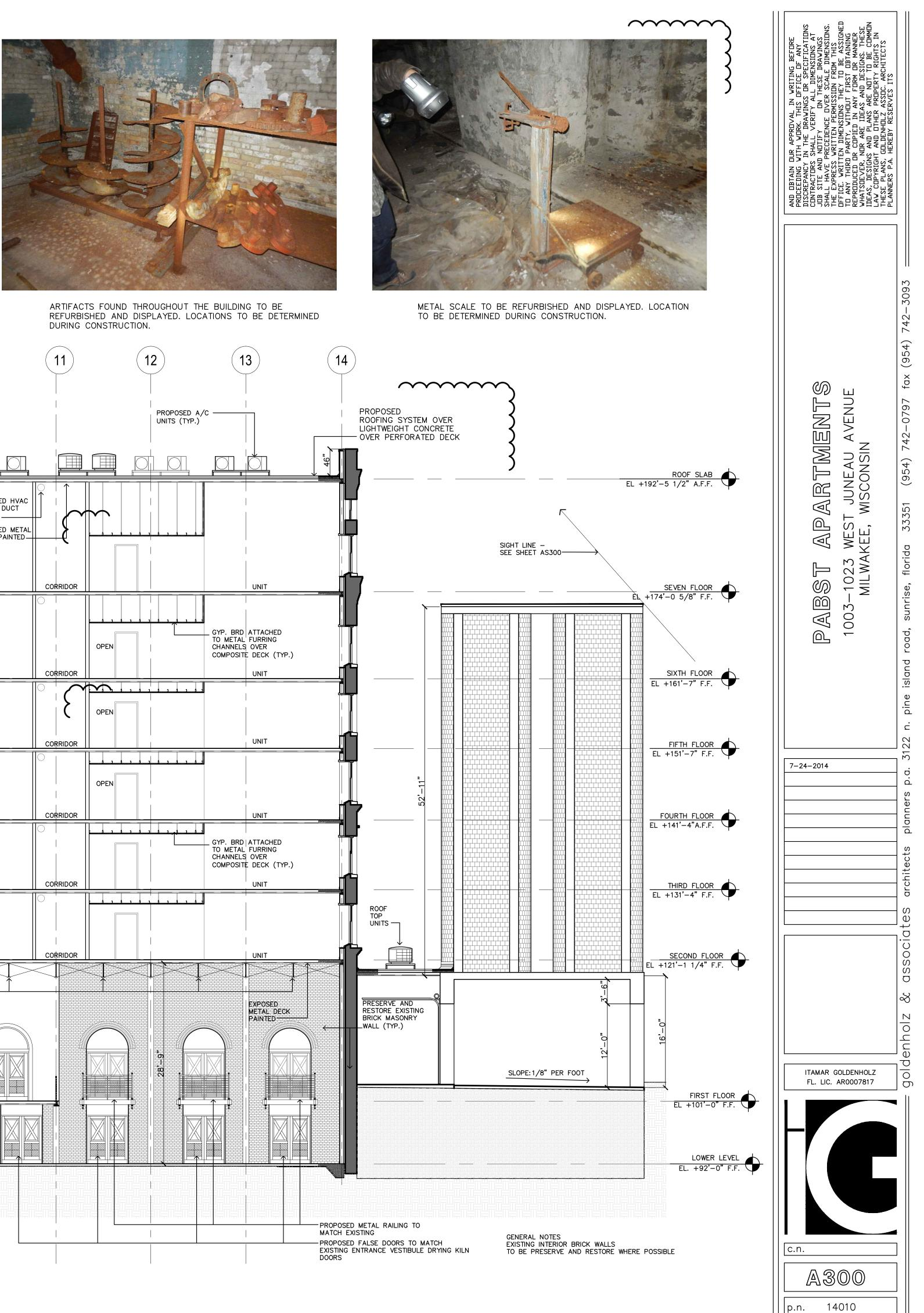
 \bigvee

Image: Second subscription Image: Second subscription Image: Second subscription Image: Second su	AND DBTAIN DUR APPROVAL IN WRITING BEFORE PRDCEEDING WITH WORK, THIS DFFICE DF ANY DISCREPANCY IN THE DRAWINGS DR SPECIFICATIONS	CONTRACTORS SHALL VERIFY ALL DIMENSIONS AT JOB SITE AND NDTIFY ON THESE DRAWINGS SHALL HAVE PRECEDENCE OVER SCALE DIMENSIONS. THF FXPRFSS WRITTEN PERMISSION FROM THIS	DEFICE. WEITTEN DIMENSIONS THEY TO BE ASSIGNED TO ANY THIRD PARTY, WITHOUT FIRST OBTAINING REPRINICED OF CIPPED IN ANY ENEM OF MANNEP	WHATSDEVER, NDR ARE IDEAS AND DESIGNS. THESE IDEAS, DESIGNS AND PLANS ARE NDT TO BE COMMON	LAW CDPYRIGHT AND DTHER PRDPERTY RIGHTS IN THESE PLANS, GDLDENHDLZ ASSDC. ARCHITECTS PLANNERS P.A. HEREBY RESERVES ITS	
ла. 7-24-2014 8-28-2014 С.п. ДД203 11000 100000 10000 10000 100000 10000 10000 10000 10000 10000 1		PABST APARTMENTS	1003-1023 WEST JUNEAU AVENUE	MILWAKEE, WISCONSIN		e island road, sunrise, florida 33351 (954) 742-0797 fax (954) 742-3093
ITAMAR GOLDENHOLZ FL. LIC. AR0007817 C.n. A 203						planners p.a. 3122 n. pir
ITAMAR GOLDENHOLZ FL. LIC. AR0007817						nholz & associates
A203						
· · · · · · · · · · · · · · · · · · ·				3		■]]]

	LEGEND
A	EXISTING WINDOW OPENING/ INSTALL NEW WINDOW REPLICA
A.1	EXISTING BRICKED-IN OR PARTIALLY BRICKED-IN OPENING/ INSTALL NEW WINDOW
A.2	EXISTING DOOR OPENING/ INSTALL NEW WINDOW
В	NEW WINDOW PREVIOUSLY BRICKED-IN
С	BRAND NEW OPENING / NEW WINDOW
D	NEW CURTAIN WALL
E	EXISTING BRICKED-IN OPENING TO REMAIN BRICKED-IN
F	EXISTING LOUVERS/ INSTALL NEW LOUVER
G	EXISTING BRICKED-IN OPENING/ NEW DOOR
Н	EXISTING WINDOW TO REMAIN










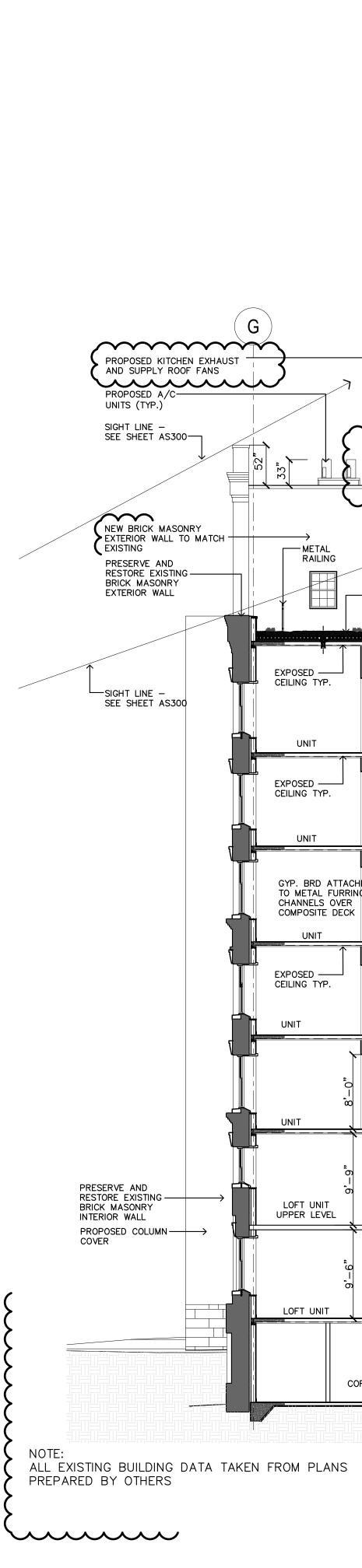
K1 METAL SPIRAL STAIRS TO BE REPURPOSE AT THE ATRIUM ON THE NORTH SIDE OF THE PROPOSED NORTH PASSENGER ELEVATOR.



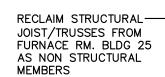
K3 GRAIN ELEVATOR SHAFT. TWO EXISTING NEXT TO THE EXISTING GALLERY WALL. REPURPOSE NEXT TO NEW PASSENGER ELEVATORS AT THE PROPOSED ATRIUM. INTERIOR HARDWARE TO BE DISPLAYED THRU THE EXISTING HATCH DOORS



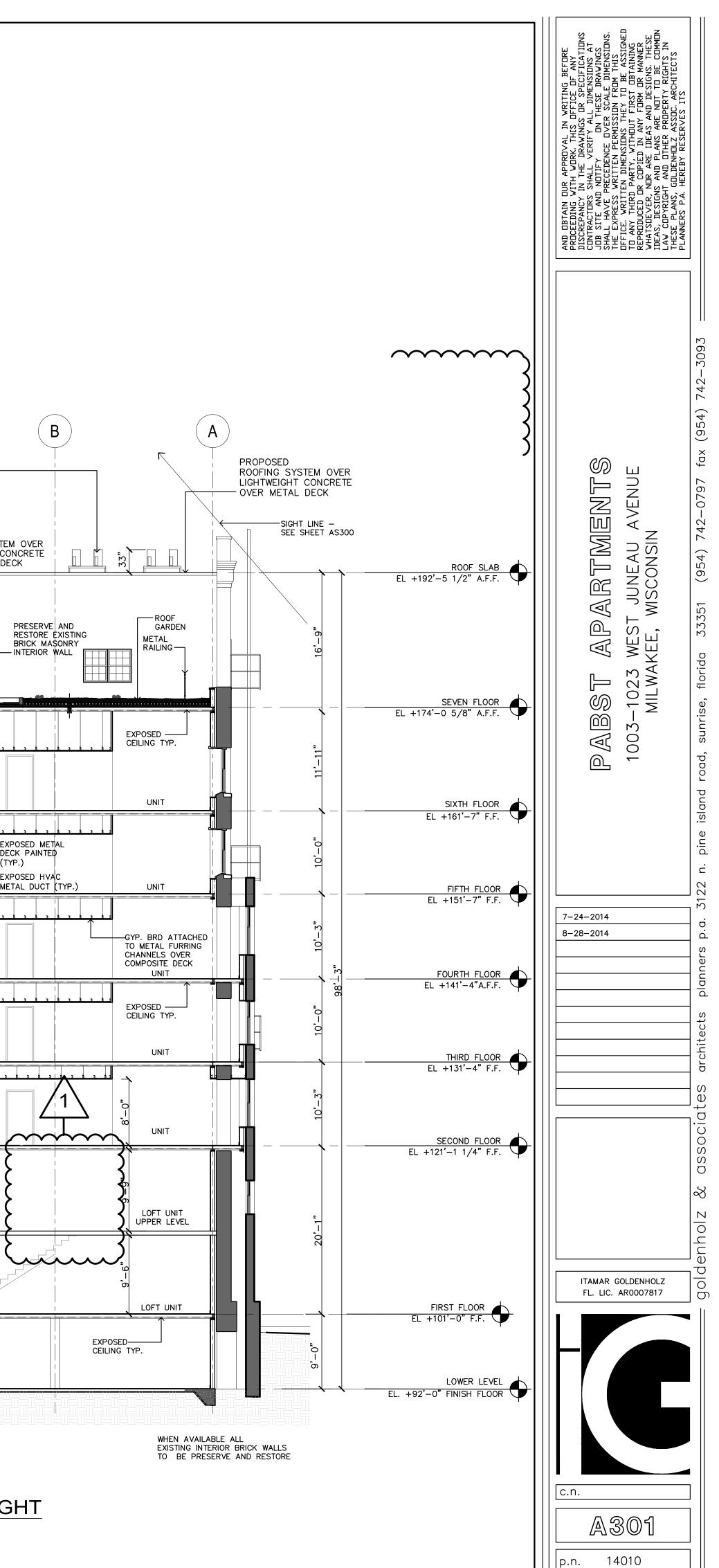
K4 INTERIOR DETAIL OF THE GRAIN ELEVATOR SHOWING THE CONTAINERS AND CONVEYOR SYSTEM TO BE DISPLAYED THRU THE EXISTING HATCH DOORS.

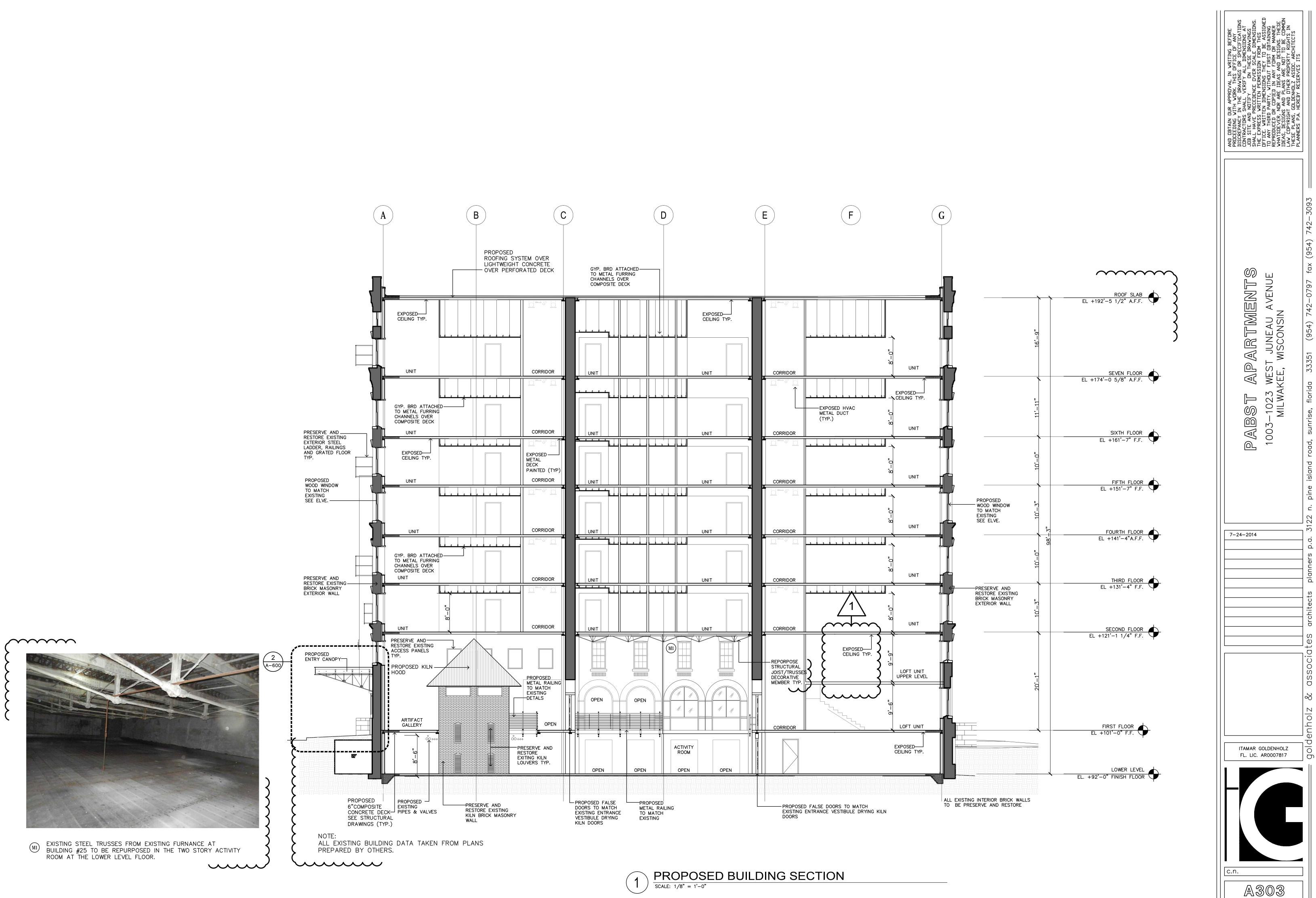


PROPOSED BUILDING SECTION THRU SKYLIGHT 1 SCALE: 1/8" = 1'-0"



AASONRY AASONRY NUL TO MATCH NETAL NETAL RESTORE EXISTING RESTORE EXISTING	G SITCHEN EXHAUST C ROOF FANS	F BAKED OR ENAMEL FINISH E ALUMINUM FRAMED SOLARIUM SYSTEM WITH CLEAR GLAZING	BAKED OR ENAMEL FINISH ALUMINUM FRAMED CURTAIN WALL SYSTEM WITH CLEAR GLAZING	C PROPOSED A/C UNITS (TYP.)
				PROPOSED ROOFING SYSTEM LIGHTWEIGHT CON OVER METAL DEC
	ALL TO MATCH	EN INTERIOR WALL		
CUMPT CONSIDER	AS300			
COMPOSED EXEMPLA UNIT DEVOSED WETAL DECK FAMINE CELING TP. EXPOSED WETAL DECK FAMINE CELING TP. EXPOSED WETAL CELING TP. EXPOSED WETAL CELING TP. EXPOSED WETAL CECHNOLOGY UNIT EXPOSED WETAL CORRIDOR CELING TP. CECHNOLOGY CELING TP. CECHNOLOGY CECHNO	EXPOSED CEILING TYP.			
CELLING TYP. DECK FAINTED EXPOSED HAVG (TYP.) EXPOSED HAVG (TYP.) (TYP.) EXPOSED HAVG (TYP.) (T	TO METAL FURRING CHANNELS OVER COMPOSITE DECK			
LOFT UNIT		DECK PAINTED		
N CORRIDOR LOFT UNIT UPPER LEVEL LOFT UNIT CORRIDOR LOFT UNIT CORRIDOR LOFT UNIT CORRIDOR CORRID				
EXISTING BRICK WALL TO REMAIN CORRIDOR	N N N N N N N N N N			EXISTING SPIRAL STAIRS TYP. (K1)
		EXISTING BRICK WALL TO REMAIN	EXISTING GRAIN ELEVATOR REPURPOSED COLUMN	REPURPOSED COLUMN TYP. RELOCATED EXISTING







p.n. 14010

