HISTORIC PRESERVATION COMMISSION STAFF REPORT

HPC Meeting Date: 07-06-2020 Ald. District 1, 2, and 7 Staff Reviewer: Carlen Hatala

| PROPERTY | Lincoln Creek Parkway Located between West Lincoln Creek Drive at West Hampton Avenue and Meaux Park Milwaukee, WI 53209, 53216, 53218 | | | | |
|-----------------|--|--|--|--|--|
| OWNER/APPLICANT | Milwaukee County Parks Department City of Milwaukee Canal City of Milwaukee Milwaukee County/Register of Deeds Milwaukee Metropolitan Sewerage District Soo Line Railroad Company, c/o Real Estate WisDOT c/o Railroads and HARBO | | | | |
| CONSULTANT | Angela Hronek and Emily Pettis Cultural Resource Specialists Mead & Hunt, Inc. 2440 Deming Way Middleton, WI 53562 | | | | |
| PROPOSAL | Certified Local Government Review of the National Register Nomination for the Lincoln Creek Parkway | | | | |
| STAFF COMMENTS | The Milwaukee County Park System Multiple Property Documentation was prepared in 2008 and identified nine parkways as significant within the contexts of Community Planning and Development in Milwaukee County, Federal Work Relief Programs in Milwaukee County, and Landscape Architecture in the Milwaukee County Parkway System. Separate nominations have been and will be prepared for each of the parkways. Previously listed parkways in the city of Milwaukee include the Milwaukee River Parkway and the Kinnickinnic River Parkway. | | | | |
| | Lincoln Creek Parkway is significant under Community Planning and Development and the period of significance begins in 1935 with the implementation of the Parkway Plan and lasts through 1971 to include improvements made in the late 1960s and early 1970s that include the addition of 16 acres and the 1971 construction of a comfort station in Meaux Park. | | | | |
| | Lincoln Creek Parkway is not significant under Landscape Architecture due to changes to original plans, alterations made between 1935 and 1971 and replacement of several bridges. It does not fully convey its original design intention but is still largely intact and retains enough integrity to convey its significance to community planning. | | | | |
| | Lincoln Creek was originally known as Mud Creek and old photos show that people used the creek to dump their refuse. Charles B. Whitnall first included "Mud Creek Parkway" in 1924 in his original plan for the Parkway System and the plans were included in the first annual report of the of Milwaukee County Regional Planning Department of 1924. The area was known for flooding and flooding continued to be a problem throughout the later decades. Despite that fact, once the parkway plan was revealed, land along it from Lincoln Park to | | | | |

Fond du Lac / West Hampton Avenue was promoted by realtors who played up its natural beauty.

By the early 1930s no work had begun on the parkway, the Great Depression hampered finances and Milwaukee City Engineer Joseph P. Schwada came up with a revised plan approved by the Public Land Commission in 1931. Debate over the changes followed until a severe spring flood in 1935 led to consensus to remove a 1.5 mile bend in the creek.

In November 1935 the WPA and City of Milwaukee approved a project to improve the parkway using New Deal funding and federal work-relief labor. Much effort was made in the area between North 47th Street and N. Teutonia Avenue from 1936 to 1942 to make the creek wider, straighter, and deeper with masonry walls and storm sewers. The original course of the waterway was filled in and graded.

Despite the fact that a number of the parks and parkways were transferred from the city to Milwaukee County, Lincoln Creek Parkway remained under city jurisdiction until 1945. The complexity of land ownership and acquisition is addressed more fully in the National Register nomination.

Scenic parkway and recreational facilities were the focus of efforts after World War II. The western portion of today's Meaux Park, north of West Villard Avenue between North 23rd Street and North Green Bay Avenue was undertaken in 1958. The parkway drives were essentially completed by 1972. Flooding has continued to be a problem and beginning in 1998 efforts were made by the Milwaukee Metropolitan Sewerage District to naturalize Lincoln Creek and reduce flood risks and improve water quality and wildlife habitat.

Today, the vehicular drives are discontinuous consisting of three unconnected segments. The Parkway is narrower than planned and tree plantings and vegetation is more dispersed. It does not display the same level of skilled craftsmanship or rustic styling as originally planned. Despite the changes Lincoln Parkway contributes to the park landscape and circulation system of the overall parkway system plan. To quote form the National Register nomination, "The Parkway reflects the aims of the Milwaukee County park commissioners who advocated developing a parkway system to relieve urban congestion, provide a hygienic landscape, provide outdoor recreational spaces, increase adjacent property values, and control flood-prone watersheds...[1]t is not necessary for an eligible parkway to look exactly like its original design as long as it retains a significant amount of its characteristic features to make its historic character clearly recognizable."

STAFF RECOMMENDATION

Recommend that HPC support the nomination.

| Resource name* | Construction date** | Contributing status | | |
|-----------------------------|---------------------|---------------------------|--|--|
| Lincoln Creek Parkway | 1935 | Contributing Site | | |
| Bridge P-40-0854 | 1958 | Contributing Structure | | |
| W. Lincoln Creek Drive | 1935 | Contributing Structure | | |
| W. Parkway Drive | 1935 | Contributing Structure | | |
| Pedestrian Bridge | c.2000 | Noncontributing Structure | | |
| Bridge B-40-0923 | 2017 | Noncontributing Structure | | |
| WPA Memorial | c.1940 | Contributing Object | | |
| Pedestrian Bridge | c.2000 | Noncontributing Structure | | |
| Culvert | 1936 | Contributing Structure | | |
| Pedestrian Bridge | c.2000 | Noncontributing Structure | | |
| Bridge B-40-0415 | 2001 | Noncontributing Structure | | |
| Pedestrian Bridge B-40-0908 | 2001 | Noncontributing Structure | | |
| Bridge P-40-0850 | 1937 | Contributing Structure | | |
| Bridge B-40-0701 | 2003 | Noncontributing Structure | | |
| Culvert | c.2000 | Noncontributing Structure | | |
| Bridge B-40-0545 | 1985 | Noncontributing Structure | | |
| Bridge P-40-0801 | 1961/2010 | Noncontributing Structure | | |
| Utility Building | c.2010 | Noncontributing Building | | |
| Railroad Bridge | c.1930 | Contributing Structure | | |
| Bridge P-40-0636 | 1961 | Contributing Structure | | |
| W. Lincoln Creek Parkway | 1956 | Contributing Structure | | |
| Bridge P-40-0823 | 1936 | Contributing Structure | | |
| Culvert B-40-0703 | 2002 | Noncontributing Structure | | |
| Pedestrian Bridge | c.2000 | Noncontributing Structure | | |
| Bridge P-40-0894 | 1956 | Contributing Structure | | |
| Meaux Park | 1915 | Contributing Site | | |
| Soccer Field | c.1970 | Contributing Structure | | |
| Ball Diamonds | c.1965 | Contributing Structure | | |
| Basketball Courts | c.1980 | Noncontributing Structure | | |
| Bridge B-40-0651 | 1941 | Contributing Structure | | |
| Service Building | 1926 | Contributing Building | | |
| Comfort Station | 1971 | Contributing Building | | |

Lincoln Creek Parkway resources (west to east)

Property Owner Complete this item at the request of SHPO or FPO.)

| name/title | | | | | |
|-----------------|--|-------|----|-----------|----------------|
| organization | Milwaukee County Parks Department | | | date | 2018 |
| street & number | 9480 Watertown Plank Road | | | telephone | (414) 257-7275 |
| city or town | Wauwatosa | state | WI | zip code | 53226 |
| | 1 | | | | |
| name/title | City (A) Character Count | | | | |
| organization | City of Milwaukee Canal | | | date | 2018 |
| street & number | Box 2079 | | | telephone | |
| city or town | Milwaukee | state | WI | zip code | 53233 |
| name/title | | | | | |
| organization | City of Milwaukee | | | date | 2018 |
| street & number | 809 N. Broadway | | | telephone | |
| city or town | Milwaukee | state | WI | zip code | 53202 |
| name/title | | | | | |
| organization | Milwaukee County/Register of Deeds | | | date | 2018 |
| street & number | 901 N. 9 th Street | | | telephone | |
| city or town | Milwaukee | state | WI | zip code | 53233 |
| name/title | | | | | |
| organization | Milwaukee Metropolitan Sewerage District | | | date | 2018 |
| street & number | 260 W. Seeboth Street/P.O. Box 3049 | | | telephone | (414) 272-5100 |
| city or town | Milwaukee | state | WI | zip code | 53204 |
| name/title | | | | | |
| organization | Soo Line Railroad Company, c/o Real Estate | | | date | 2018 |
| street & number | 501 Marquette Avenue Suite 1525 | | | telephone | • |
| city or town | Minneapolis | state | MN | zip code | 55402 |
| name/title | , | | | | |
| organization | WisDOT c/o Railroads and HARBO | | | date | 2018 |
| street & number | 4802 Sheboygan Avenue | | | telephone | |
| city or town | Madison | state | WI | zip code | 53707 |
| v | | | - | | |

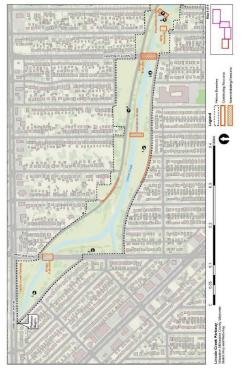






Figure 2. Lincoln Creek Parkway Boundary Map and Photo Key, map 2 of 4.



Figure 3. Lincoln Creek Parkway Boundary Map and Photo Key, map 3 of 4.

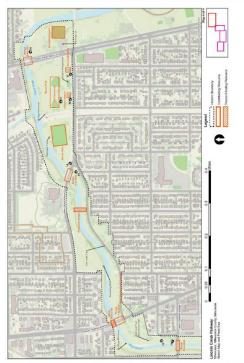


Figure 4. Lincoln Creek Parkway Boundary Map and Photo Key, map 4 of 4.

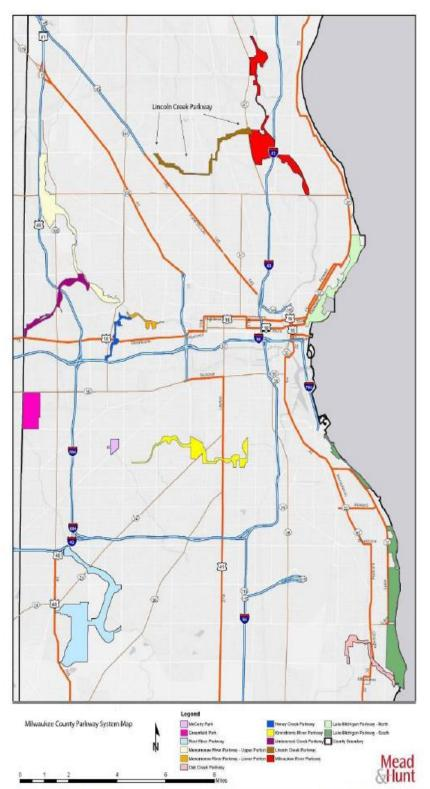


Figure 5. Milwaukee County Parkway System Map. The Lincoln Creek Parkway is labeled near the top.