



# TRAIL TYPES

**Winter Trails Water Trails Hiking Trails (Forked Leaf Aster) Mountain Biking Optimized Trails** (Hikers allowed)



# OAK LEAF TRAIL 🦸 🔑 OAK LEAF TRAIL





WAR MEMORIAL CE MILWAUKEE ART MI

4 DISCOVERY WORLD

TO RIVERSIDE PARK

C) TO HUMBOLDT PAR

LEGEND

YOU ARE HER

TRAIL JUNCT

MILWAUKEE RIVE

KINNICKINNIC

LAKE PARK LO

OakLeafTrail.c

HANK AARON STAT



# TRAIL LINES MILWAUKEE RIVER LINE LAKE PARK LOOP KINNICKINNIC LINE SOUTH SHORE LINE DREXEL CONNECTOR WHITNALL PARK LOOP MENOMONEE LINE BRADLEY CONNECTOR OTHER TRAILS TRAIL INDICATORS YOU ARE HERE MILWAUKEE COUNTY OAK LEAF







# Signage

- 1. More than 700 arrow signs currently
- 2. "Lines" and 29 Map Kiosks
- 3. Coordinated Signage Plan with City of Milwaukee
  - Under development, complete spring 2020

Coordinated wayfinding between trails and streets







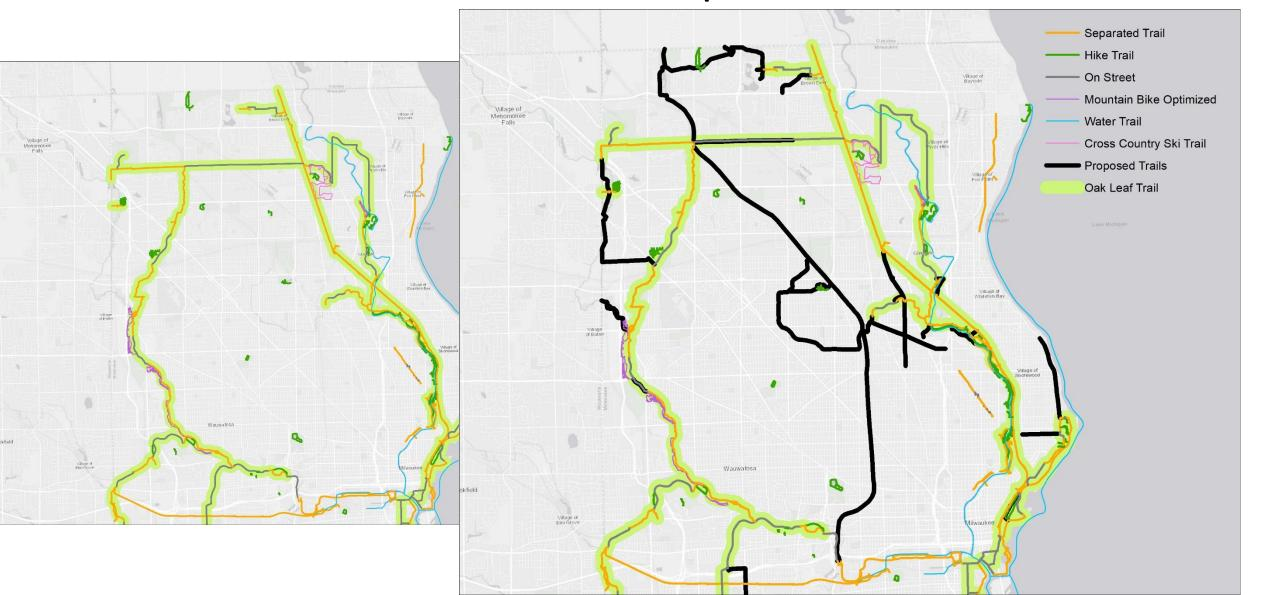


### **Current Conditions**




#### **Current Trails on Northside**


### **Proposed Trails on Northside DRAFT**

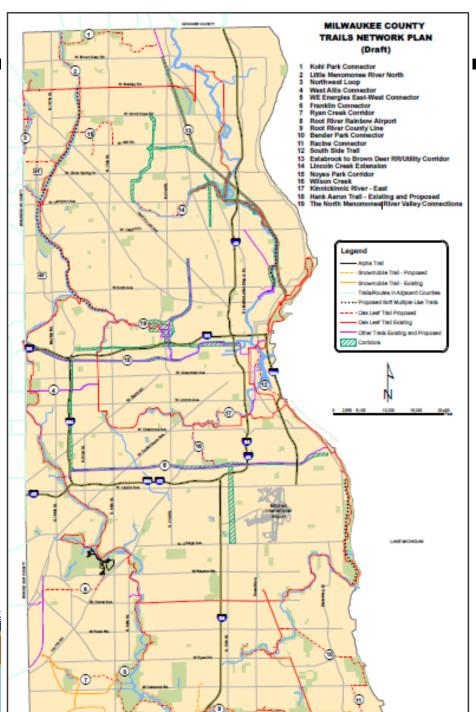




### **Trails Network Plan**









### **Future**

- Expand network
- Work in partnership to address equity issues and balance access across neighborhoods
- Reduce on-street miles
- Enhance signage to support new
- Protect natural areas, while providing public access





# **Partnerships**























**ParkPeople** 

Friends of Milwaukee County Parks













#### Resources

- Share complaints/concerns/ideas with me: Jessica.Wineberg@milwaukeecountywi.gov 257-4515
- Call Parks Hotline for urgent matters: 257-PARK
- Volunteer! Trail clean ups, community rides, etc.
- Follow <u>Safe and Healthy Streets MKE</u> on facebook for news and updates
- Attend or join the <u>Milwaukee County Trail Council</u> (meets every other month)
- Review and share <u>Reconnecting Milwaukee: A BikeAble™ Study</u> of Opportunity, Equity and Connectivity