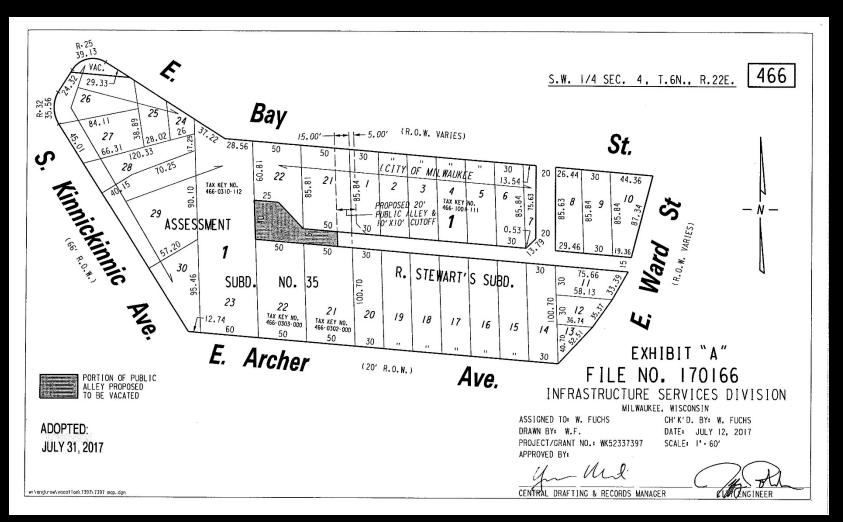
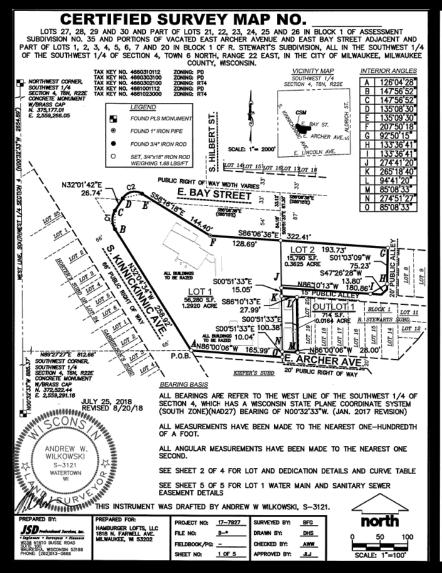


Previous Vacation: File No. 170166. Substitute resolution to vacate the western portion of the east-west alley in the block bound by E. Archer Ave., E. Bay St., S. Kinnickinnic Ave., and E. Ward Street and to dedicate land for public alley purposes, in the 14th Aldermanic District.

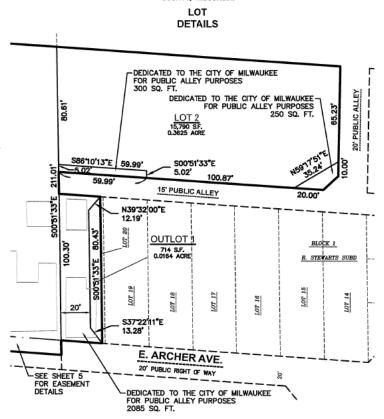


REFERENCE: File No. 180511 - Certified Survey Map including a right-of-way dedication.



CERTIFIED SURVEY MAP NO.

LOTS 27, 28, 29 AND 30 AND PART OF LOTS 21, 22, 23, 24, 25 AND 26 IN BLOCK 1 OF ASSESSMENT SUBDIVISION NO. 35 AND PORTIONS OF VACATED EAST ARCHER AVENUE AND EAST BAY STREET ADJACENT AND PART OF LOTS 1, 2, 3, 4, 5, 6, 7 AND 20 IN BLOCK 1 OF R. STEWART'S SUBDIVISION, ALL IN THE SOUTHWEST 1/4 OF THE SOUTHWEST 1/4 OF SECTION 4, TOWN 6 NORTH, RANGE 22 EAST, IN THE CITY OF MILWAUKEE, MILWAUKEE COUNTY, WISCONSIN.



CURVE TABLE							
CURVE	RADIUS	DELTA	CHORD BEARING	CHORD	ARC LENGTH	TANGENT IN	TANGENT OUT
C1	32.00'	64*06'16*	N00'01'26"W	33.96'	35.80'	N32'04'34*W	N32'01'42"E
C2	25.00'	90*22'20*	N76'53'12"E	35.47'	39.43'	N31*42'02"E	S57*55'38"E

20. File No. 180063

File No. 180063. Resolution to vacate a portion of East Archer Avenue from South Kinnickinnic Avenue east to a point, in the 14th Aldermanic District.



21. File No. 180442

File No. 180442. Resolution to vacate a portion of the east-west alley in the block bounded by East Archer Avenue, East Bay Street, South Kinnickinnic Avenue, and East Ward Street, in the 14th Aldermanic District.







EXISTING CONDITIONS



VIEW ALONG KINNICKINNIC AVENUE



PROPOSED PLAZA AT ARCHER STREET



PROPOSED PLAZA AT ARCHER STREET



PROPOSED PLAZA AT ARCHER STREET