

One Region, Focusing on Our Future

CITY OF MILWAUKEE

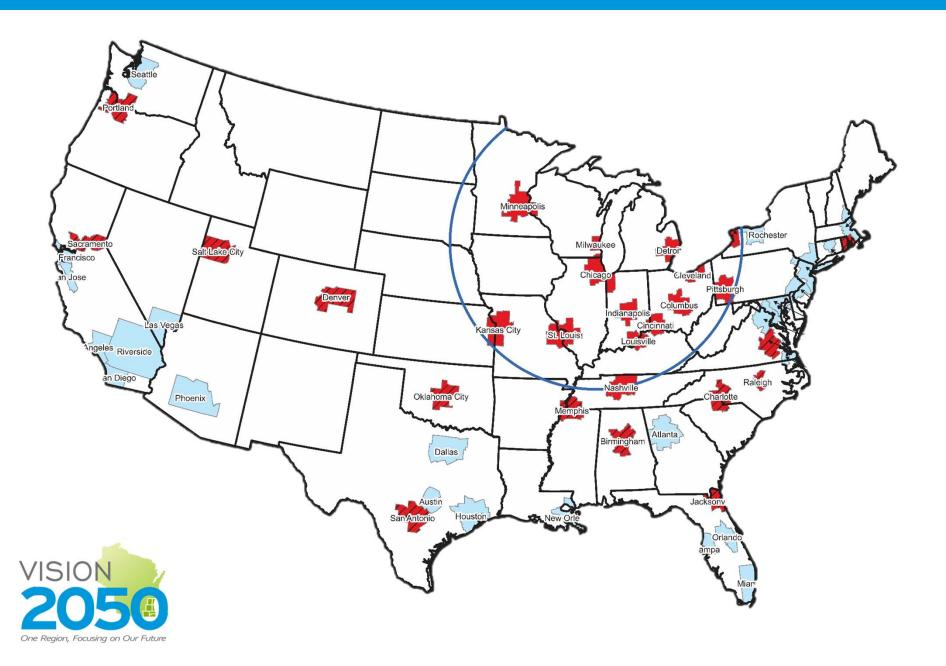
ZONING & NEIGHBORHOOD DEVELOPMENT COMMITTEE

DECEMBER 12, 2017

#### **VISION 2050 Process**



# **Comparing to Our Peer Regions**



#### **Comparing to Our Peer Regions**

- ☐ The Region ranks as one of the:
  - Slowest growing in employment, population, and income
  - Highest in racial disparities in education, income, poverty
  - Lowest in levels of highway congestion and travel delay
  - Highest in transit service decline

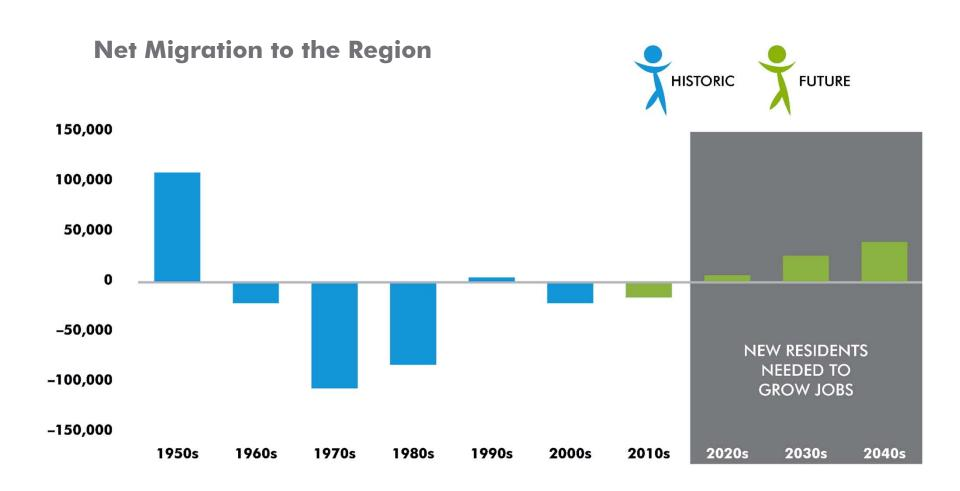








#### A Pivotal Point in Regional Development





## What is VISION 2050?



## **Land Use**









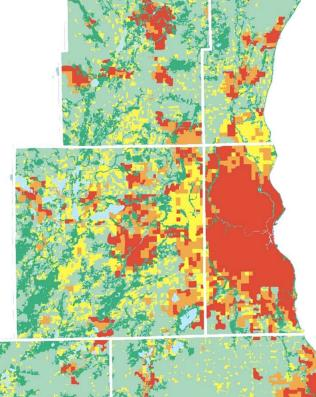




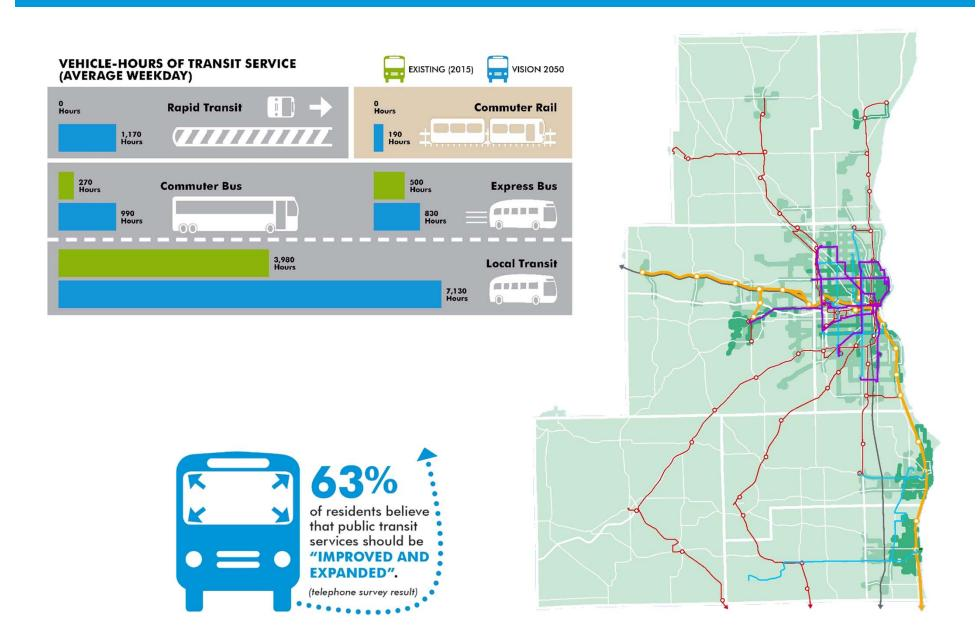





over 90% of residents think IT IS IMPORTANT to preserve natural and agricultural resources (telephone survey result)

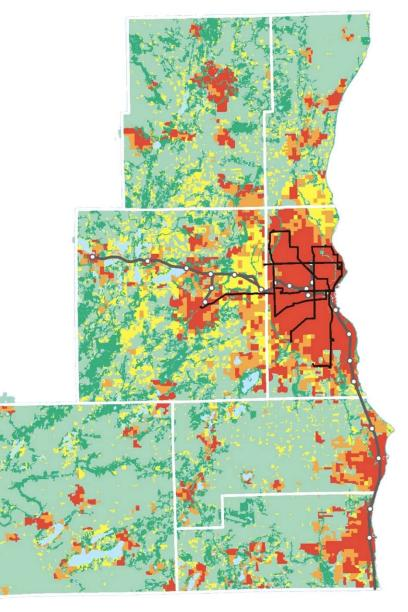


#### **Public Transit**

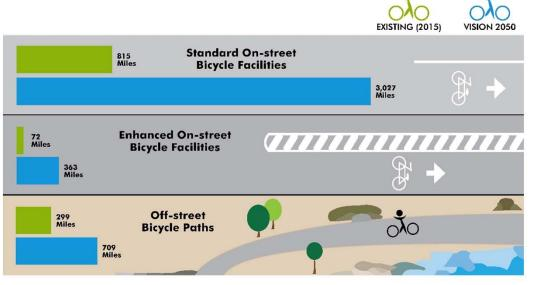


# **Transit Oriented Development**

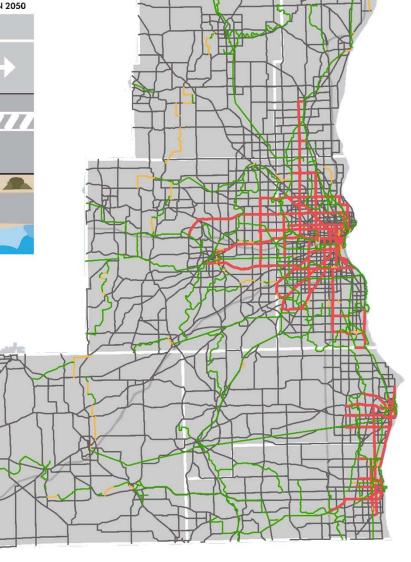




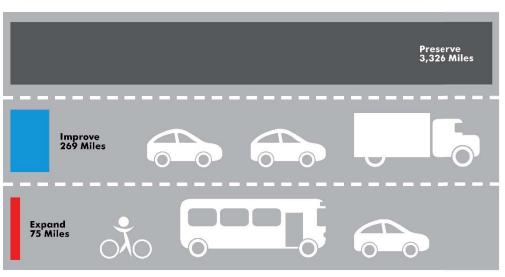
## **Bicycle and Pedestrian**







## **Arterial Streets and Highways**







# **Freight Transportation**



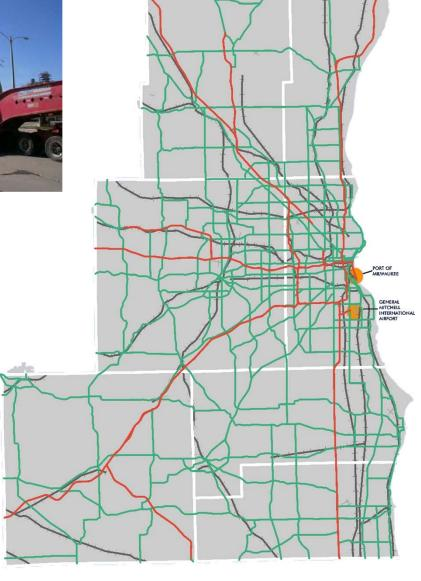












## **Funding**

#### AVERAGE ANNUAL TRANSPORTATION SYSTEM INVESTMENT REQUIRED FOR VISION 2050 (IN MILLIONS OF 2015\$)



#### AVERAGE ANNUAL FUNDING AVAILABLE FOR VISION 2050 (IN MILLIONS OF 2015\$)



# \$161 Million Gap

### Why Implement VISION 2050?

- Increases Region's competitiveness by providing high quality roads, transit, and bicycle facilities
- Links people to jobs using public transit, particularly minority and low-income populations
- Makes public transit an attractive travel option
- Reduces transportation expenses for residents
- Reduces costs of local government infrastructure and new housing
- Modestly reduces congestion even with growth in traffic to 2050



# THANK YOU

VISION2050SEWIS.ORG



