

02 OCTOBER 2017






VIEW FROM OAKLAND LOOKING SOUTH



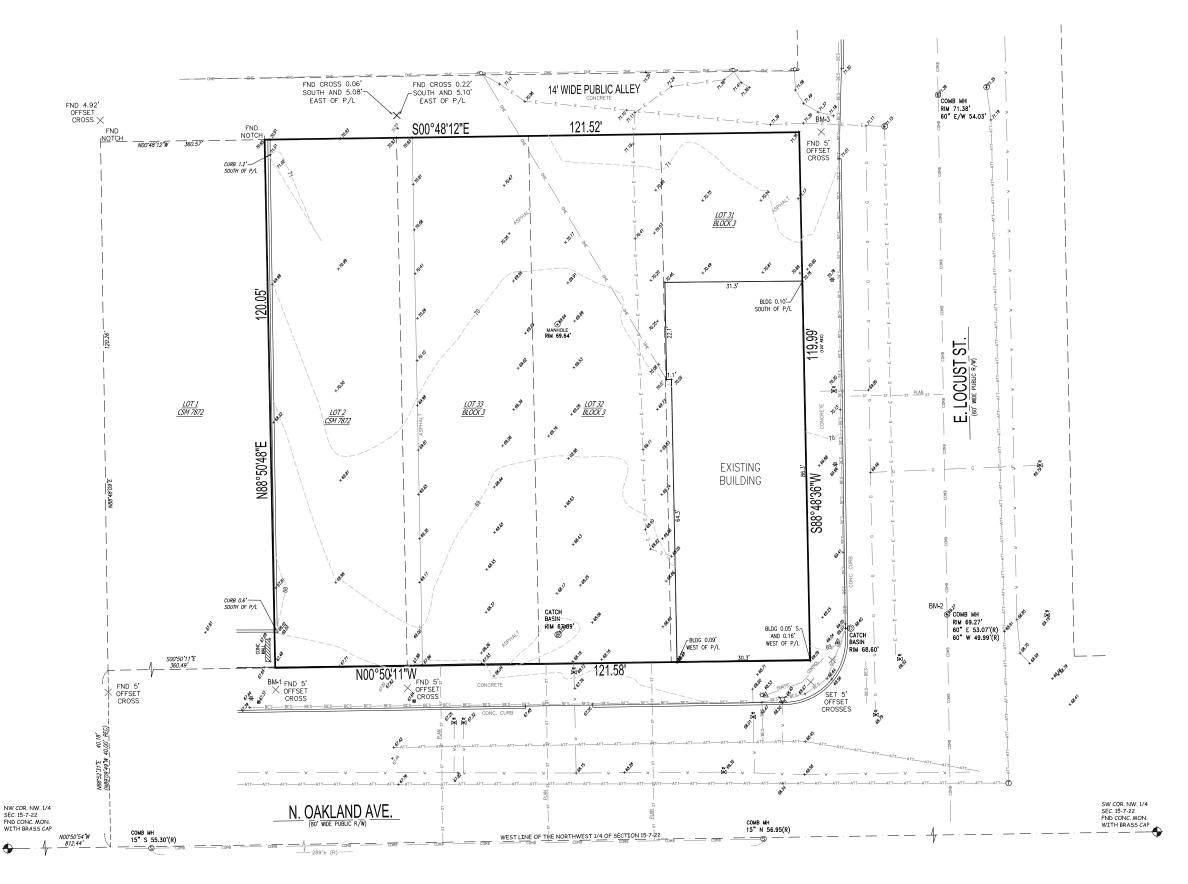
VIEW FROM OAKLAND LOOKING NORTH



VIEW FROM LOCUST LOOKING WEST



VIEW DOWN ALLEY LOOKING NORTH



EXISTING SITE PLAN

LEGAL DESCRIPTION

LOTS 31, 32 AND 33, BLOCK 3, FORSTER AND BRAND'S SUBDIVISION AND LOT 2 OF CERTIFIED SURVEY MAP NO. 7872, all in the Northwest ¼ of the Northwest ¼ of Section 15, Town 7 North, Range 22 East, in the City of Milwaukee, Milwaukee County, Wisconsin.

Address: 2900 - 2914 N. Oakland Avenue

NOTES

- BEARINGS ARE BASED ON THE WEST LINE OF THE NORTHWEST QUARTER OF SECTION 15-7-22, HAVING A RECORDED BEARING OF SOUTH 00'50'54" EAST.
- BENCHMARK FOR ELEVATIONS: CONCRETE MONUMENT WITH BRASS CAP MARKING THE SOUTHWEST CORNER OF THE NORTHWEST 1/4 OF SECTION 15-7-22. ELEVATION: 77.09' CITY OF MILWAUKEE DATUM. ADD 580.6' TO CONVERT TO NOVD 1929
- 3. SITE BENCHMARKS:

 BM-1 = CHISELED CROSS: ELEV: 67.51'

 BM-2 = SEWER MANHOLE: ELEV: 69.27'

 BM-3 = CHISELED CROSS: ELEV: 71.34'
- 4. THE UNDERGROUND UTILITIES SHOWN HAVE BEEN LOCATED FROM FIELD SURVEY INFORMATION AND EXISTING DRAWINGS. THE SURVEYOR MAKES NO GUARANTEES THAT THE UNDERGROUND UTILITIES SHOWN COMPRISE ALL SUCH UTILITIES IN THE AREA, ETHER IN-SERVICE OR ABANDONED. THE SURVEYOR FURTHER DOES NOT WARRANT THAT THE UNDERGROUND UTILITIES SHOWN ARE IN THE EXACT LOCATION AS INDICATED, ALTHOUGH THE SURVEYOR DOES CERTIFY THAT THEY ARE LOCATED AS ACCURATELY AS POSSIBLE FROM THE INFORMATION AVAILABLE. THE SURVEYOR HAS NOT PHYSICALLY LOCATED THE UNDERGROUND UTILITIES. DIGGERS HOTLINE TICKET NO. 2016/16/04551

LEGEND

- SET IRON STAKE
- O FOUND IRON PIPE
- P/L- PROPERTY LINE x 100.00 - EXISTING SPOT ELEVATION
- (R) RECORDED
- (M) MEASURED
- S SEWER MANHOLE
- © COMMUNICATION MANHOLE
- E ELECTRIC MANHOLE
- O CATCH BASIN
- UTILITY MANHOLE
- EM ELECTRIC METER
- GM GAS METER
- ₩ WATER VALVE
- ∰ GAS VALVE
- യ- UTILITY POLE
- △ TRAFFIC LIGHT ■ - PARKING METER
- LAND AREA

💢 – HYDRANT

△ - TRAFFIC LIGHT

☐ - UTILITY BOX

Q- STAND PIPE

T - TRANSFORMER

BOLLARD

▼ - FLOOD LIGHT


MONITORING WELL

---- - CHAIN LINK FENCE

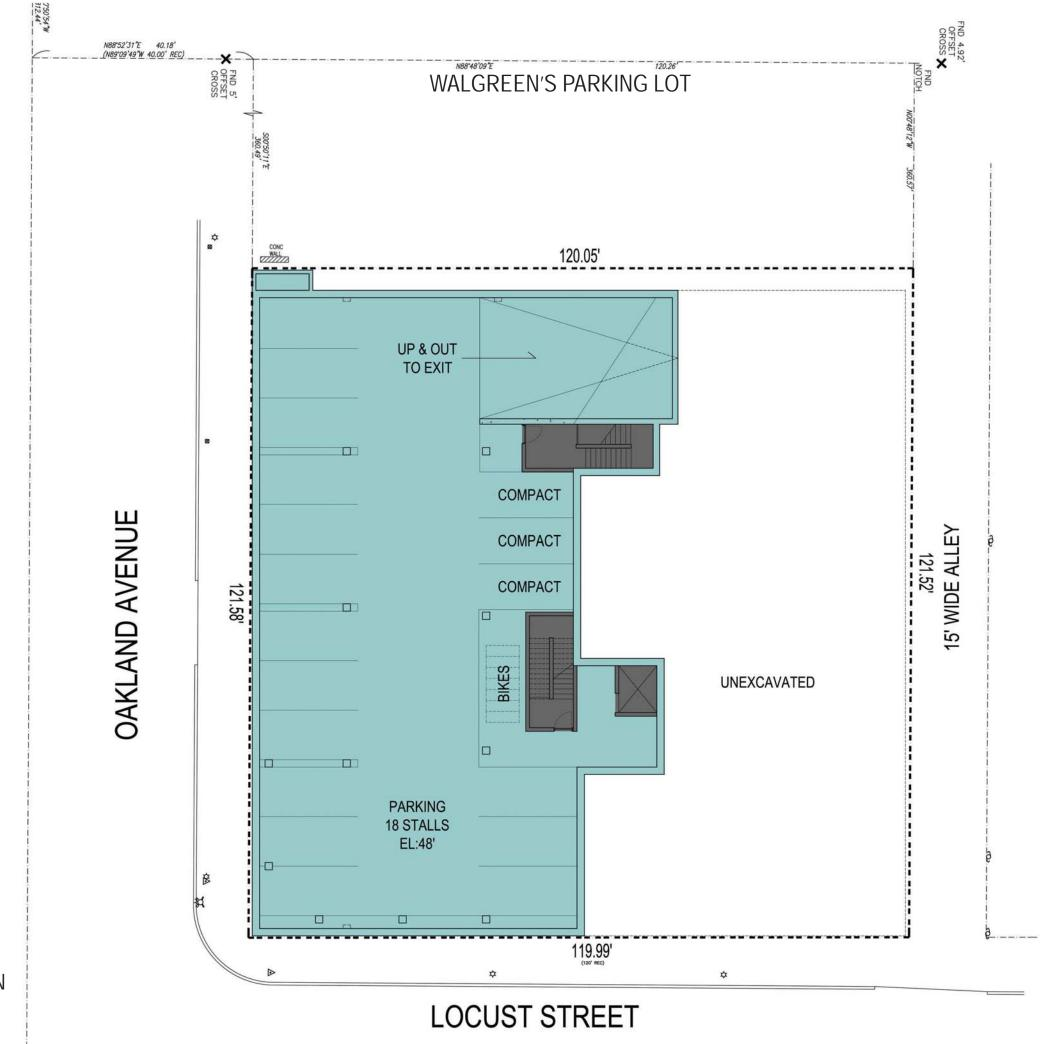
AC - AIR CONDITIONER



— x — — — GUARD RAIL

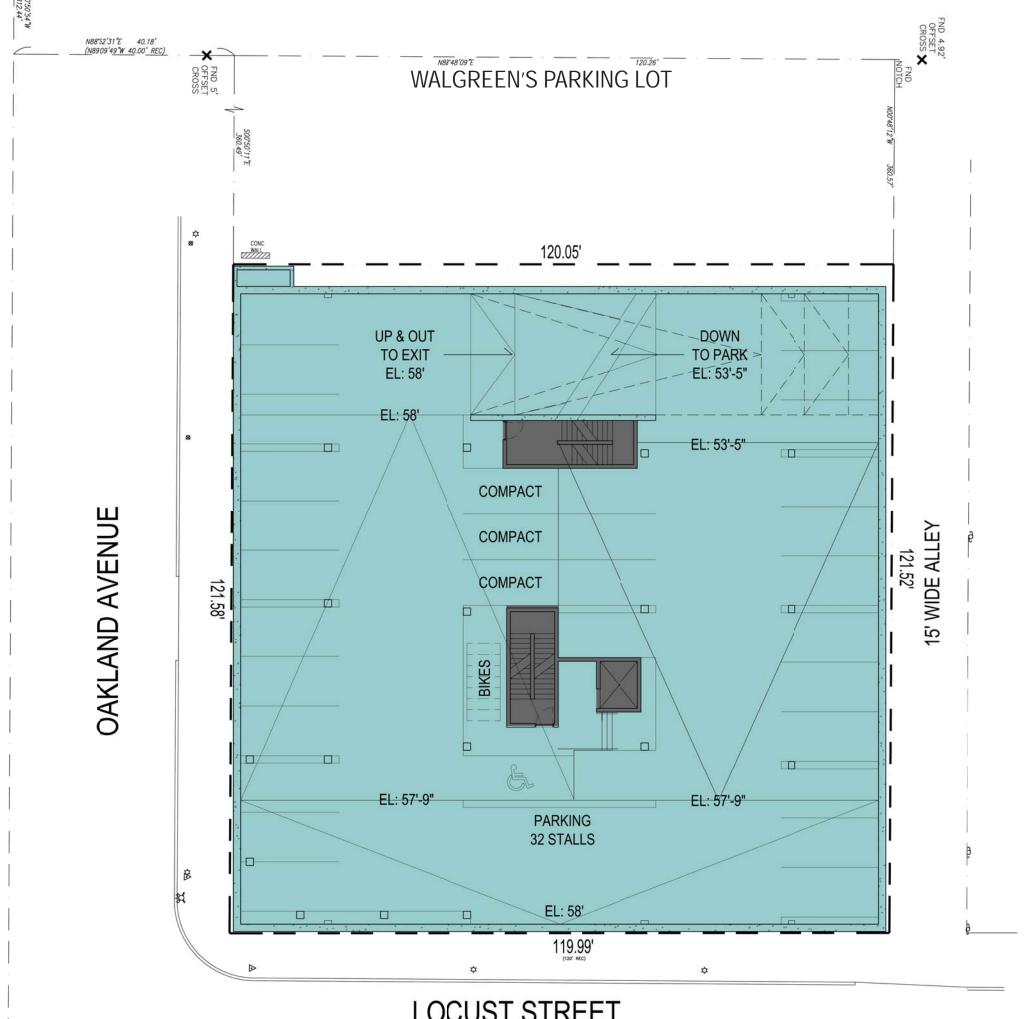








SCALE: 1/8" = 1'-0" NOTE: ALL DIMENSIONS ARE APPROXIMATE



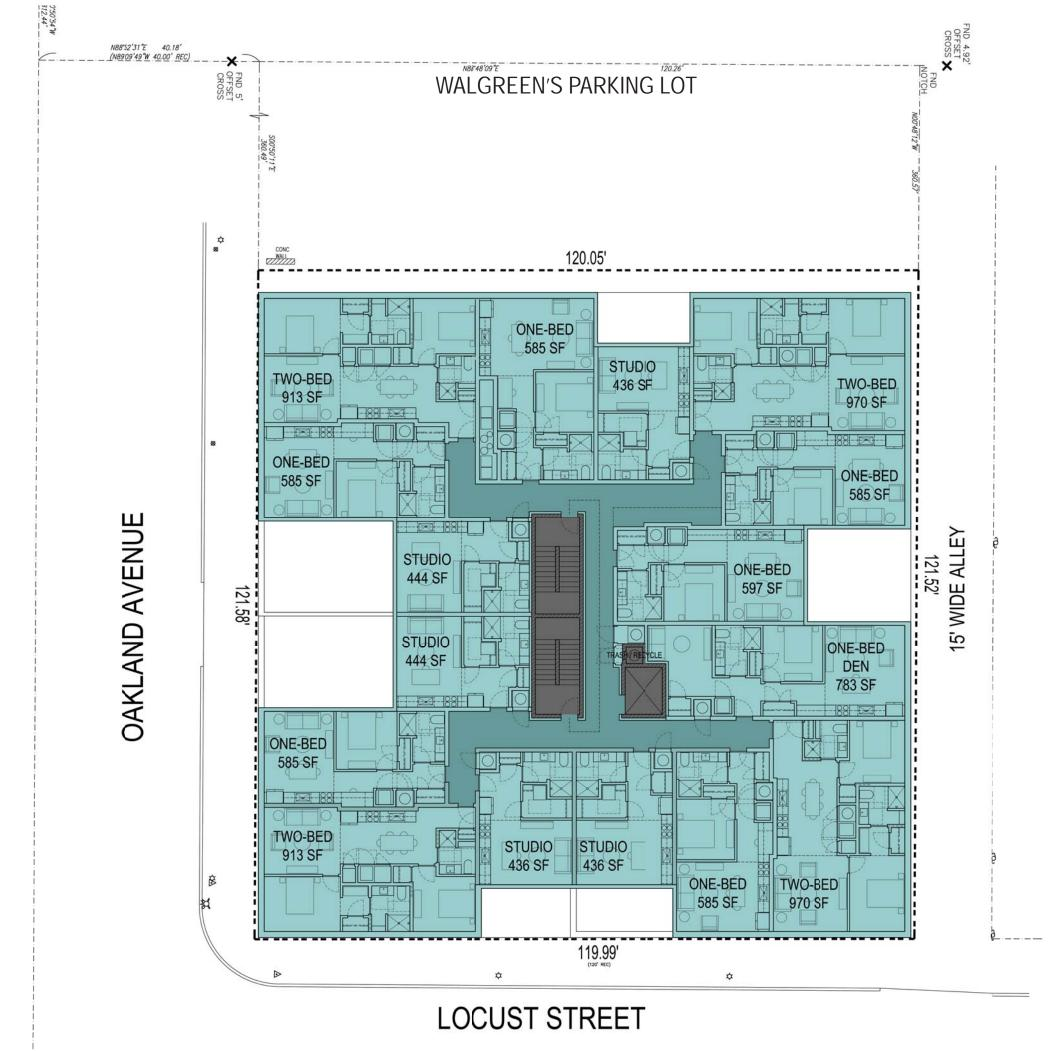








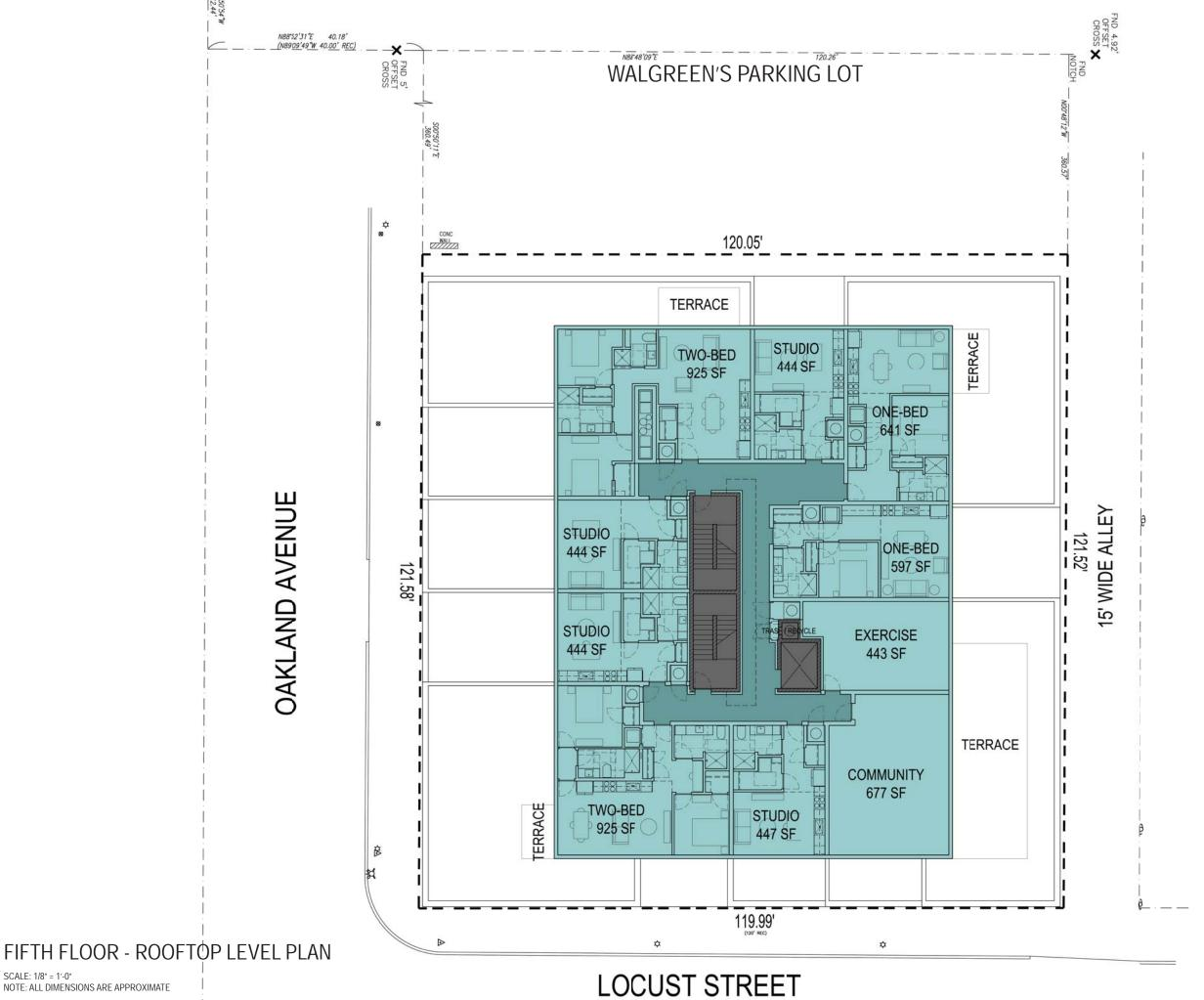














2900 APARTMENTS
2900 NORTH OAKLAND AVENUE, MILWAUKEE, WI 53211





BASE:

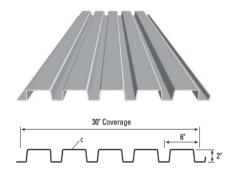



STEEL CHANNEL SIGN BACKING



BRICK


BODY OF BUILDING:





METAL WALL PANEL PHOTO FOR PROFILE, DARK BRONZE COLOR PROPOSED

BUILDING CORE:



BAR STOCK STEEL FRAMES, PAINTED W/ MESH IN-FILL

ROOFTOP GUARDRAILS:

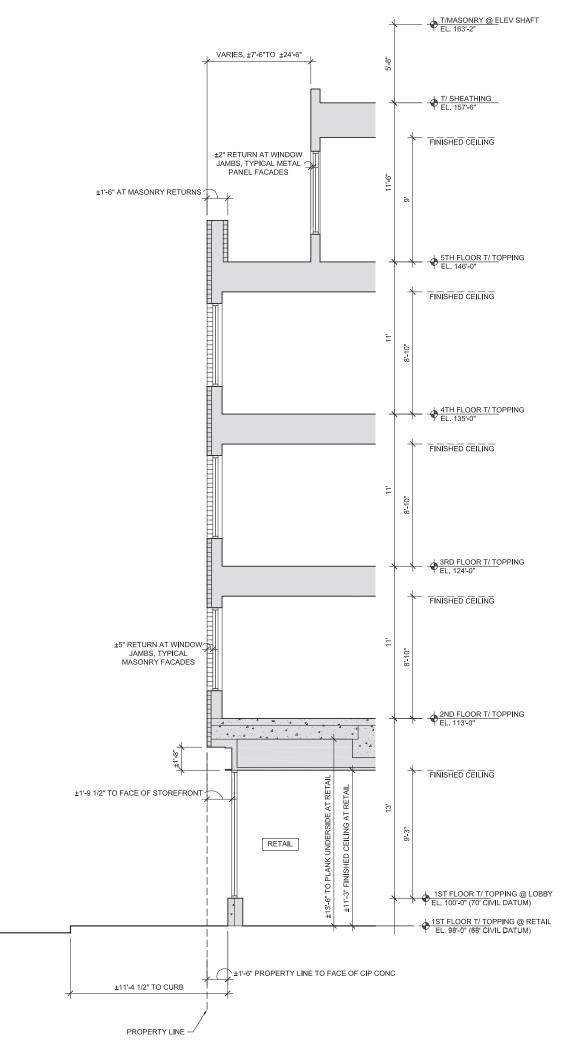


EAST (ALLEY) ELEVATION



WEST (OAKLAND AVENUE) ELEVATION

SOUTH (LOCUST STREET) ELEVATION





VIEW FROM OAKLAND - LOCUST INTERSECTION LOOKING NORTHEAST



VIEW FROM OAKLAND LOOKING SOUTHEAST