



BID No.: None Zoning: LB2 Total SF: 49,450 SF Northeast Area Plan Alderwoman Coggs

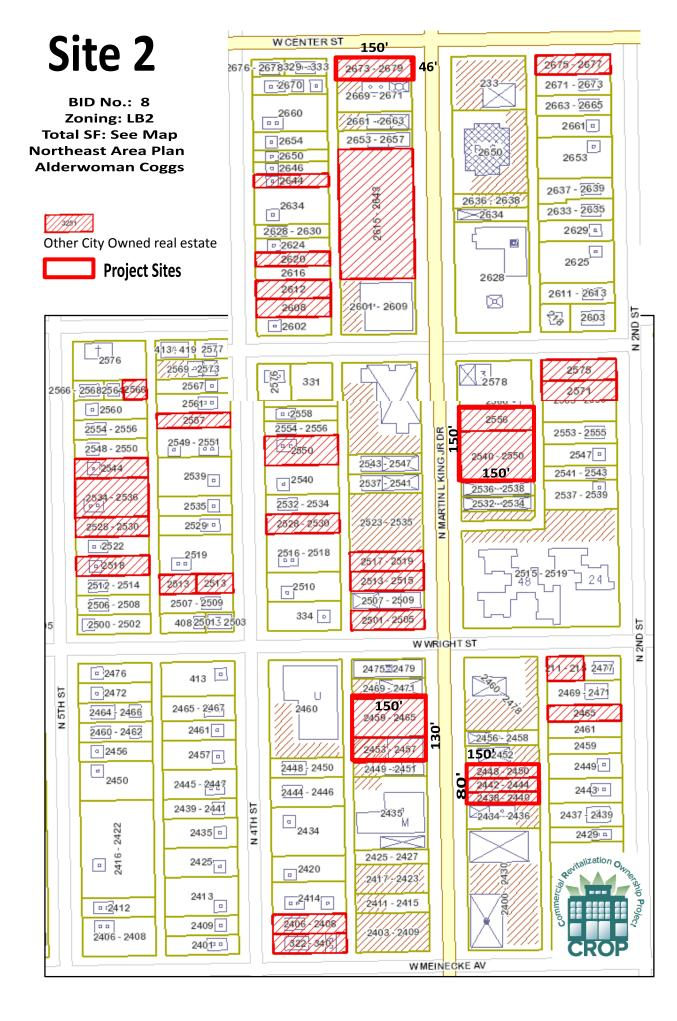


**Project Site** 



Other City owned real estate









2673-79 North Dr. Martin Luther King Jr. Drive Approximate building area: 7,200 SF

(rear of Building)



2340-56 North Dr. Martin Luther King Jr. Drive







2453-65 N. Dr. Martin Luther King Jr., Drive Approximate building area: 3,252 SF



2438-50 N. Dr. Martin Luther King Jr., Drive





BID No.: 32
Zoning: LB2
Fond du Lac & North Area Plan
Alderman Stamper

Other City Owned real estate

**Project Sites** WMEINECKE AV UC St. Ann Center for **Intergenerational Care** 2450 2328 - 2364 2341 UC\_ W NORTH AV 94 **60**' 118' N 25TH ST N 27TH ST 2521 2605 2407 2239/2241 2234 2235 - 2237 2234 <u>-2230</u> 22331 2229 2230 - 2232 2223/ 2218 2218 - 2220 221,8 2512-2514 N 24TH PL .2472 2480 r2476 2201 -W GARFIELD AV


2467

2481

2505

2517 2513 2509





2451-57 W. North Ave: three-story mixed-use building and two story mixed-use buildings; combined area approximately 21,134 SF NOTE: Collaboration with the interested Buyer is required.



East Side of Building



West Side of Building and Lot

2501-03 W. North Ave: two-story, 5,144 SF building

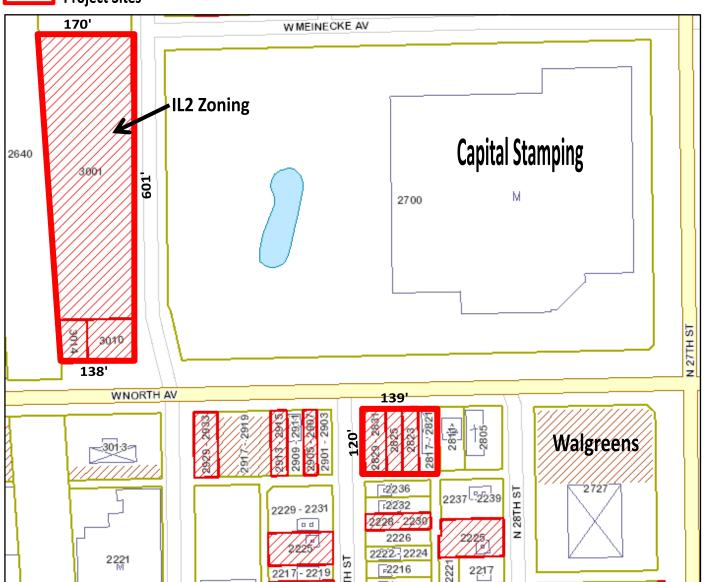
2509 W. North Ave: 40' x 118'= 4,720 SF vacant lot





BID No.: 28
Zoning: LB2 and IL2
Fond du Lac & North Area Plan
Alderman Stamper









2817-21 West North Ave: Mixed-use, three-story, 7,854 SF

2823-31 West North Ave: vacant lot; approximately 100' x 120'



3010-14 W. North Ave. and 3001 N. 30<sup>th</sup> St.: Combined area of approximately 92,554 SF. All three parcels are zoned IL2.

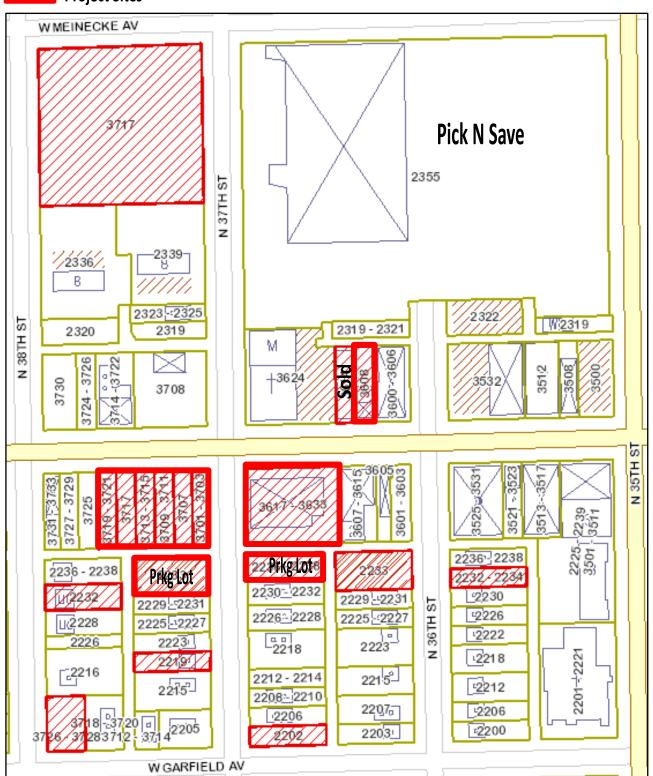


Other City Owned real estate





BID No.: 28; NID No.: 03; and/or TID No.: 40
Zoning: LB2 and RT4
Washington Park Area Plan
Alderman Stamper





#### 3608 W. North Ave.

Mixed Use Building; Approximately 3,516 SF situated on a 3,600 SF lot.



#### 3617-33 W. North Ave.

Commercial building approximately 4,940 SF and lot size approximately 17,280 SF.

10-onsite parking space and one on site handicapped parking space. (See aerial photograph below)

#### 2236-38 N. 37<sup>th</sup> Street:

Additional parking, approximately 11 spaces. (See aerial photograph below)

#### 3701-21 W. North Avenue;

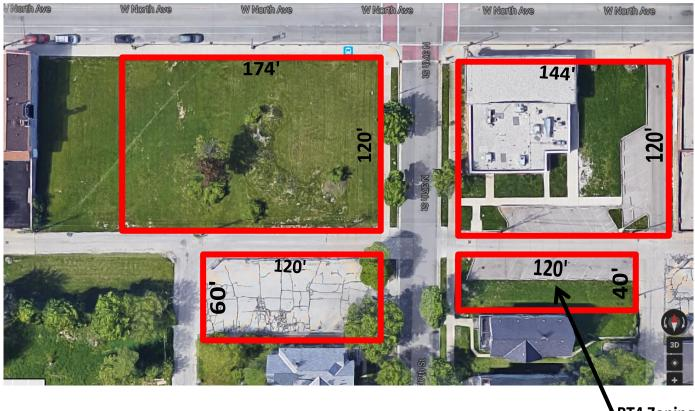
Lot area approximately 174' x 120' or 20,880 SF.

#### 2233 N. 37<sup>th</sup> Street:

Surface parking lot having 15 spaces.







RT4 Zoning



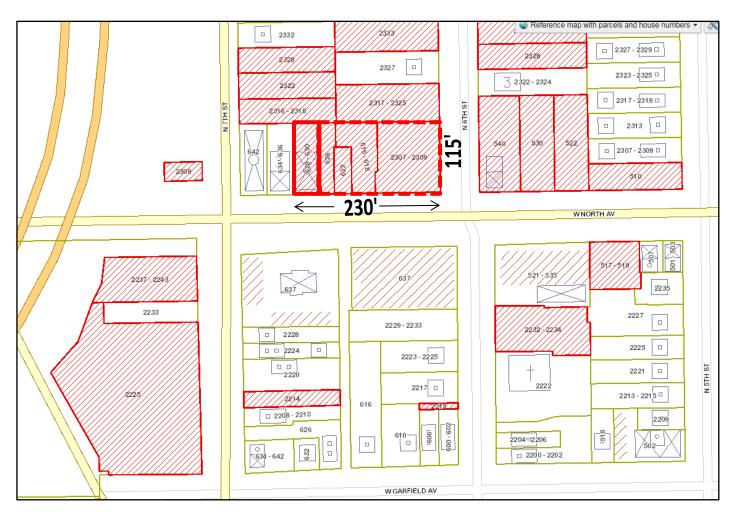
Other City Owned real estate



TID No.: 59
Zoning: LB2
Total SF: See Map
Northeast Area Plan
Bronzeville Redevelopment Area
Alderwoman Coggs











628-30 West North Avenue

Building Area: Approximately 2,356 SF

The property is located within the Bronzeville Cultural and Entertainment District





BID No.: 39 Zoning: LB2 Total SF: See Map West Side Area Plan Alderman Murphy and Alderman Rainey







4704-06 W Center St.: Single-story commercial building; approximate building area 4,505 SF; lot area 5,732 SF;

Zoned LB2

5016-18 W Center St.: Vacant Lot, approximately 36' x 100' or 3,600 SF. Zoned LB2





5128-30 W. Center 5124-26 W. Center

 $\underline{5124-26~W.~Center}$ ; mixed-use building having three residential units; approximate building area 3,380 SF; lot area 3,600 SF

 $\underline{5128-30~W.~Center}$ ; mixed use building having three residential units; approximate building area 4,470 SF; lot area 4,560 SF

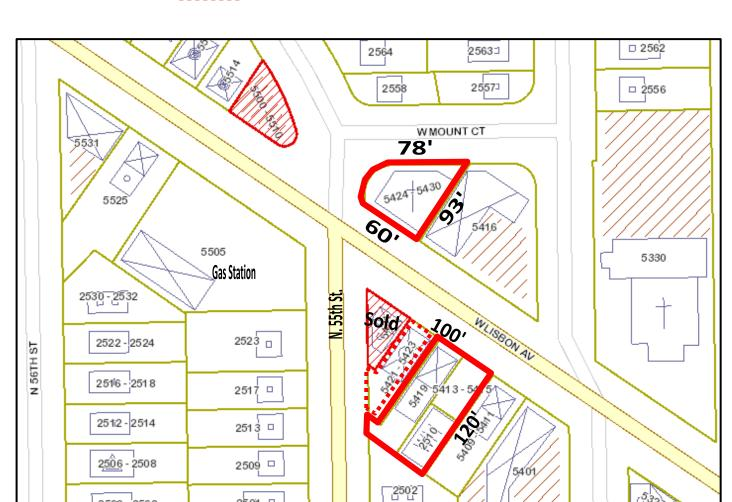


Other City Owned real estate





**BID No.: None Zoning: LB2 Total SF: See Map West Side Area Plan Alderman Murphy** 



W WRIGHT ST

2501 -


2500 - 2502







2510 North 55<sup>th</sup> Street: Photograph from North 55<sup>th</sup> Street looking east. Two-story, warehouse building; approximately 4,080 SF situated on a 2,267 SF lot.






<u>2510 North 55<sup>th</sup> Street</u>: (Photograph from W. Lisbon Ave. looking south. Building is situated behind vacant lot known as 5413-15 W. Lisbon Ave.)

<u>5413-15 W. Lisbon Ave.</u>: Vacant lot, approximately 2,113 SF also part of Project Site.

<u>5419 W. Lisbon Ave.</u>: Single-story, mixed-use building converted to all commercial. Building area is approximately 1,678 SF situated on a 3,347 SF lot.

<u>5421-23 W. Lisbon Ave.</u>: Single story, general office building; approximately 1,452 SF situated on a 3,255 SF lot.



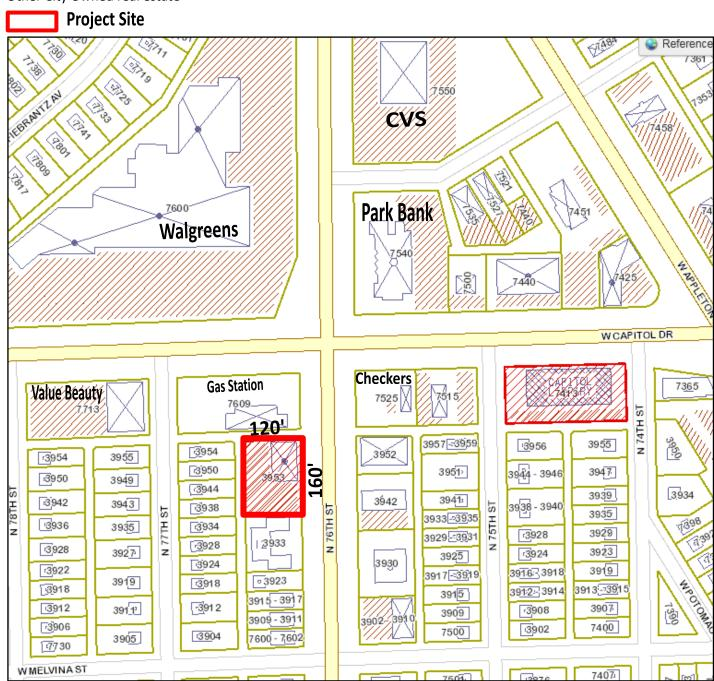






BID No.: None Zoning: LB2 Total SF: See Map West Side Area Plan Alderman Bohl

Other City Owned real estate

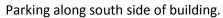















Parking along north side of building.





BID No.: 19
Zoning: LB2
Total SF: See Map
Near North Area Plan
Alderman Hamilton



#### **Project Site**





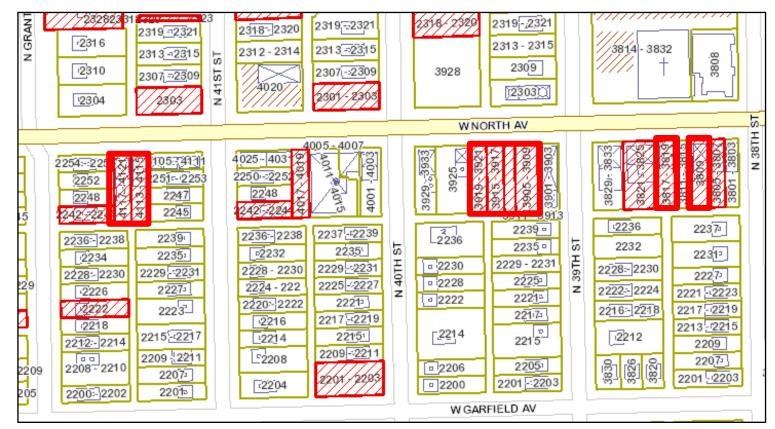
3608 W. Villard Ave.: Former Theater; Building and Lot area 7,200 SF





BID No.: 28 TID No.: 40 Zoning: LB2 Total SF: See Map Washington Park Area Plan Alderman Stamper







#### 3809 W. North Ave.:

Mixed use building with one residential unit Lot Size 3,600 SF Building Area 6,000 SF



#### 3817-19 W. North Ave.:

Mixed use building with one residential unit Lot Size 3,600 SF Building Area 2,671 SF








Site 11



3905-3921 West North Avenue: Combined area of approximately 120' x 120' or 14,400 SF



## 4113-15 W. North Ave. Mixed use building with one residential unit Lot Size 3,600 SF Building Area 2,496 SF



#### 4117-21 W. North Ave. Mixed use building with three residential units Lot Size 3,600 SF Building Area 3,458 SF



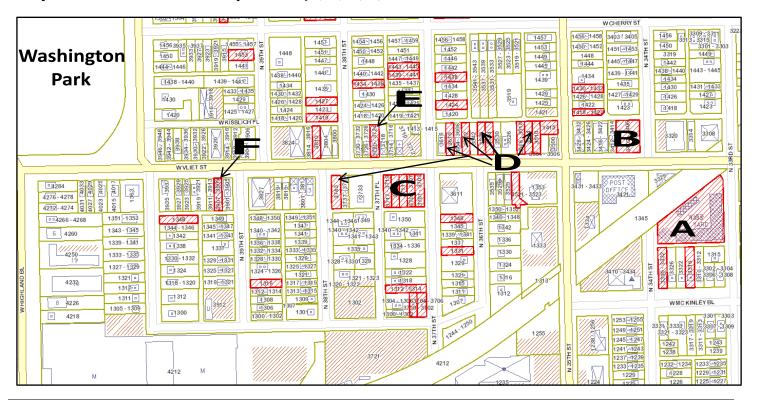






BID No.: None
Zoning: See Below
Total SF: See Map
Washington Park Area Plan &
Near West Side Plan Area
Aldermen Stamper & Bauman


#### Project Sites are identified by letters (A, B, D, E, and F)



A: 1333 North 33<sup>rd</sup> Street;

Ownership: DPW Zoning: IL2

42,000 SF lot improved DPW Sanitation Yard with three masonry buildings having a combined area of approximately 9,200 SF used for offices, storage and vehicular garage.



**B:** 3402-06 West Vliet Street

Ownership: Redevelopment Authority



Approximately 90' x 120' or 10,800 SF parcel Zoning: LB2



**C:** 3701-19 West Vliet Street Zoning: Planned Development

Ownership: Redevelopment Authority Lot Area Approximately: 156' x 120' or

18,720 SF.



D: 1415 N. 35<sup>th</sup>, 3510-14 and 3743 West Vliet

Street

Ownership: City of Milwaukee

Zoning: LB

3516-18, 3534, 3538, 3602 and 3610 W.

**Vliet Street** 

Ownership: City of Milwaukee

Zoning: RT4

E: 3720-24 West Vliet Street

Ownership: City of Milwaukee

Zoning: LB2

Individual lots are approximately 30' x 120' or 3,600 SF

Two stories, 4,616 SF mixed-use building built in 1925. Upper units having one two-bedroom and two one-bedroom apartments with first floor commercial space. Listing Page Attached: <a href="http://city.milwaukee.gov/ImageLibrary/Groups/cityDCD/realestate/C">http://city.milwaukee.gov/ImageLibrary/Groups/cityDCD/realestate/C</a> ommercialBldgsforSale/3720-24WVlietSt\_ListingSheet.pdf

# F: 3907-09 West Vliet Street Ownership: City of Milwaukee Zoning: LB2 Two stories, 3,629 SF building built in 1926. Upper two-bedroom apartment with first floor commercial space. Listing Page Attached: http://city.milwaukee.gov/ImageLibrary/Groups/cityDCD/realestate/CommercialBldgsforSale/3907-09WVlietSt ListingSheet.pdf



Attached are 12 development sites located within the City of Milwaukee's commercial corridors. The development sites are potential development opportunities for ACRE Students as well as other Private Sector Developers. The City of Milwaukee ("City") and Redevelopment Authority of the City of Milwaukee ("RACM") own the properties identified on all 12 development site maps including vacant lots and improved properties. While information regarding these 12 development sites is being provided by the City and RACM for the educational use of the 2016-17 ACRE class, many of the properties (improved and vacant lots) are being actively marketed by the City of Milwaukee Real Estate Section, and may be sold at any time. The City and RACM make no representations regarding the ongoing availability of any of the 12 development sites for the implementation of any plans developed by the 2016-17 ACRE class.

