

CARVED LIMESTONE BALUSTER BASE (PLINTH).

ROOF-SLOPE CUT BACK. LIMESTONE ASSEMBLY DECONSTRUCTED, **CINDER INFILL** REMOVED.




COPPER CORNICE CONDUCTOR, REVEALED.



Scale As indicated

Drawing No.

A101

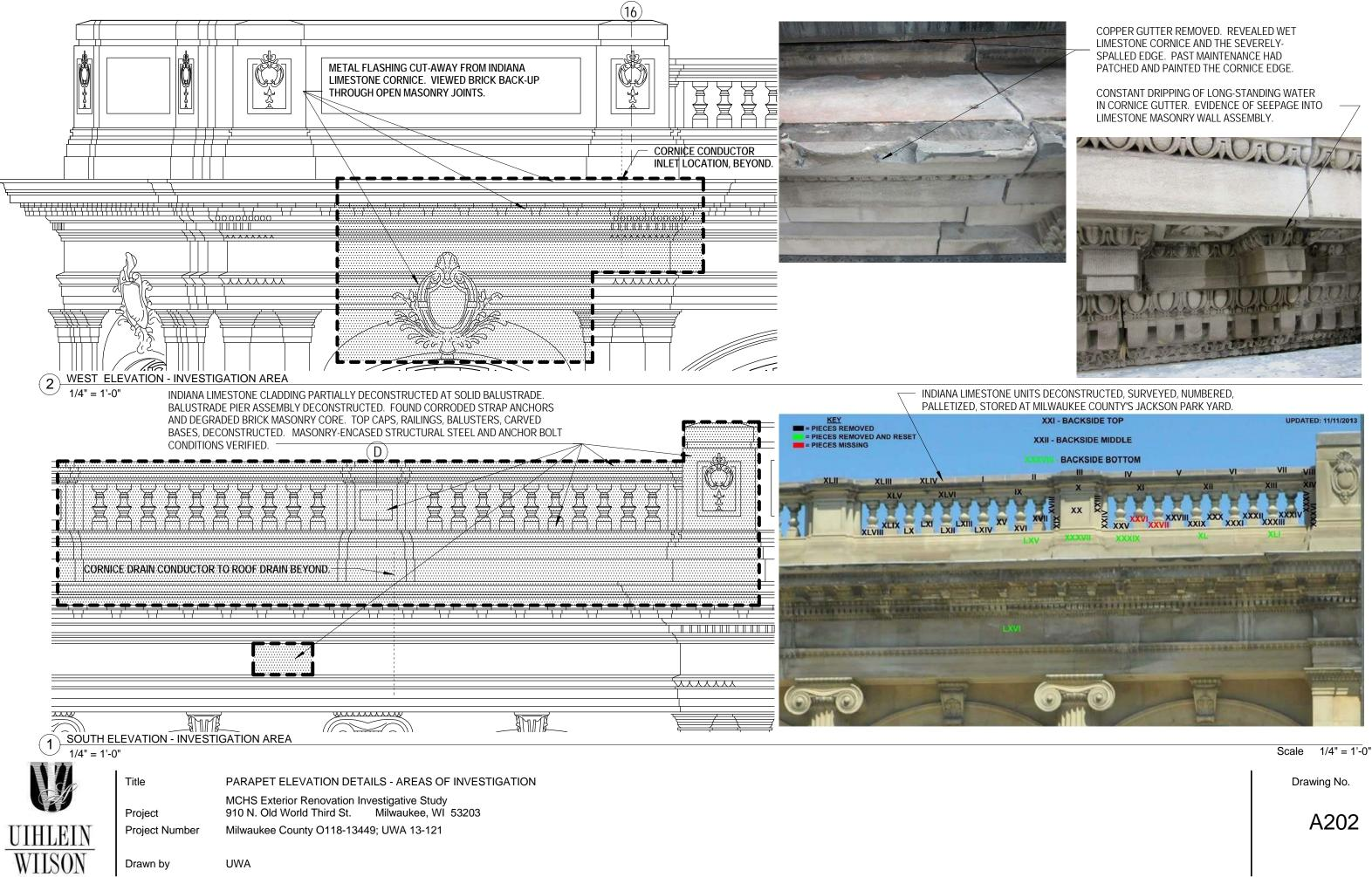


	eld verify	
PARAPET: PERIMETER at coi PERIMETER at pai BALUSTRADE BALUSTRADE, SC BALUSTRADE BA' CARVED BALUST BALUSTRADE PIE	rapet edge 461 ft.* 330 ft.* DLID 131 ft.* YS 20 ERS 10 per bay	
CARTOUCHE UNITS: NORTH ELEVATIO	DN 1 location	
EAST ELEVATION WEST ELEVATION SOUTH ELEVATION	2 locations 2 locations	
TOTAL LIMESTONE: INDIANA LIMESTO) DNE - COLOR: BUFF; GRADE: SELECT	
PINS, STRAP AND FLASHING: GALV	Hors: Mild Steel (Existing) Hors, Rods: SS (proposed) Anized Steel; Aluminum (Existing) Loy Coated Copper (proposed)	
Cornice Gutter and Flashing: Copper, (Existing) Zinc-tin Alloy Coated Copper (Proposed)		
Cornice Conductor: Copper. Sheath	IED IN 1989	
ROOF DRAINS - CAST IRON. INSTALLED IN 2010 ROOF DRAIN DOWNPIPES - CAST IRON, 4" diam. ORIGINAL		

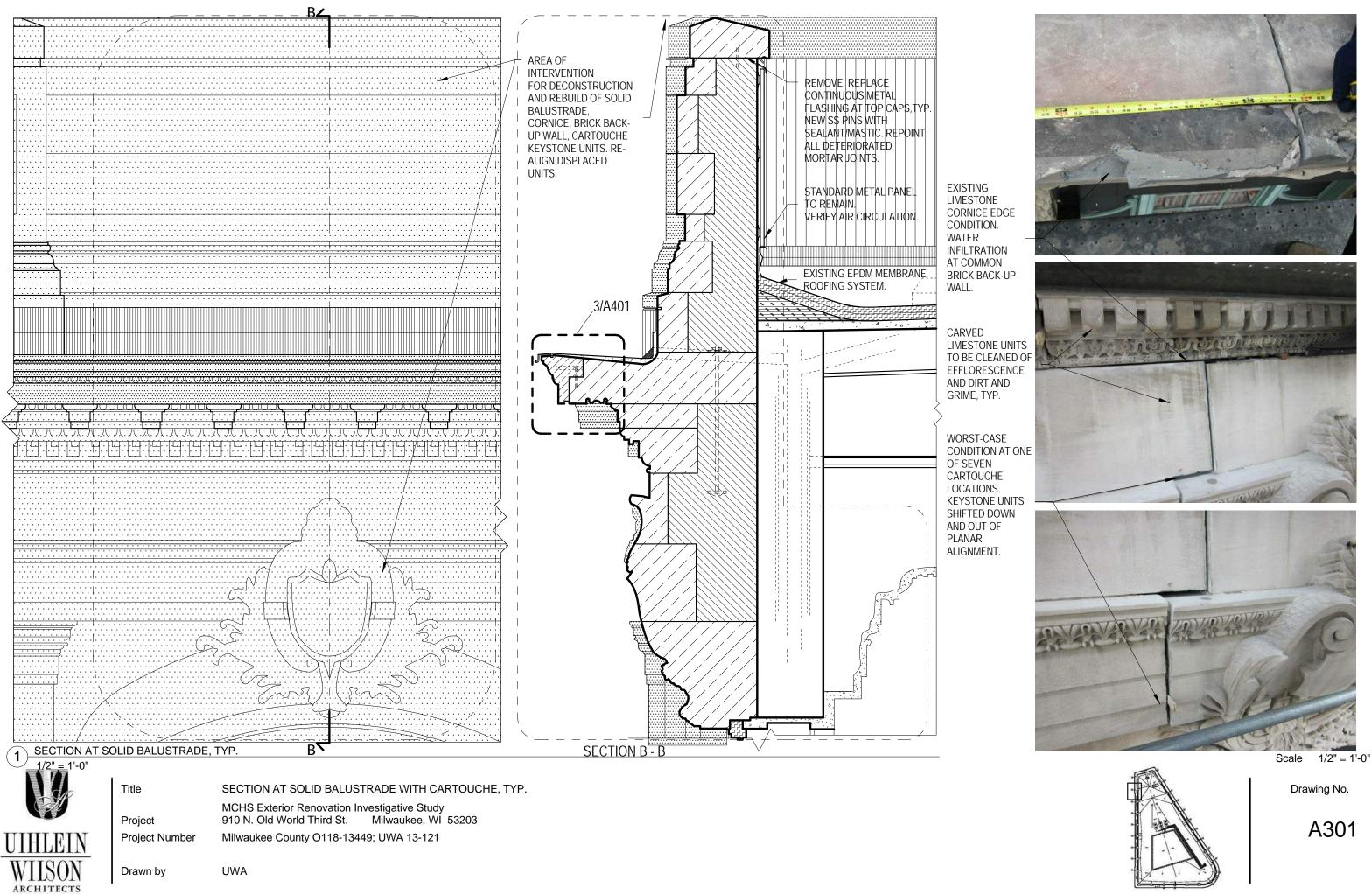
Scale 1/16" = 1'-0"

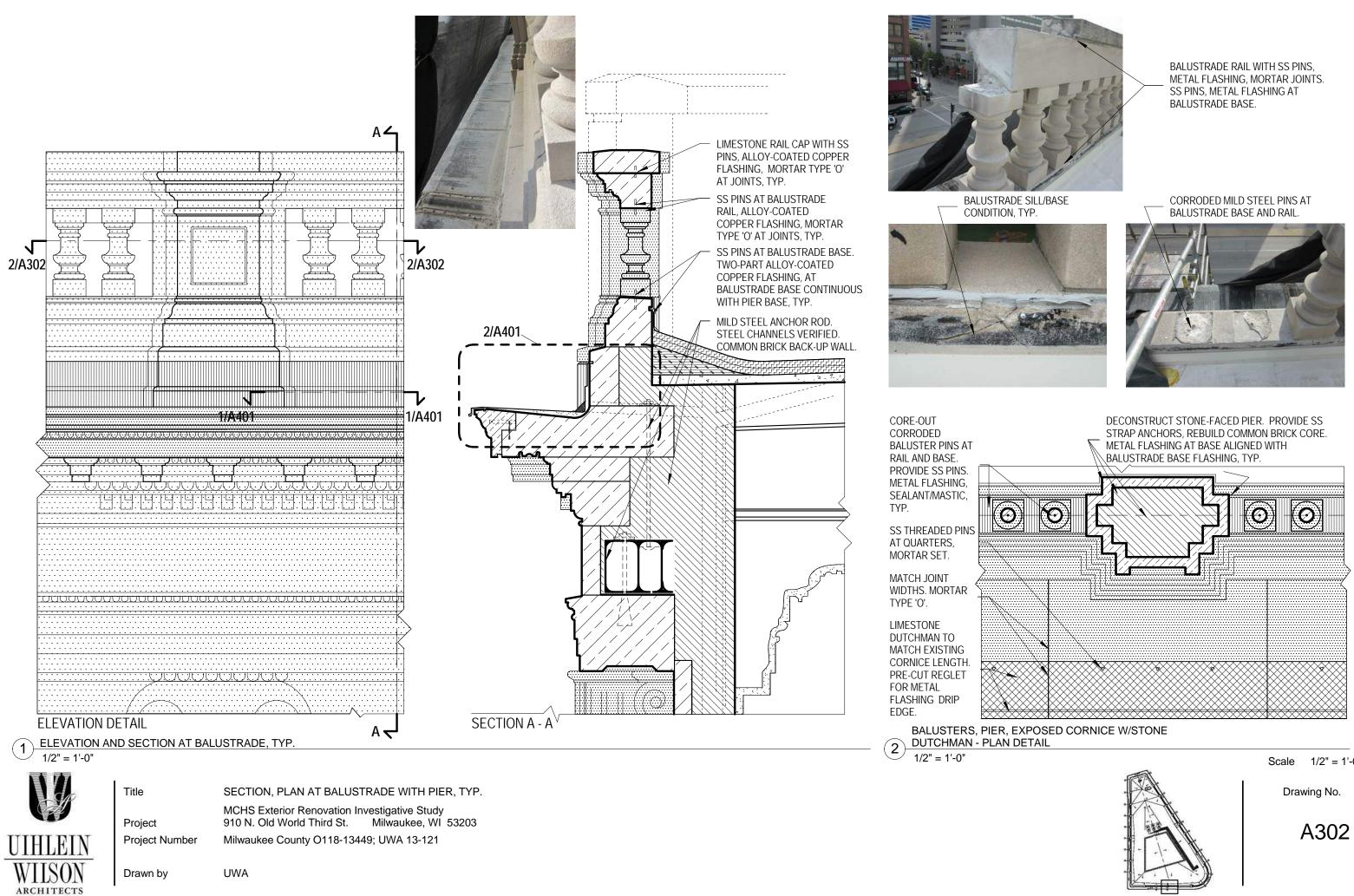
Drawing No.

A201



ARCHITECTS



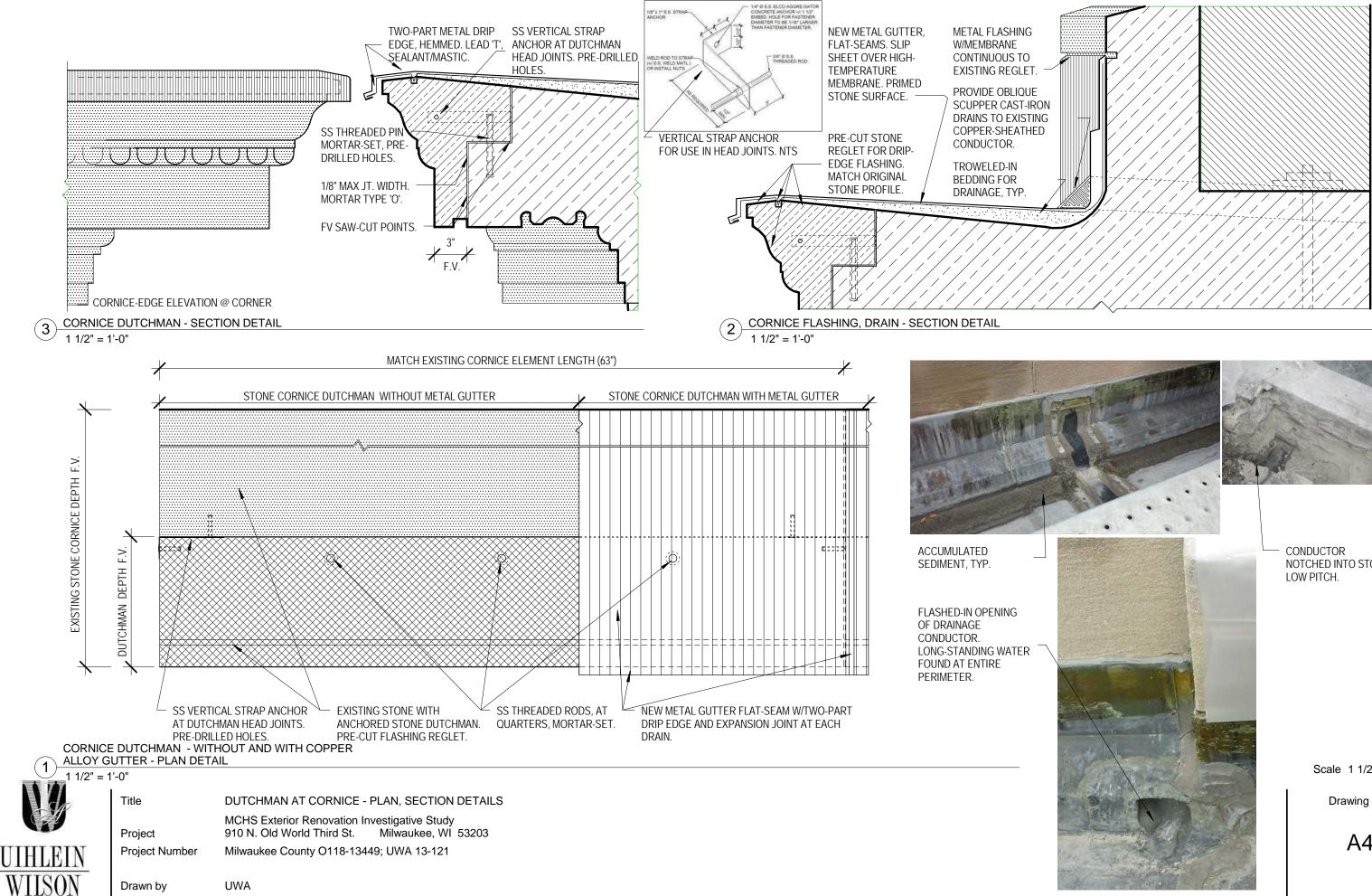








Scale 1/2" = 1'-0"



ARCHITECTS

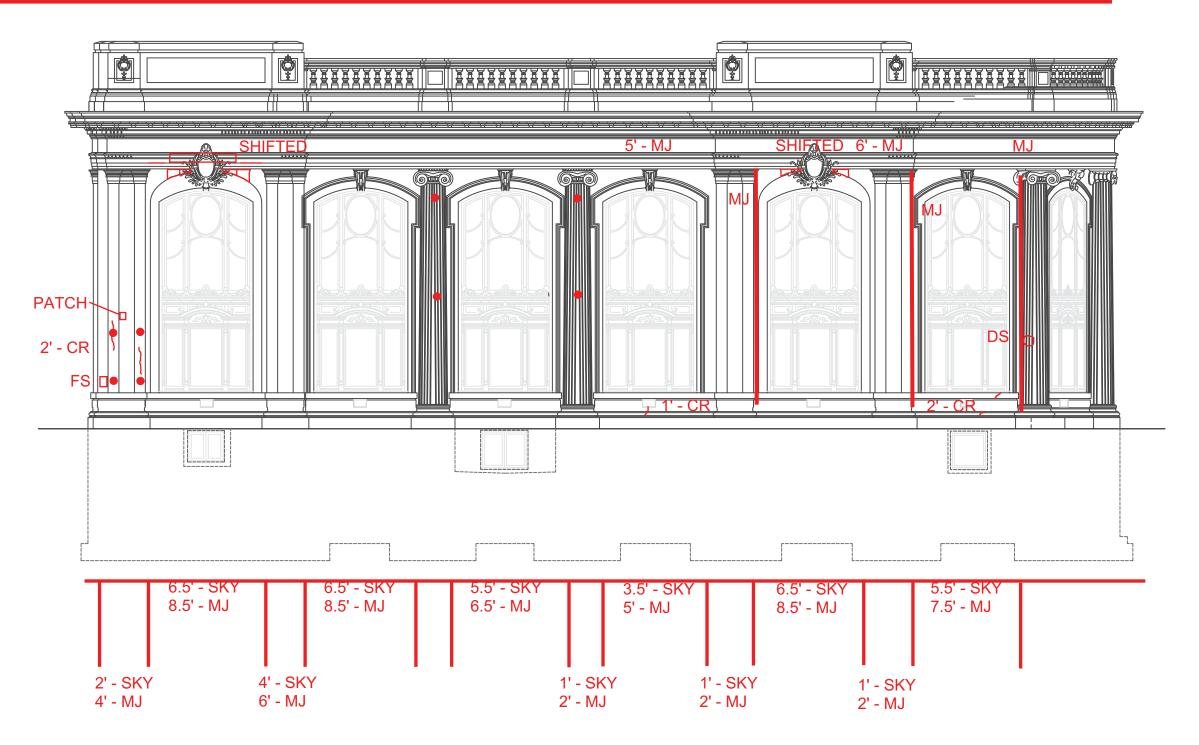
NOTCHED INTO STONE,

Scale 1 1/2" = 1'-0"

Drawing No.

A401

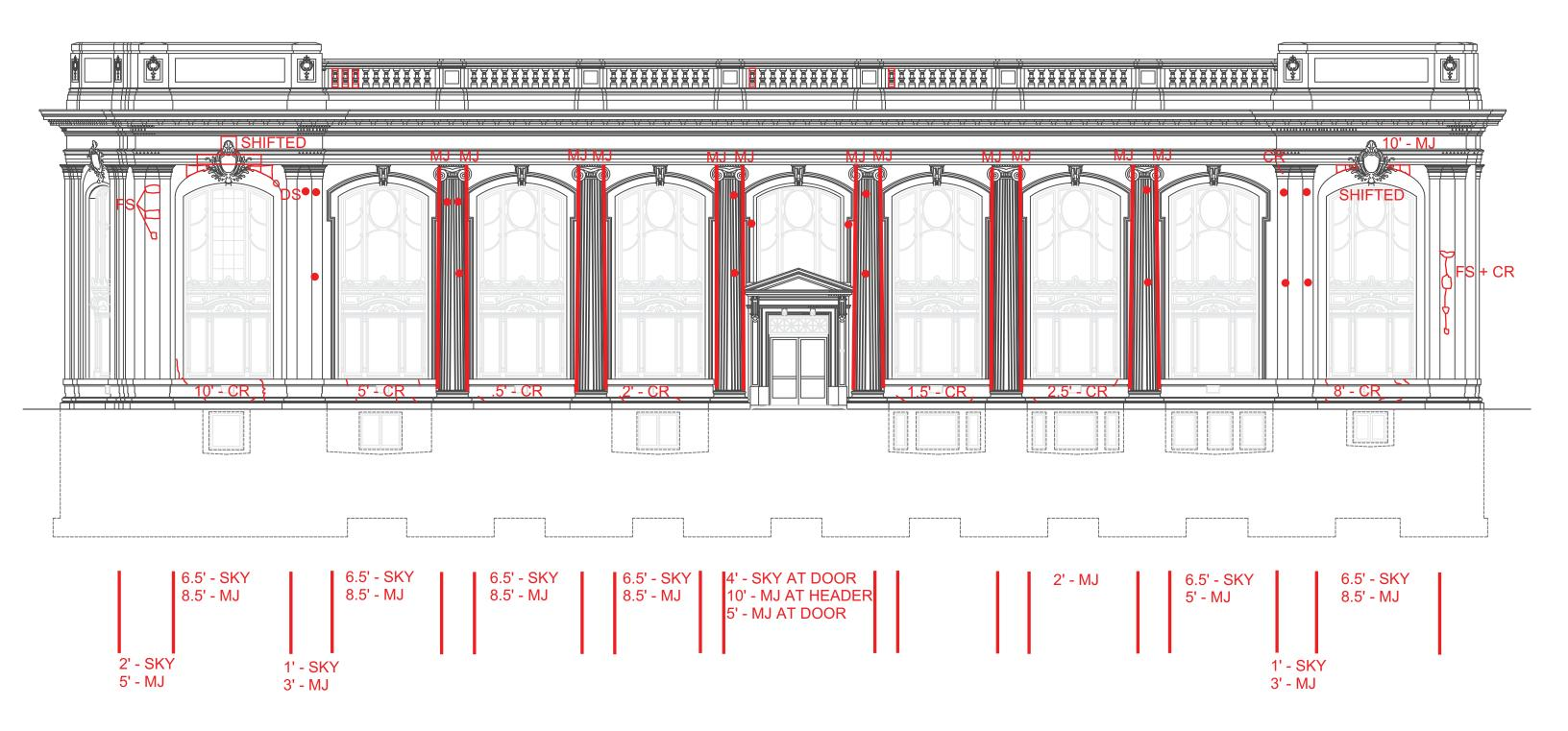
Kilbourn St. Elevation (SOUTH)



DRAWING KEY :

FS = FLAT SPALL DS = DECORATIVE SPALL MJ = CRACKED MORTAR JOINT SKY = SKYWARD FACING JOINT CR = CRACK IN LIMESTONE • = ATTACHMENT LOCATION

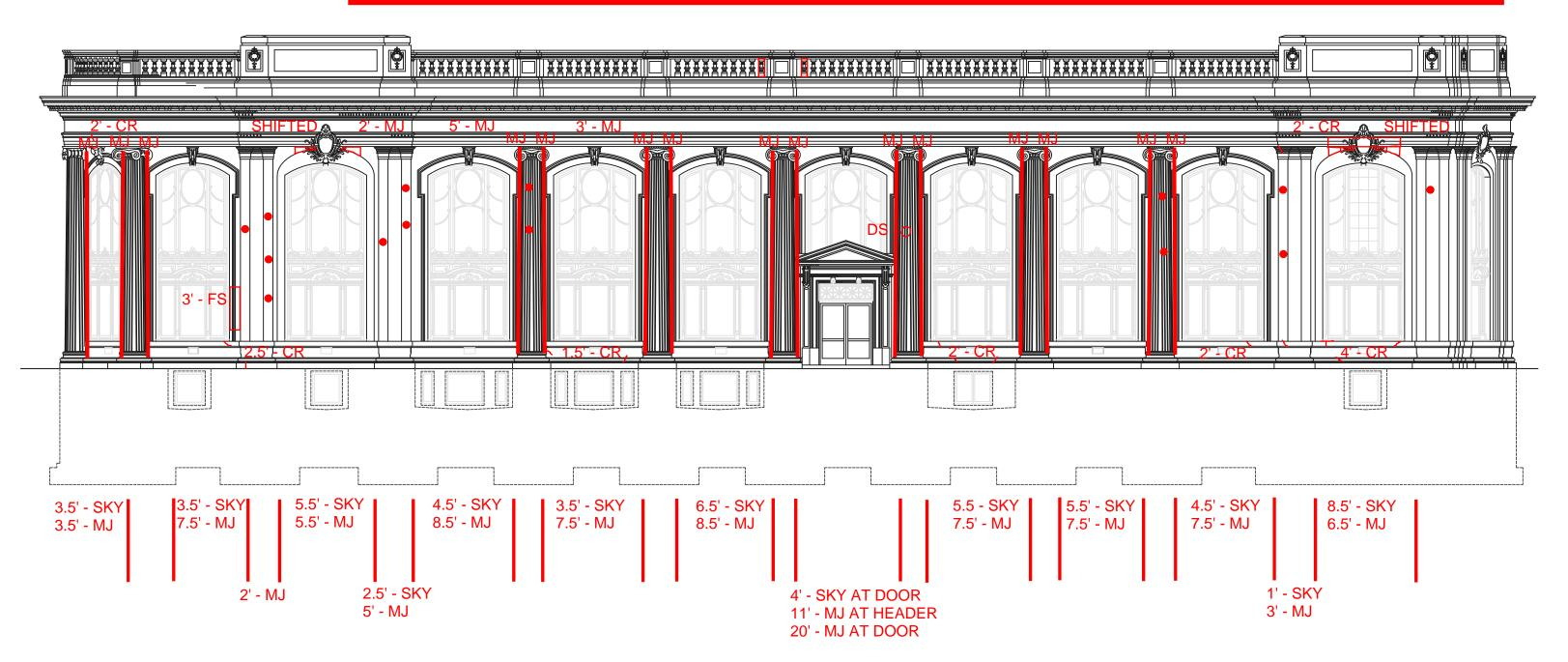
3rd Street Elevation (WEST)



DRAWING KEY :

FS = FLAT SPALL DS = DECORATIVE SPALL MJ = CRACKED MORTAR JOINT SKY = SKYWARD FACING JOINT CR = CRACK IN LIMESTONE • = ATTACHMENT LOCATION

Pere Marquette Park Elevation (EAST)

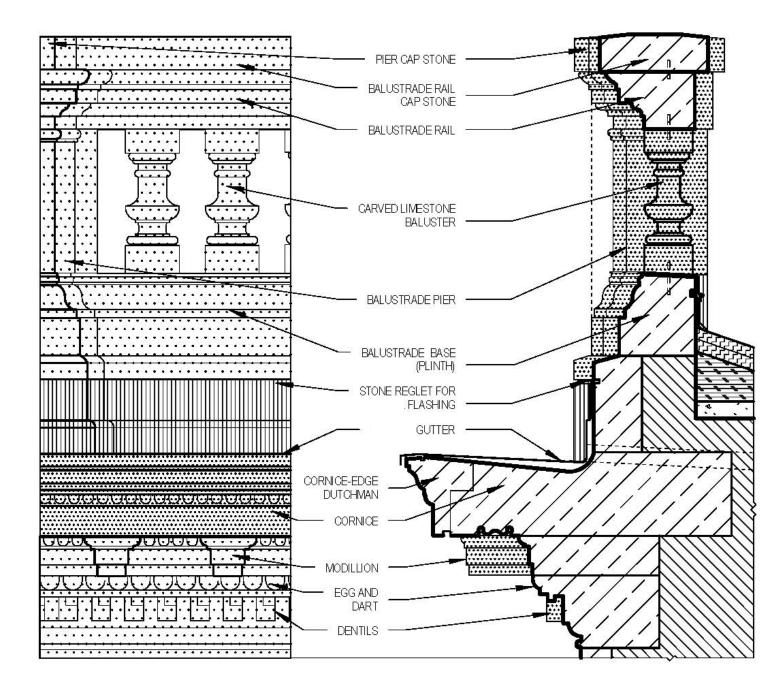


DRAWING KEY :

FS = FLAT SPALL DS = DECORATIVE SPALL MJ = CRACKED MORTAR JOINT SKY = SKYWARD FACING JOINT CR = CRACK IN LIMESTONE • = ATTACHMENT LOCATION

Glossary of Terms – Limestone Units

Inspired by the Petit Trianon (on the grounds of the Palace of Versaille in France) this building was designed by Architects Charles Kirchoff and Thomas Leslie Rose. The construction was completed in 1913. In 1973, the building was registered by National Park Service. The terminology of the classical façade units of carved and structural Indiana limestone is illustrated here.



nps.gov

National Park Service U.S. Department of the Interior

National Register of Historic Places

Current Record: 1 of 1 in NPS Digital Library



HOME
EURZ VH#
DGYDQFHG#VHDUFK#
GRZQORDG#FHQWHU#
DERXW#
VWDWXV#
KHOS#

Contact Us

Find A Park History & Culture Nature & Science Education & Interpretation



FULL RECORD DI SPLAY

Go back to: Title List | Revise Search

Iru#dgydqfhg#ylhz kj#lqvwdc#DjVu browser plugin1

- 1. Choose the option for Autoinstallation
- 2. takes about 20 seconds
- 3. About DjVu and plugin help

Begin DjVu install

Iru#dgydqfhg#ylhz lqj#lqvwda#DjVu browser plugin1

- 1. Choose the option for Autoinstallation
- 2. takes about 20 seconds
- 3. About DjVu and plugin help

Choose format: JPG | DjVu

JPG | DjVu

This record has not perform any performance.

¢

Milwaukee County Historical Center [Image]

Begin DjVu install

URL:	http://pdfhost.focus.nps.gov/docs/NRHP/Text/73000086.pdf Olgn#z log#shq#q#i#ghz #eurz vhu#z lggrz
URL:	http://pdfhost.focus.nps.gov/docs/NRHP/Photos/73000086.pdf Olgn#z la#rshq#q#i#phz #wrz vhu#z lggrz
Publisher:	National Park Service
Published:	03/14/1973
Access:	Public access
Restrictions :	All Rights Reserved
Format/Size:	Physical document with text, photos and map
Language:	eng: English
Note:	910 N. 3rd St.
Item No.:	73000086 NRIS (National Register Information System)
Subject:	EVENT
Subject:	ARCHITECTURE/ENGINEERING
Subject:	ARCHITECTURE
Subject:	COMMERCE
Subject:	RENAISSANCE
Subject:	BUILDING
Subject:	1900-1924
Keywords:	Kirchoff,Charles;Rose,Thomas Leslie;1911;1913

:6#

Place: WISCONSIN -- Milwaukee County -- Milwaukee

Record Number: 363862

Record Owner: National Register of Historic Places

Privacy Policy

Freedom of Information Act

Disclaimer

Accessibility

##Odvw#xsgdwhg=#3:249246#

http://nrhp.focus.nps.gov/natregsearchresult.do?fullresult=true&recordid=129