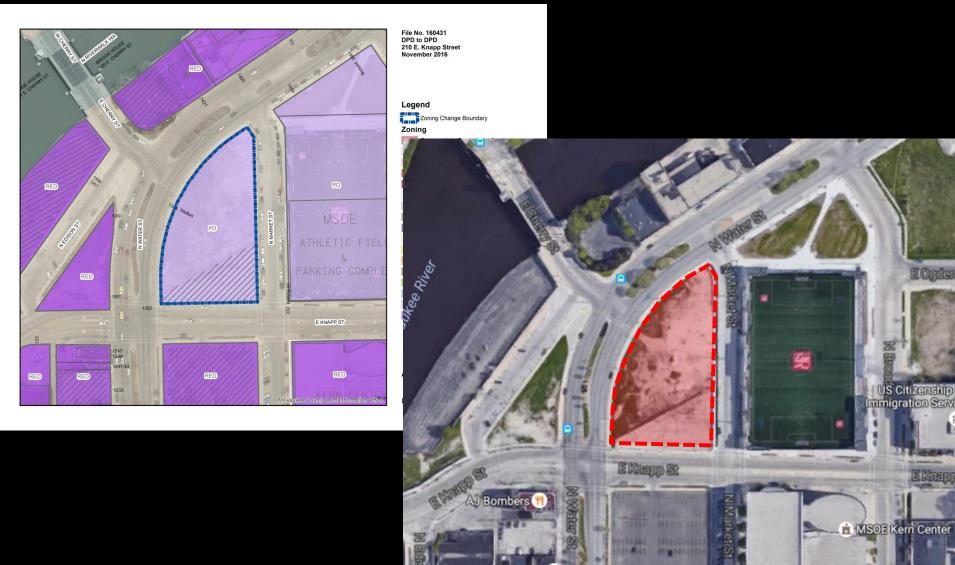
File No. 160431. A substitute ordinance relating to the change in zoning from Detailed Planned Development to Detailed Planned Development for development at 210 East Knapp Street, in the block bounded by East Knapp Street, North Market Street and North Water Street, in the 3<sup>rd</sup> Aldermanic District.



# File No. 160431. Site Context Photos.



View from East Cherry Street and North Water Street




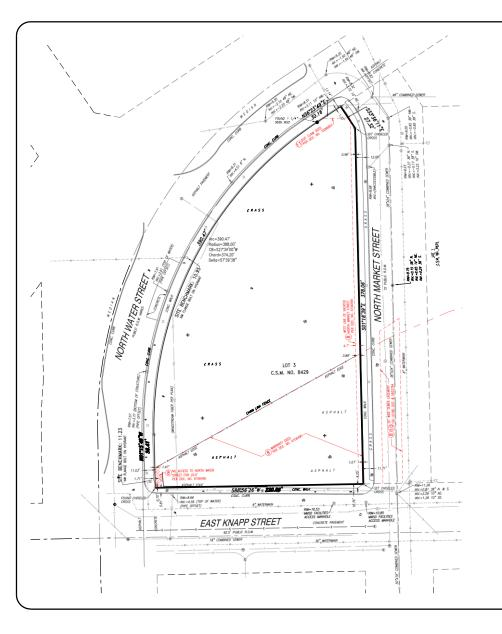
View from East Knapp Street and North Water Street





View from East Knapp Street and North Market Street





INDICATES FOUND 1" IRON PIPE	D TELEPHONE PEDESTAL
O INDICATES FOUND 1 INON PIPE	CABLE PEDESTAL
INDICATES FOUND CHISELED CROSS	E CONTROL BOX
SANITARY MANHOLE	E CONTROL BOX
<ul> <li>SANITARY CLEANOUT OR VENT</li> </ul>	TRAFFIC LIGHT
MUS. MANHOLE	OMMUNICATION MANHOLE
Q UNKNOWN MANHOLE	BOLLARD
<b>O STORM MANHOLE</b>	+ SOIL BORING/MONITORING W
INLET (ROUND)	WATER SURFACE
INLET (SQUARE)	WETLANDS FLAG
STORM SEWER END SECTION	MARSH
M GAS VALVE	ELAGPOLE
GAS METER	<ul> <li>PARKING METER</li> </ul>
WATER VALVE	- SIGN
V HYDRANT	έφ MAILBOX
WATER MANHOLE	<ul> <li>RAILROAD CROSSING SIGNAL</li> </ul>
WATER SERVICE CURB STOP	HANDICAP SPACE
L WELL HEAD	CONIFEROUS TREE
5 STAND PIPE	O DECIDUCUS TREE
O WALL INDICATOR VALVE	
+ POST INDICATOR VALVE	
X LIGHT POLE	WATERLINE
<ul> <li>SPOT/YARD LIGHT</li> </ul>	WARKED GAS WAR
Ø UTILITY POLE	
T GUY WIRE	
O ELECTRIC MANHOLE	OVERHEAD BRES
ELECTRIC PEDESTAL	WARKED TELEPHONE
ELECTRIC METER	WARKED CABLE TY LA
O TELEPHONE MANHOLE	

## VICINITY MAP





## ALTA/ACS LANM TITLE SURVE

SITE ADDRESS 210 East Knapp Street, City of Milwaukee, Milwaukee County, Wisconsin

LEGAL DESCRIPTION Lot 3G Central System and the second of the second se

 $\overline{\mathcal{A}}$ 

### BASIS OF BEARINGS

to the Wisconsin State Plane Coordinate System (South Zone), in which the South line of the SE Bearings are referenced 1 f4 bears \$88"58'45"W. TITLE COMMITMENT

is the university of the second effective date of December 05, 2014 which lists the following easements and/or restrictions from schedule B-II

2 & 3 visible evidence shown, if any.

1, 4, 5, 6, 7, 12 & 13 not surveyrelated.

8.Covenants, conditions and restrictions (but omitting any such covenant, condition or restriction based on race, color, religion, such handrag, familial tatus, or national origin, unless and only to the extern that stat covenant (a) is seempt under "Dayler 4. Section 3870 The United State Code" or (b) Healts to handrage but does not detected but does not detected but does not detected but does not detected but does not does not informed to the state of unless that covenant to. EUG4495, providing for no forfatture or reversion of their has and volution. Affects at but juscicous, phone.

9. Sights of the City of Milesakes and the Redevicement Authority of the City of Milesakes by reason of the fact that the subject promises are included in the Redevicement Authority of the City of Milesakes by reason of the fact that the subject promises are included in the Redevicement Authority and the City of Authority of the City of and the Redevicement Plan Authority of the City of Milesakes was recreated on August 11, 2004, and Economics No. BE17131, augustre with Redevicement Plan Autonomics No. 1 recorded Dctober 11, 2004, and Economics No. BE17131, augustre with Redevicement Plan Autonomics No. 1 recorded Dctober 11, 2004, and Economics No. Heart Plan Autonomics No. 1 recorded Reduct 21, 2004, and Economics No. 4 recorded May 12, 2011, and Economics No. 4 recorded May 12, 2011, and Economics No. Milliant for the Redevicement Rule Autonomics No. 9959805.

10.Easements and restrictions as shown on the plat of Certified Survey Map No. 8429, recorded on March 23, 2012, as Document No. 10097036. Affects site by location, shown.

11.Deed restriction contained in Quit Claim Deed recorded on March 23, 2012 as Document No. 10096851. Affects site by location, shown

PARKING SPACES

10097701, Affects site by location.

ting spaces marked on this site.

ELCOD NOTE According to the flood insurance rate map of the County of Milwaukee, Community Panel No. 55079C0091E, effective date of September 26, 2008, this site fails in Zone X (Areas determined to be outside the 0.2% annual chance floodolain)

## MUNICIPAL ZONING

Site is zoned: PD (Planned Development) Building Setback Requirements: Knapp Street - 6 feet (Site Plan) and Water & Market Streets - 0 feet (Site Plan) Maximum Building Height or Stories: no requirement noted

Parking Spaces Required: 173 required parking (Site Plan)

Per Zoning Compliance Report from Commercial Due Diligence Services.

LAND AREA The Land Area of the subject property is 67,735 square feet or 1.5550 acres.

## TABLE "A" ITEMS

11(b). Utility lines are shown from visible surface evidence, municipal plans and from plans and markings provided by Diggers Hotline, the One-call Utility Marking System (Wisconsin Statute 182.0175. This survey represents the underground utilities that participated with the request and were marked on the time of the survey. Additional utilities may exist, but were non-responsive to the request.

NOTES Site was snow covered at the time of the survey.

TO: Milwaukee River Partners I,LLC HFIV,LLC

First American Title Insurance Company


This is to certify that this map or plat and the survey on which it is based were made in accordance with the 2011 Minimum Sandard Detail Requirements for ALTA/ACSM Land Title Surveys, jointly established and adopted by ALTA and NSPS, and includes Items 1, 2, 3, 4, 6(a), 6(b), 7(a), 7(b), 7(c), 8, 9, 11(b) and 21 of Table A thereof. The field work was completed on February 20, 2013.


DullColut Date of Map: February 23, 2015 Date of Revision: March 9, 2015 Donald C. Chaput Professional Land Surveyor Registration Number S-1316 June 18,2015

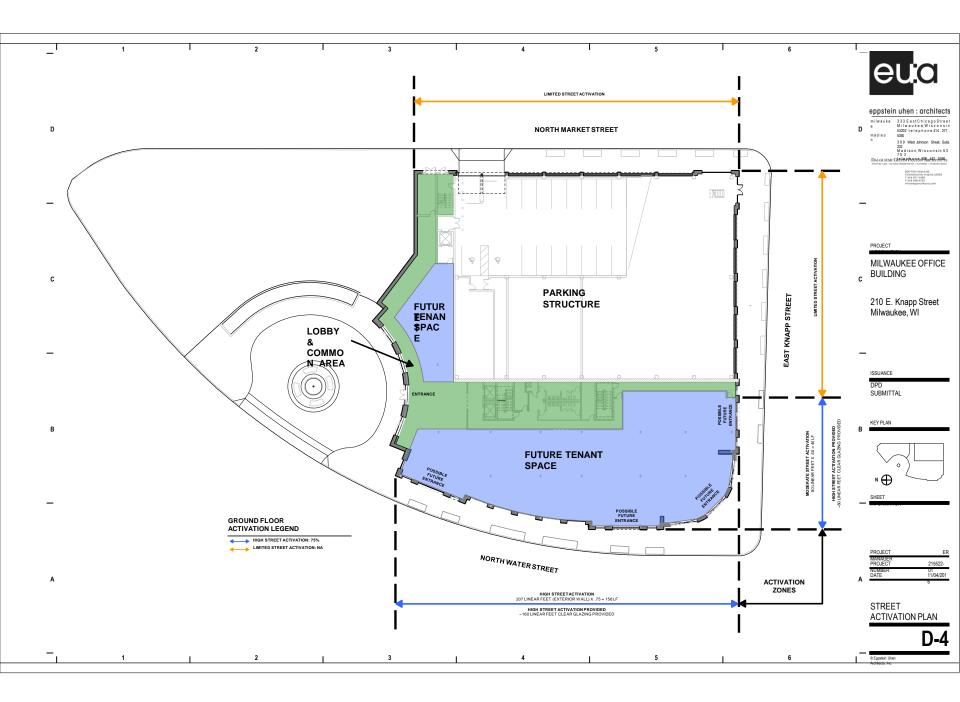
CHAPUT LAND SURVEYSUE

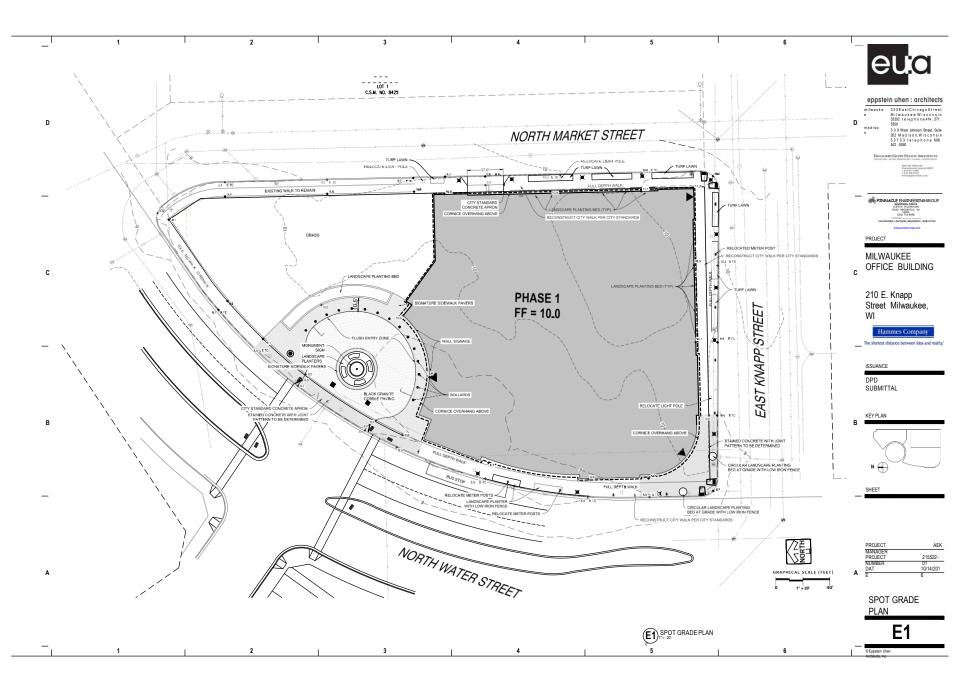
234 W. FLORIDA STREET MILWAUKEE, Drawing No. 1927-tjn 14-224-8068

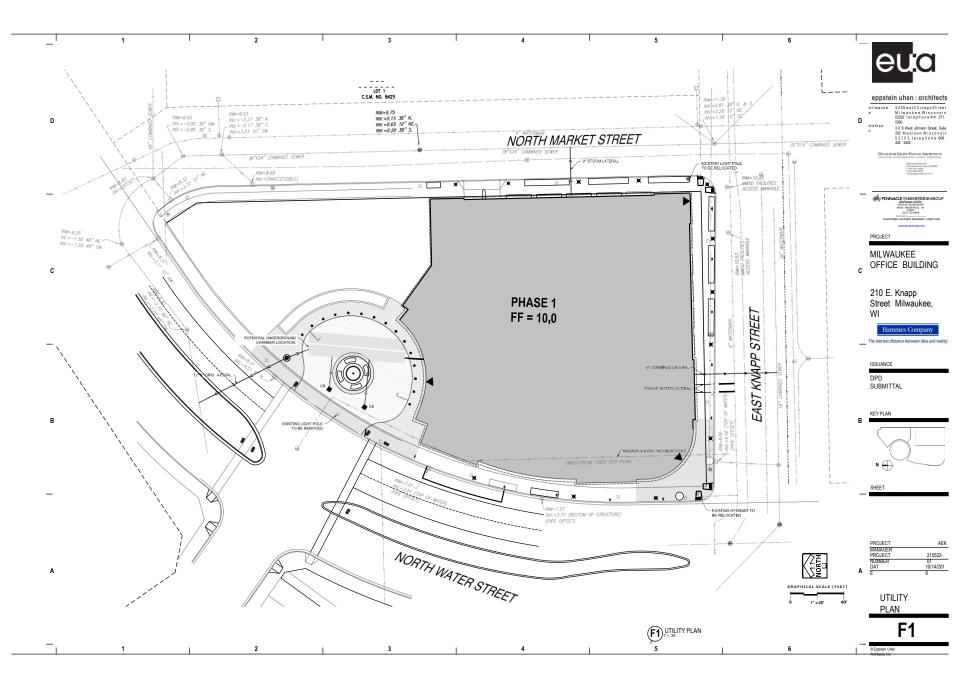


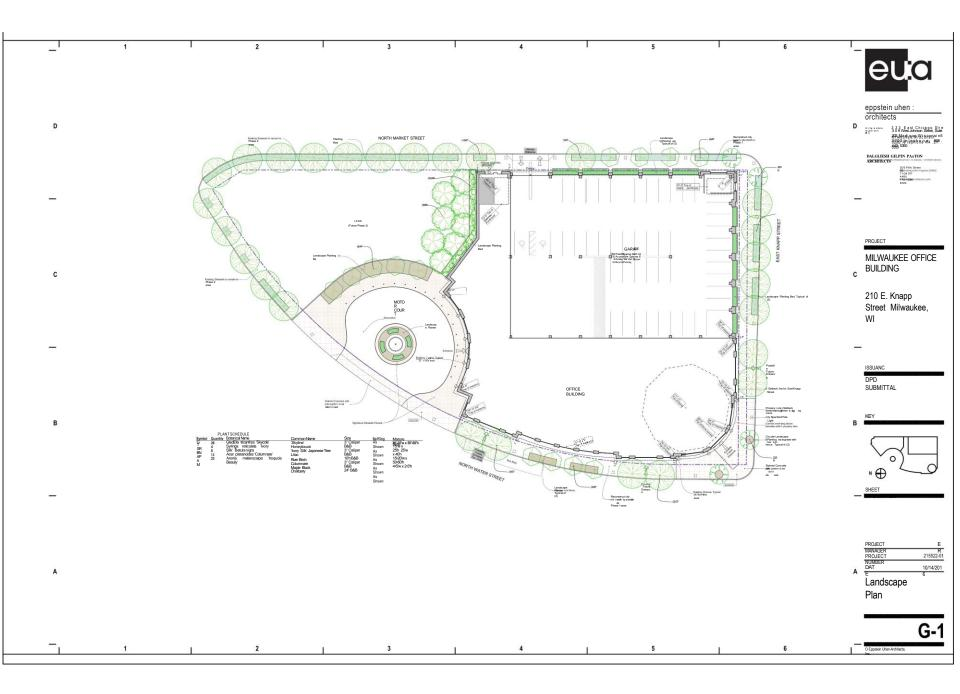


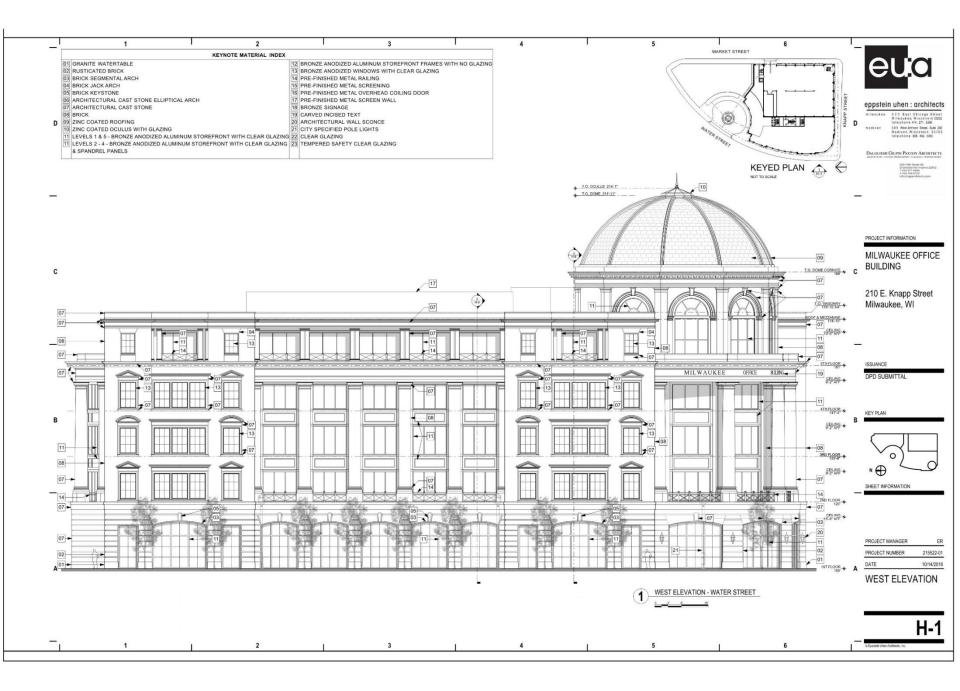


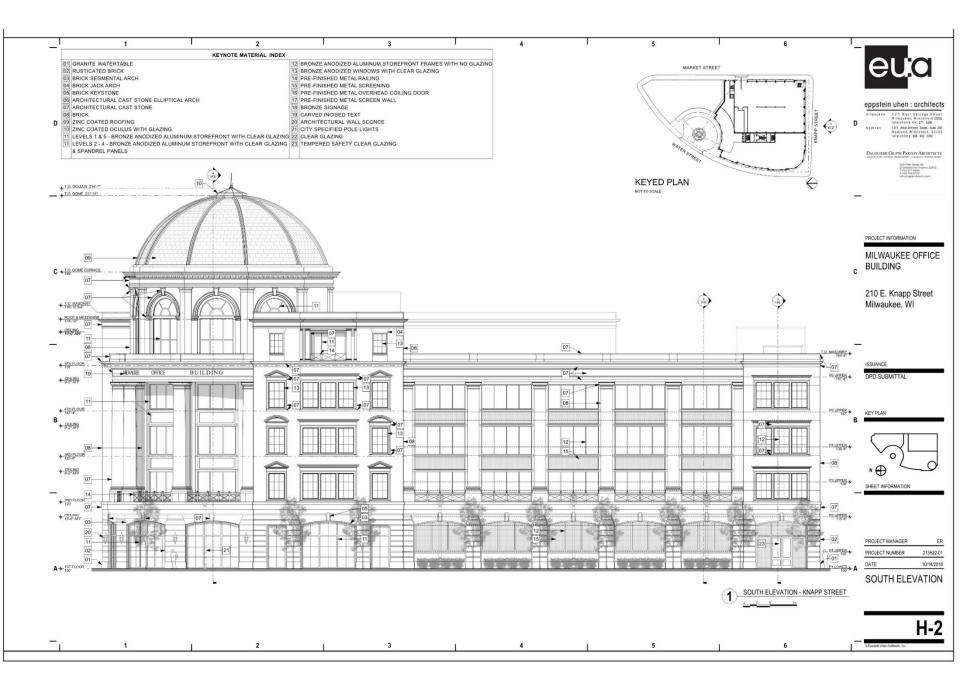


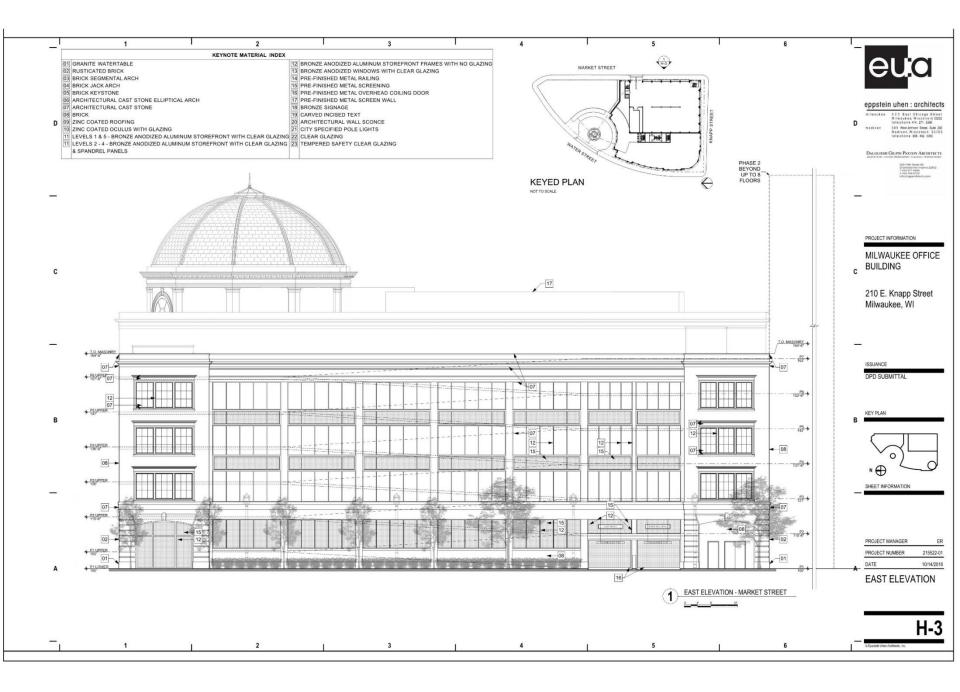


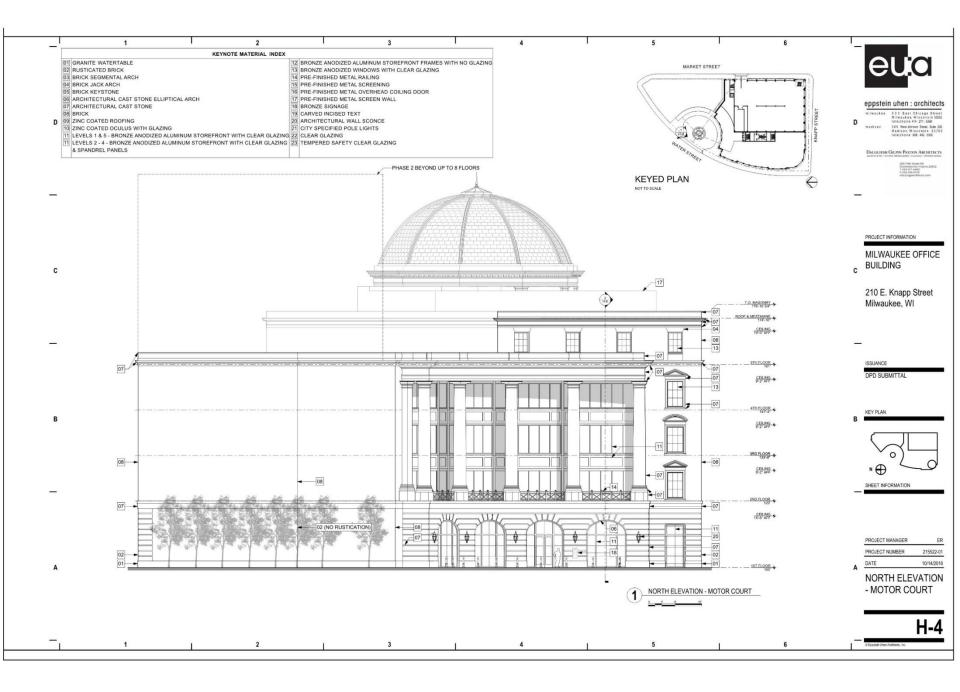


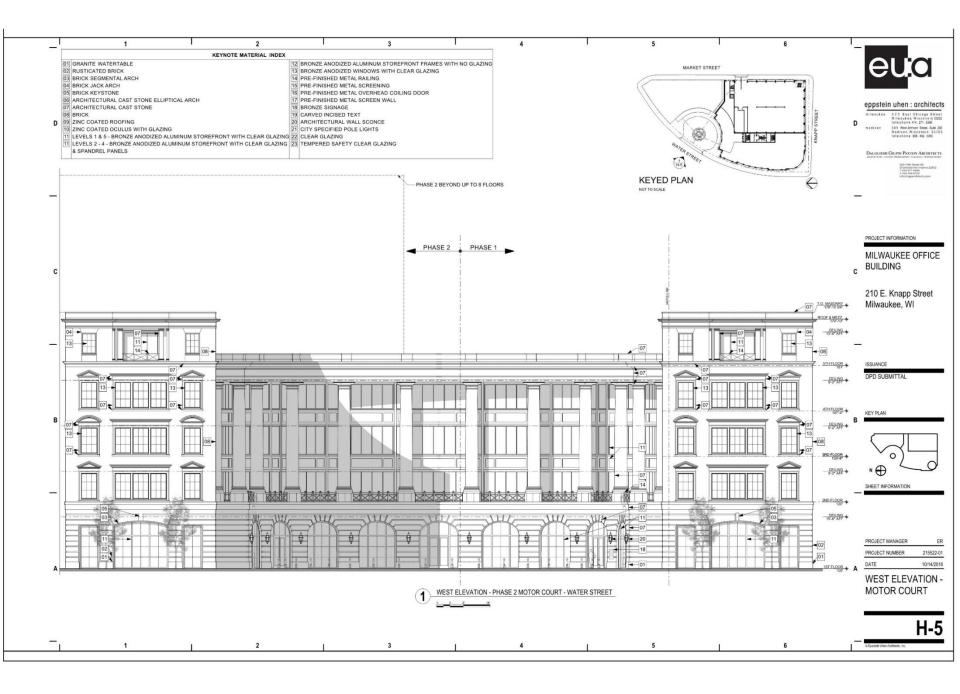


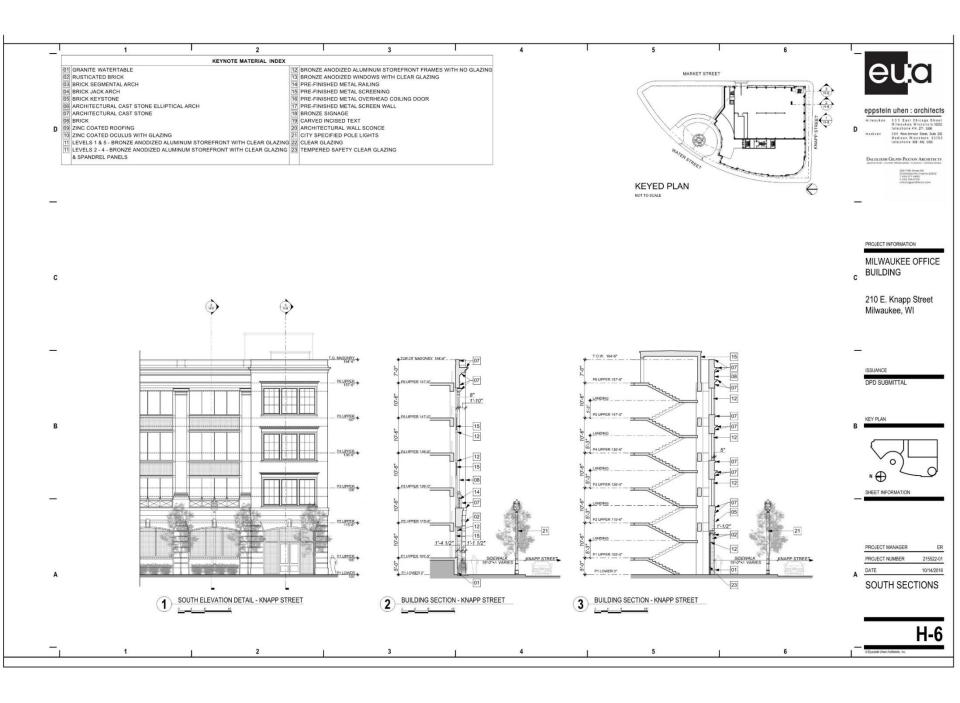


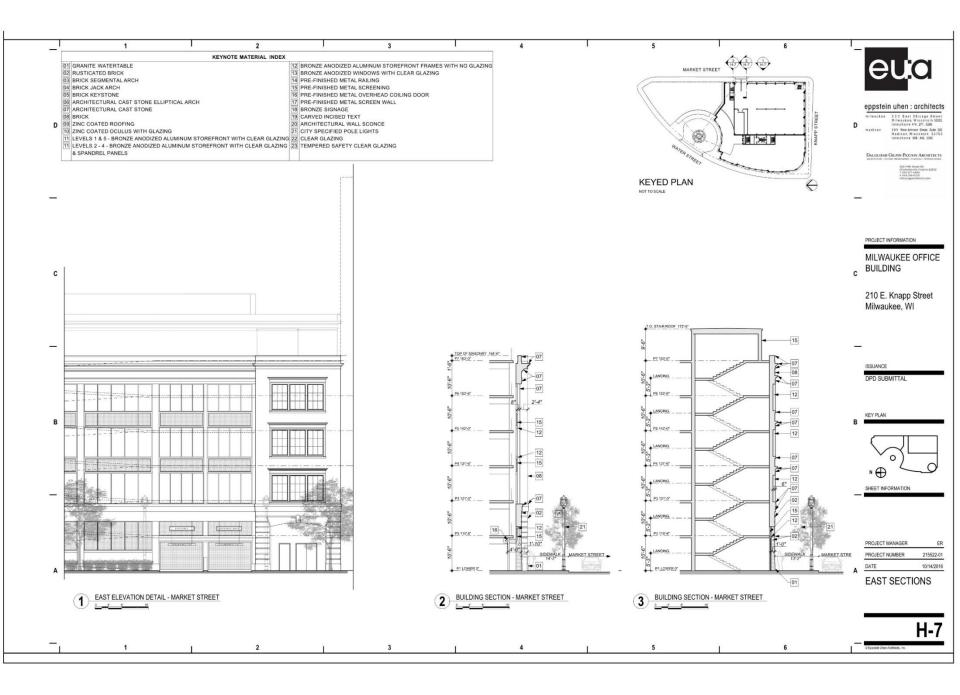


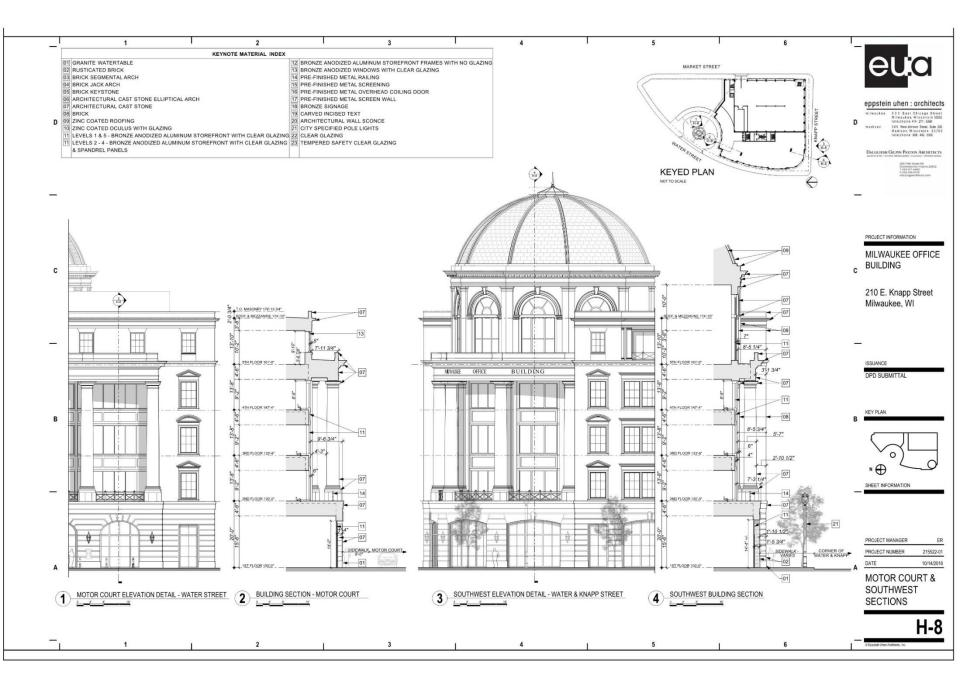


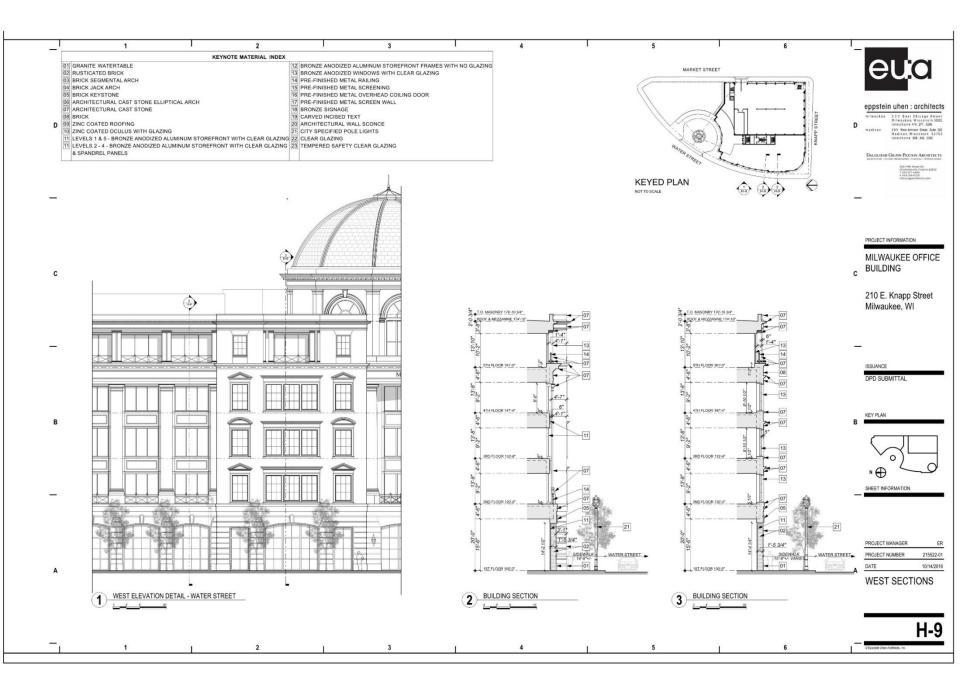


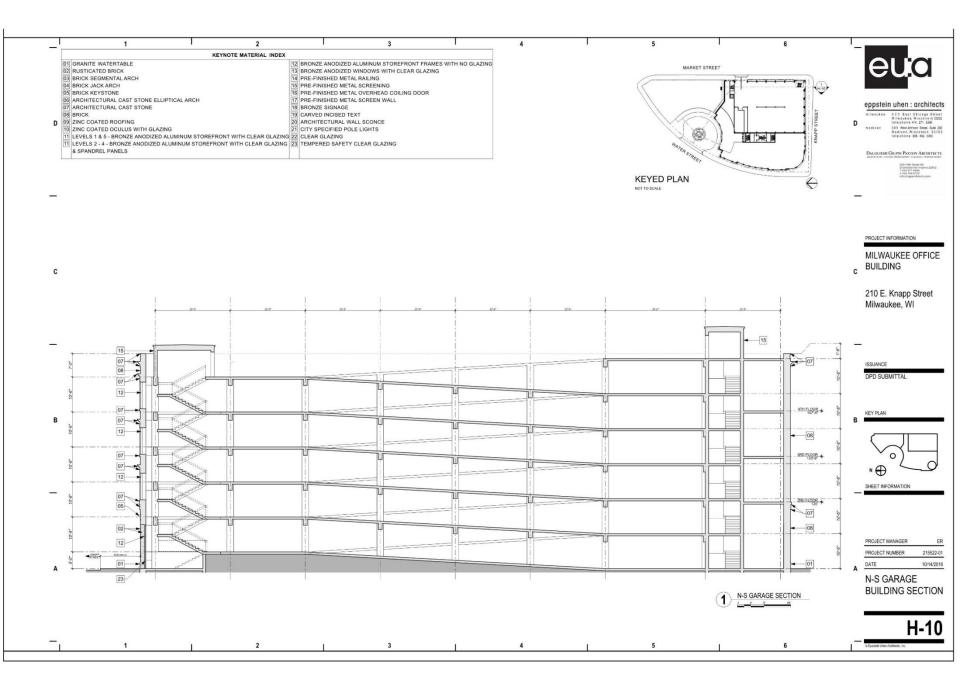












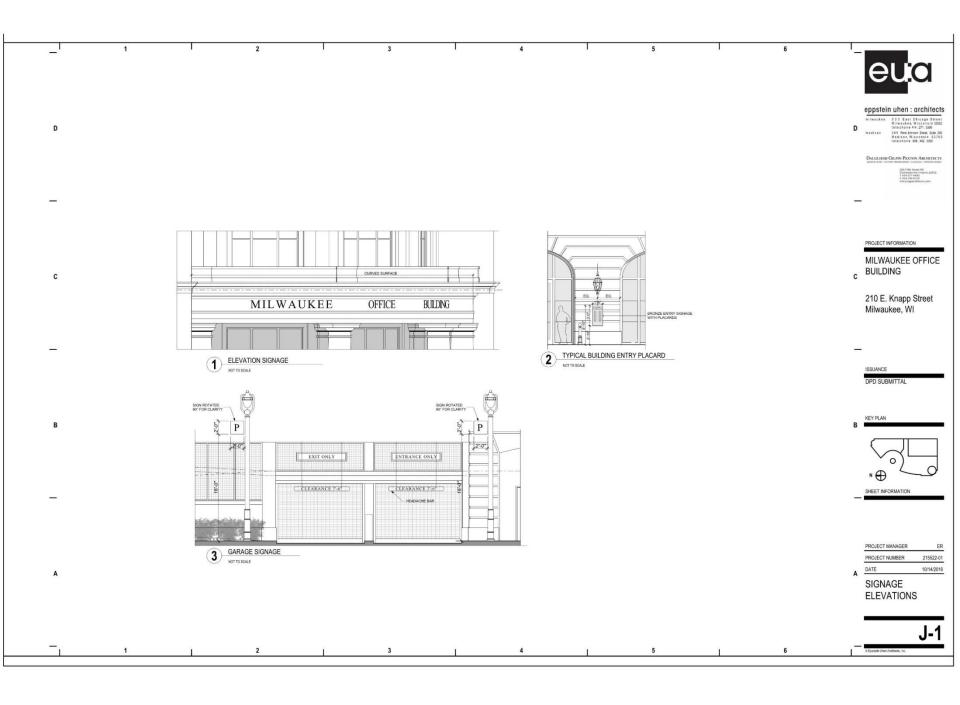















D

С

в

Α

1

2

