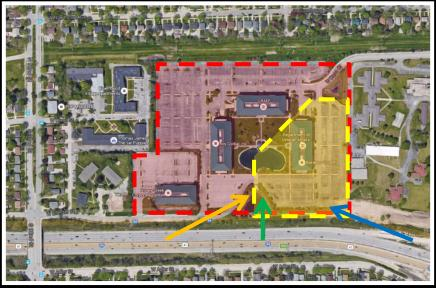
File No. 160471. Substitute resolution relating to a Minor Modification to the Detailed Planned Development known as Honey Creek Corporate Center, Phase II, for the addition of a project identification sign at 125 South 84th Street, located on the north side of Interstate 94, west of South 84th Street, in the 10th Aldermanic District.





File No. 160471. Site Context Photos.





View from Interstate 94, looking northwest (2015)



View from Interstate 94, looking north (2015)



View from Interstate 94, looking north (2013)


File No. 160471. Signage Location.








File No. 160471. Proposed Signage.



proposed location - approx. size & location



proposed location - approx. size & location



west

