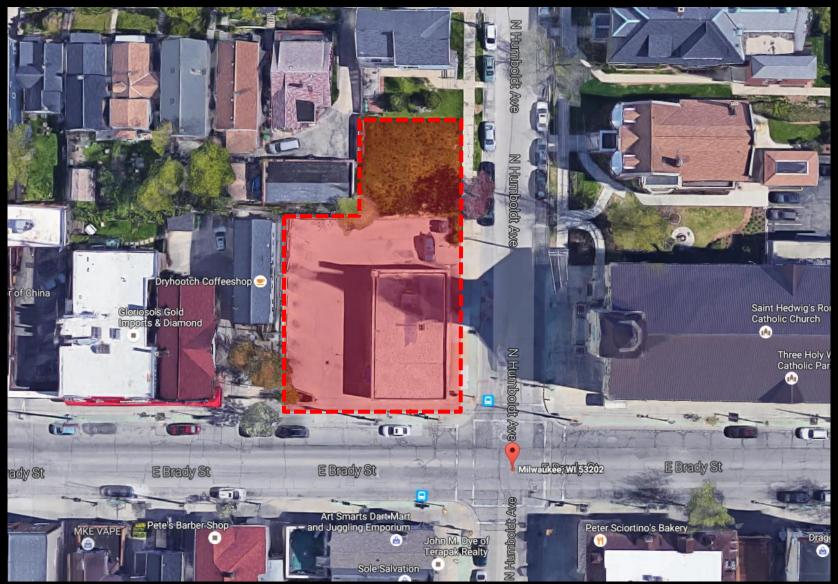
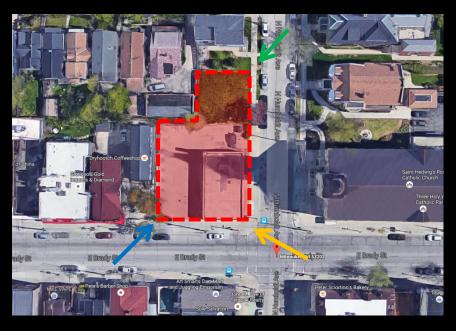
File No. 160465. Resolution relating to a Minor Modification to the Detailed Planned Development located at 1701 North Humboldt Avenue, on the northwest corner of East Brady Street and North Humboldt Avenue, in the 3rd Aldermanic District.




File No. 160465. Site Context Photos.



View from North Humboldt Ave. looking southwest



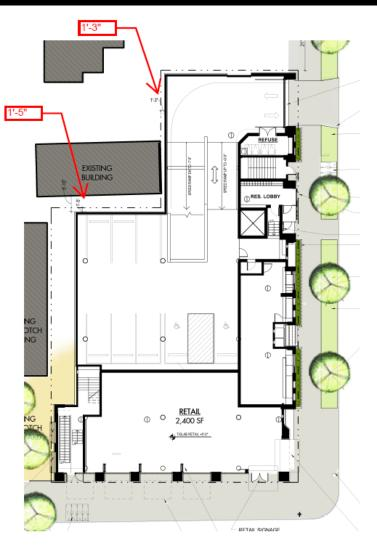


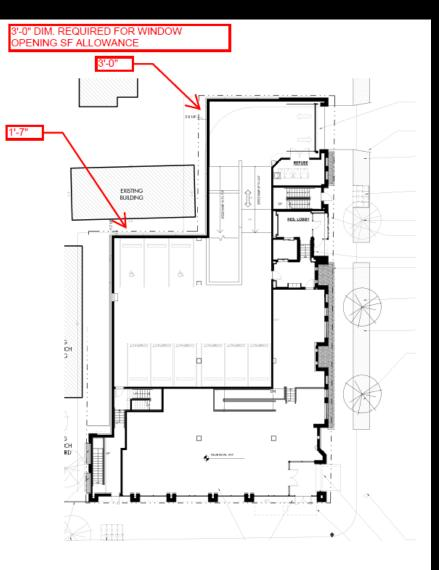
View from East Brady Street looking northeast



View from North Humboldt Ave. and East Brady

File No. 160465. Site plan side-by-side.

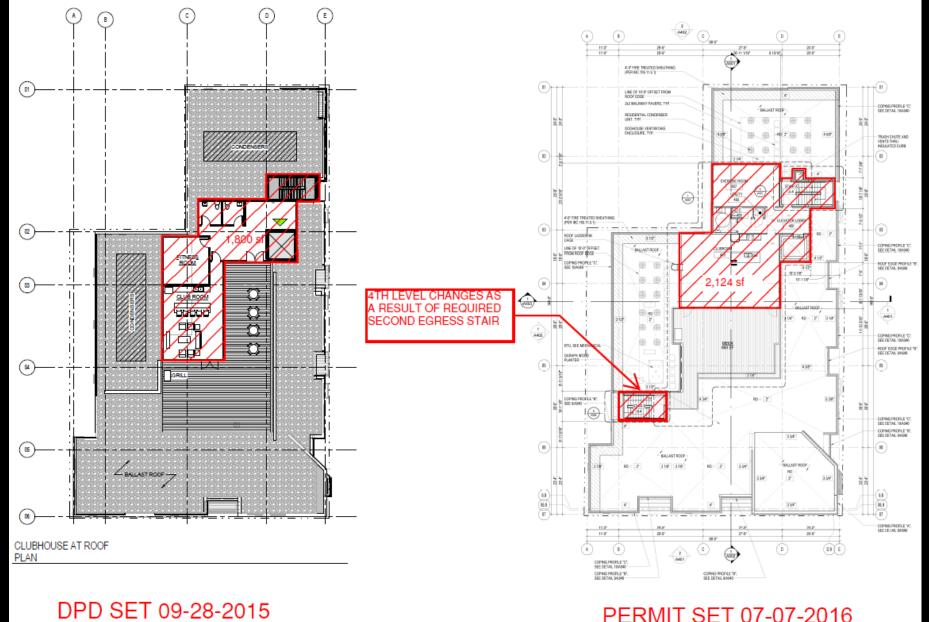




DPD SET 09-28-2015 & HPC 10-19-15

PERMIT SET 07-07-2016

File No. 160465. Roof plan side-by-side.



9 UDC 10 10 15

PERMIT SET 07-07-2016

File No. 160465. Side-by-side elevations – East (Humboldt Avenue).



Permit Set 07-07-16

File No. 160465. Side-by-side elevations - North.



File No. 160465. Side-by-side elevations – South (Brady Street).



File No. 160465. Side-by-side elevations - West.

