

Zoning, Neighborhoods & Development July 19, 2016



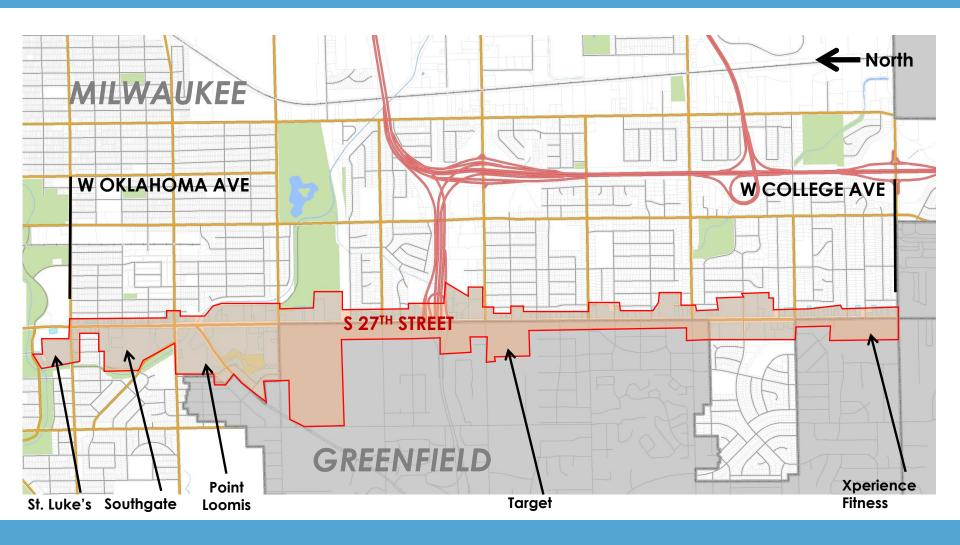
Department of City Development



Historic Route 41 Business Improvement District



City of Greenfield




Areas of Focus:

- Commercial occupancy
- Retail mix
- Building conditions
- Signage
- Road conditions
- Pedestrian conditions









South 27th Street | Planning Process

Expected Outcomes:

- Design charrette
- Final plan with recommendations
- Groundwork for continued action







Charrettes completed to-date:

- MLK Drive
- Bronzeville
- Riverworks
- LBWN & Clarke Square
- Lindsay Heights
- Near West Side







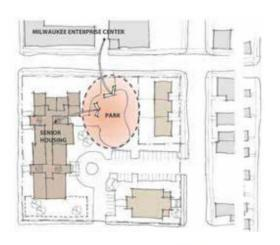
A design charrette:

- Looks at specific, catalytic sites
- Generates ideas and designs
- Can spur investment and redevelopment





Fifth Street School | MLK Charrette





Garfield School | Bronzeville Charrette



35[™] & National LBWN / Clarke Sq. Charrette







MKE Enterprise Center | MLK Charrette

Next Steps:

- Pre-charrette focus groups
- Charrette on Sep. 8 (tentatively)
- Continue information gathering for larger strategic action plan





