File No. 160120. A substitute ordinance relating to the change in zoning of 6 parkways, corridors and trails located in the City of Milwaukee from various zoning districts to Parks, in the 1st, 3rd, 5th, 6th, 9th and 15th Aldermanic Districts.

A – East Side Bike Trail.







File No. 160120. A – East Side Bike Trail



E Minth Ass

E Min

Tilt view facing southwest (intersection of Oakland & Thomas)



Tilt view facing east



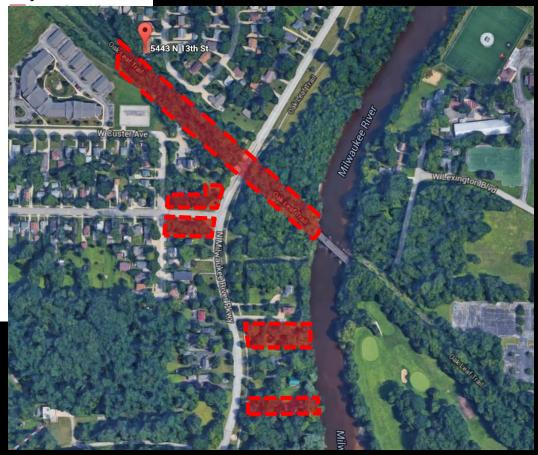
View from West North Avenue facing north

File No. 160120. B - Former UP Railroad Corridor and Milwaukee River Parkway; 5212, 5258, 5262, 5330, 5337, 5349 N. Milwaukee River PK, 5443 N. 13th St.

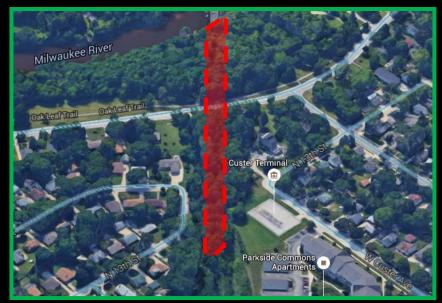


FN 160120 B
RS4 to PK (part of former UP Railroad Corridor and part of Milwaukee River Parkway)
July 2016


Legend
July Zoning Change Boundary



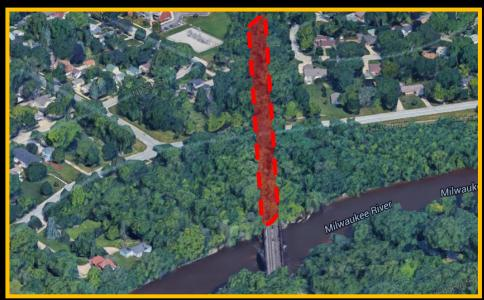
File No. 160120. B - Former UP Railroad Corridor and Milwaukee River Parkway



Tilt view facing southeast



Sad Single And Single



View from N. Milwaukee River Pkwy. facing north

Tilt facing northwest

File No. 160120. B - Former UP Railroad Corridor and Milwaukee River Parkway



5258 N. Milwaukee River Pkwy. facing east





5212 N. Milwaukee River Pkwy. facing east

Tilt facing west

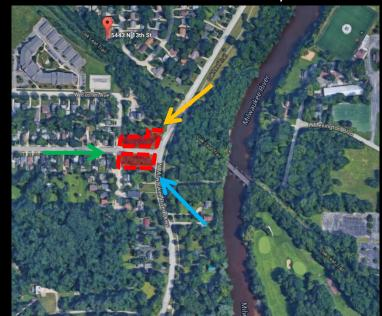
File No. 160120. B - Former UP Railroad Corridor and Milwaukee River Parkway



View from intersection of N. 13th and W. Lawn facing east




N. Milwaukee River Pkwy. facing northwest





N. Milwaukee River Pkwy. facing southwest


File No. 160120. C - Former UP Railroad Corridor. 198 E. Hampton Ave.



File No. 160120. C - Former UP Railroad Corridor. 198 E. Hampton Ave.



Tilt view facing southeast



View from E. Hampton Ave. facing northeast





View from E. Hampton Ave. facing northwest

File No. 160120. D - Johnsons Park. 2001 W. Garfield Av.

FN 160120 D RM4 to PK (part of Johnsons Park) July 2016

Legend





File No. 160120. D - Johnsons Park. 2001 W. Garfield Av.



View from N. 20th and W. Garfield Av. facing southwest





View from N. 21st and W. Garfield Av. facing southeast



Tilt view facing north

File No. 160120. E - Menomonee River Parkway. 12040 W. Appleton Av.



File No. 160120. E - Menomonee River Parkway. 12040 W. Appleton Av.




Tilt view facing southwest



View from West Appleton Avenue facing east





View from West Appleton Avenue facing north

File No. 160120. F - Milwaukee River Parkway. 2620 N. Humboldt BI; 1201 E. Center St.

Zoning Change Boundary

July 2016

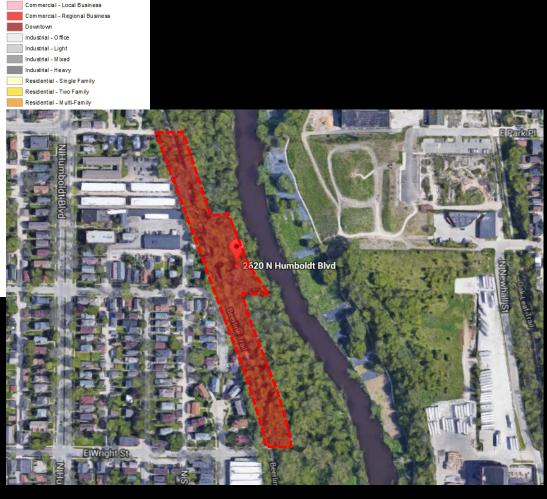
Legend

Zoning

RT4 to PK (part of Milwaukee River Parkway)

Commercial - Commercial Service Commercial - Neighborhood Shopping

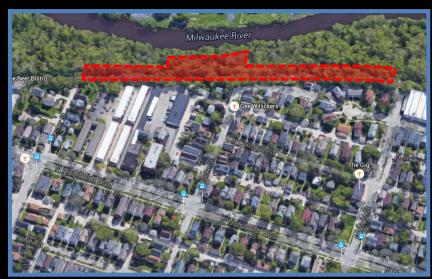




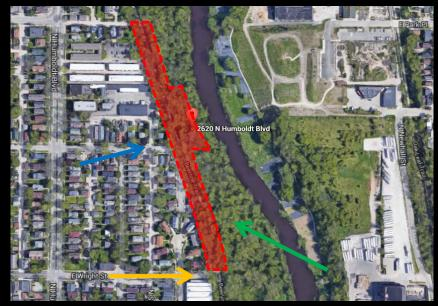
File No. 160120. F - Milwaukee River Parkway. 2620 N. Humboldt BI; 1201 E. Center St.



Tilt view facing northwest



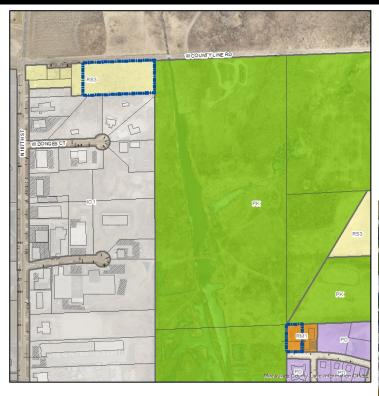
Tilt view facing northeast





View from East Wright Street facing East (Entrance to Beerline Trail)

File No. 160120. G - Little Menomonee River Parkway. 10401 W. County Line Rd.; 9722 W. Allyn St.



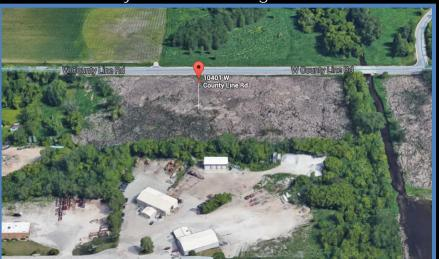




File No. 160120. G - Little Menomonee River Parkway. 10401 W. County Line Rd.; 9722 W. Allyn St.



View from northwest lot corner on County Line Road facing southeast



Tilt view of W. County Line Road facing North





Tilt view of West Allyn Street facing north