Block 7 Parking Structure



Zoning, Neighborhoods and Development Committee Meeting May 17, 2016





HNTB

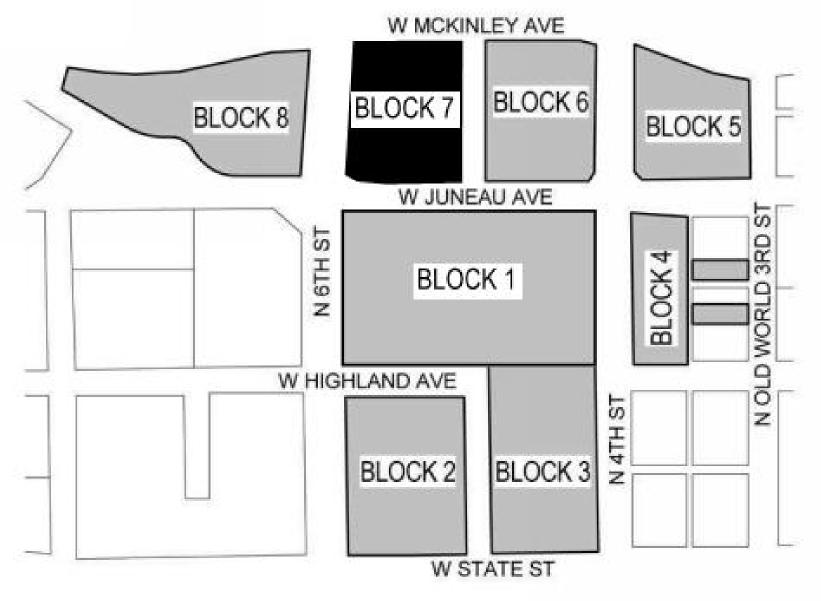


Site Location

- A. BMO HARRIS BRADLEY CENTER
- B. UW MILWAUKEE PANTHER ARENA
- C. PARKING GARAGE
- D. MILWAUKEE THEATER
- E. MILWAUKEE AREA TECHNICAL COLLEGE
- F. POLICE ADMINISTRATION BUILDING
- G. TRINITY LUTHERAN CHURCH
- H. ZILBER PARK/UWM SCHOOL OF PUBLIC HEALTH
- I. BOYS & GIRLS CLUB OF GREATER MILWAUKEE
- J. HAYMARKET SQUARE PARK
- K. DR. MARTIN LUTHER KING DR. / OLD WORLD THIRD ST.
- L. PERE MARQUETTE PARK M. TURNER HALL



Site Location



Site Plan



GREEF

Landscape Plan




6:2 33

Ground Floor




Second Floor



GREEF

Third Floor (Fourth, Fifth and Sixth are Similar)



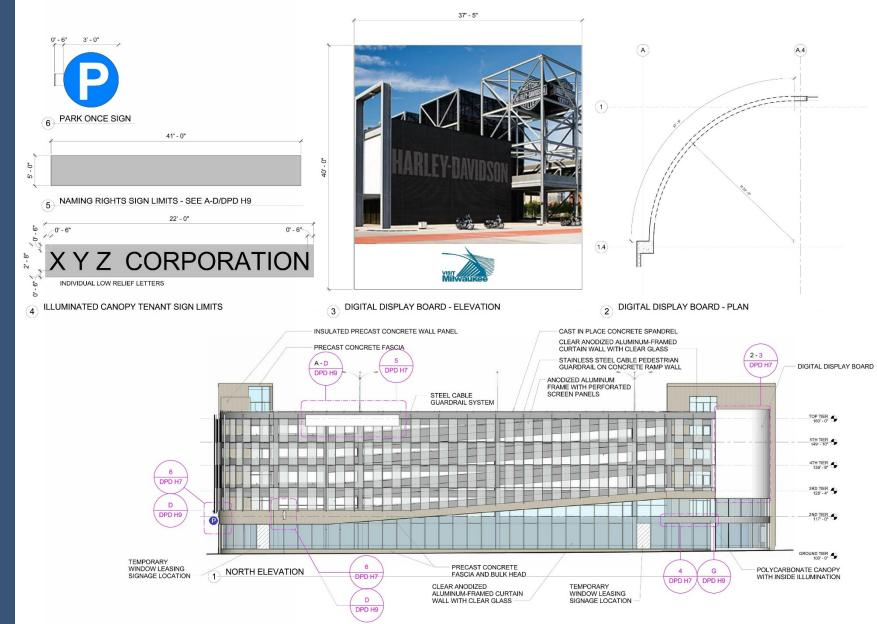
= = GR

6th and McKinley Perspective

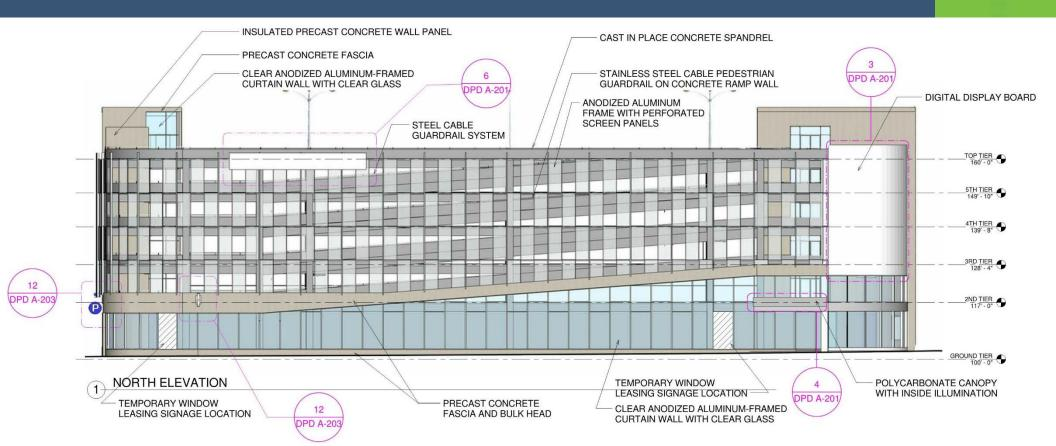




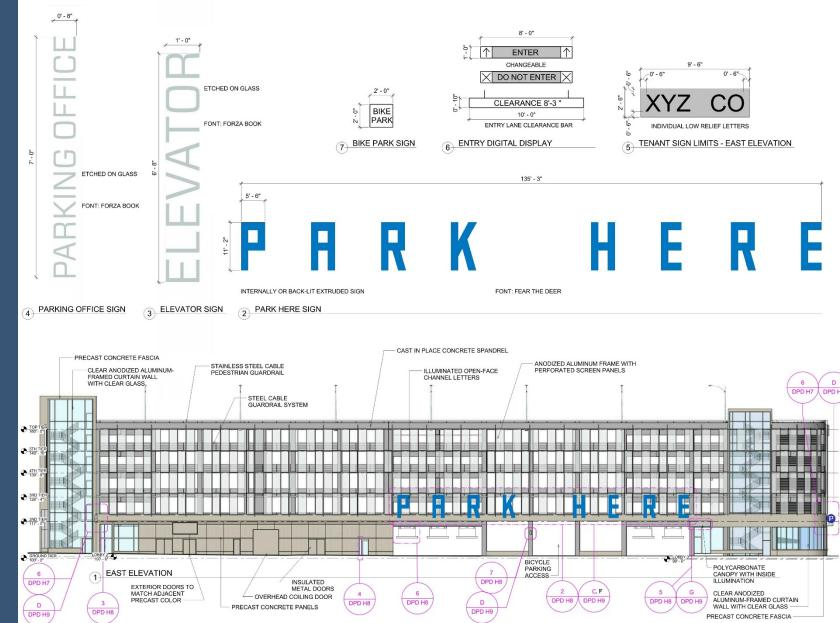
North Elevation



North Elevation

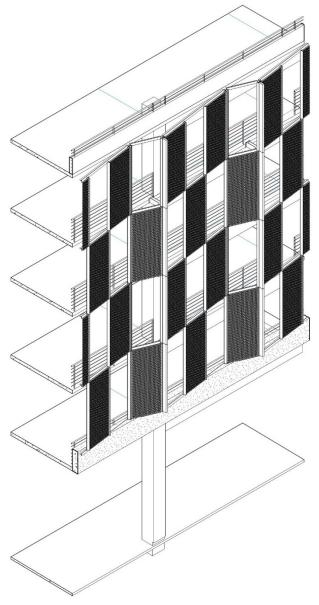


East Elevation

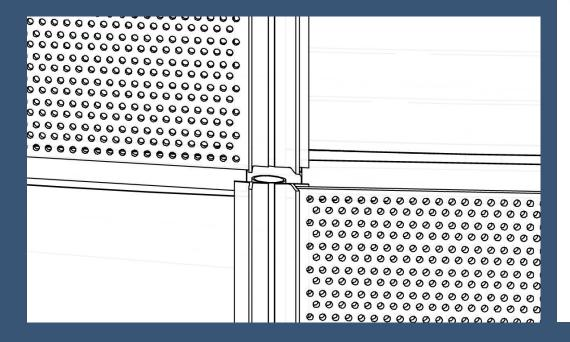



Metal Panel Assembly

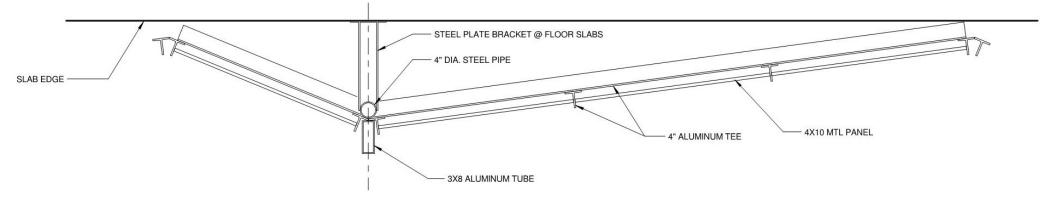




Metal Panel Assembly





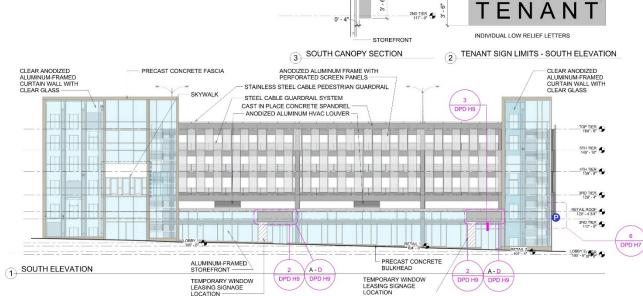


South Elevation

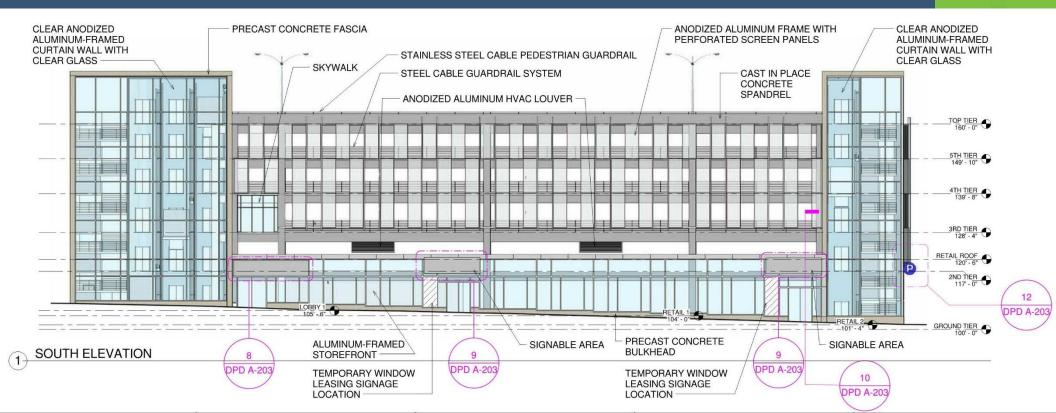


0' - 6"

SEE DETAILS WITH NUMERICAL DESIGNATIONS FOR MORE SPECIFIC PARAMETERS FOR INDIVIDUAL LOCATIONS



South Elevation



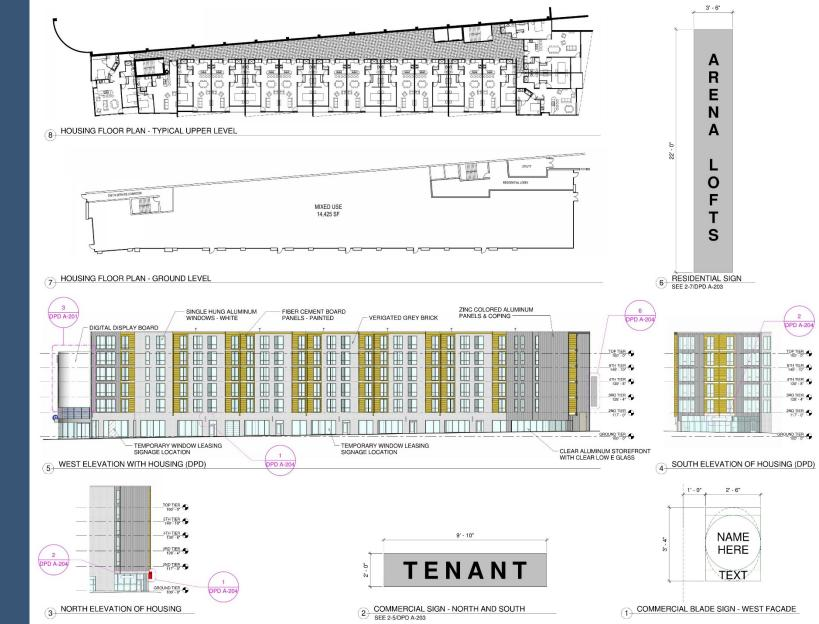
6th and McKinley



5th and McKinley

5th and Juneau

Future Housing Plan & Elevation







DPD A-204

WEST ELEVATION WITH HOUSING (DPD) 5-

H

H

3

DPD A-201

6th and McKinley w/ Future Housing

6th and Juneau w/ Future Housing