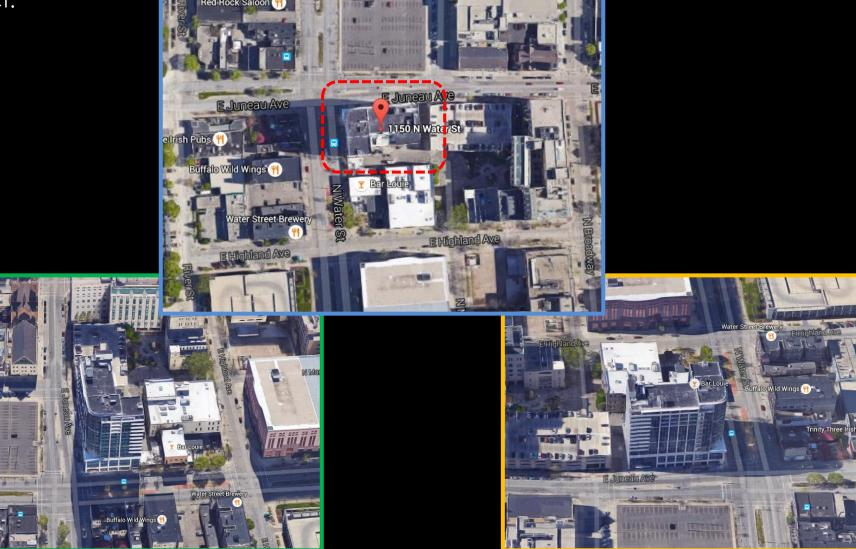

File No. 150334. Resolution relating to a minor modification to a Detailed Planned Development known as 1150 North Water Street for signage changes on land located on the east side of North Water Street, south of East Juneau Avenue, in the 4th Aldermanic District.



Aerial view, looking east

Aerial view, looking south

#### File No. 150334. Site Context Photos



View from East Juneau Avenue and North Water Street



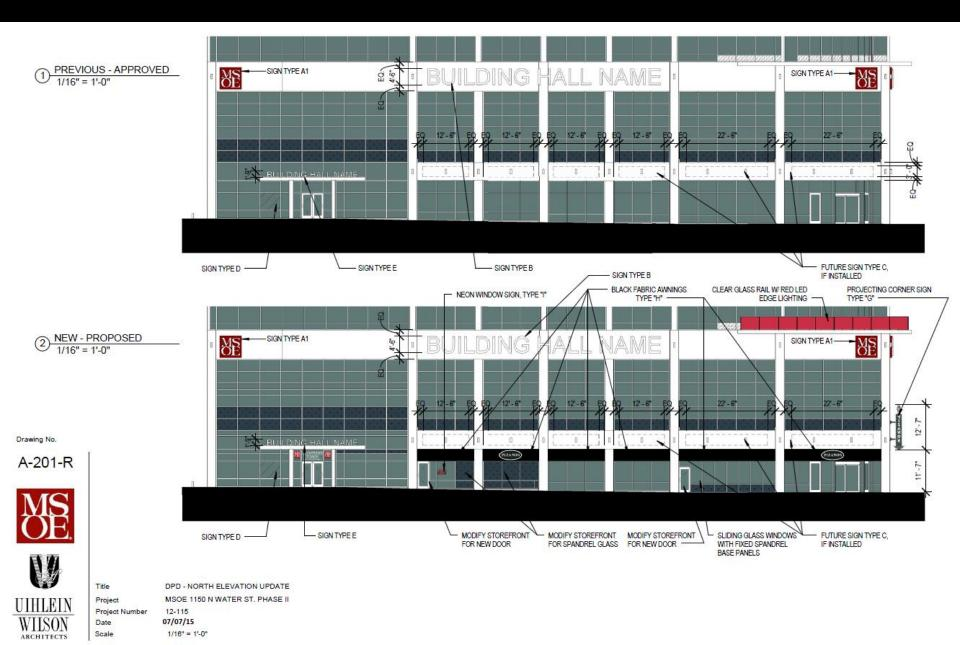
View from North Water Street, looking northeast



View from West Juneau Avenue, looking southwest



# File No. 150334. Signage – North (Juneau Avenue) Elevations.



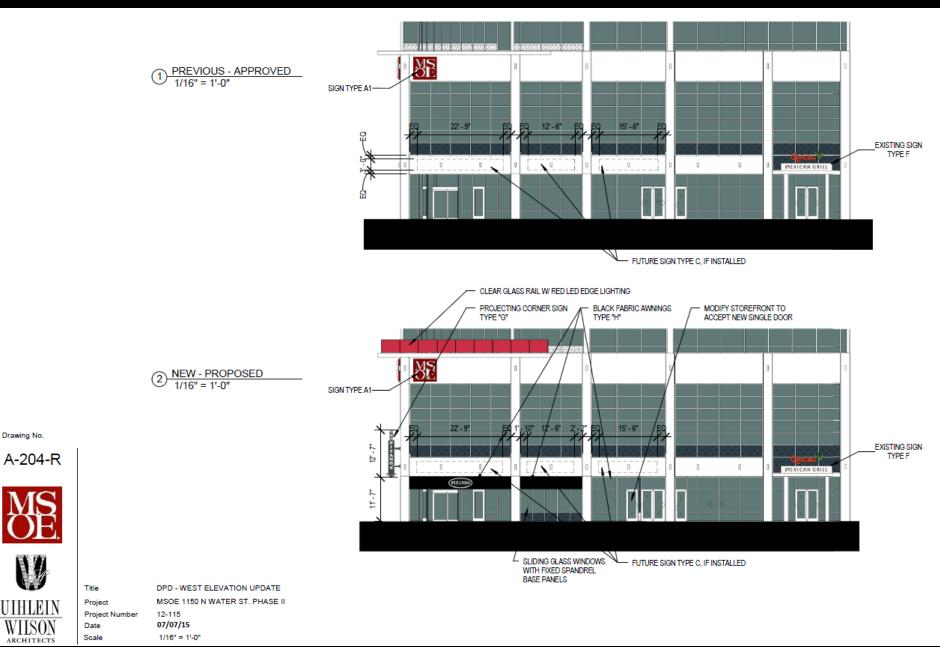
#### File No. 150334. Signage – West (Water Street) Elevations.

Drawing No.

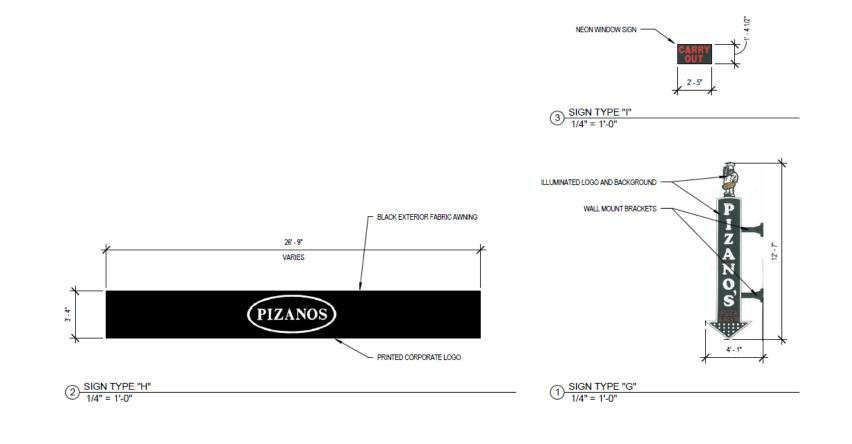
UIHLEIN

WIISON

ARCHITECTS



### File No. 150334. Signage.





Title

Project

Date

MSOE 1150 N WATER ST. PHASE II Project Number 12-115 07/07/15 UWA Drawn by

SIGNAGE TYPES


Scale 1/4" = 1'-0"



Drawing No.

A-301

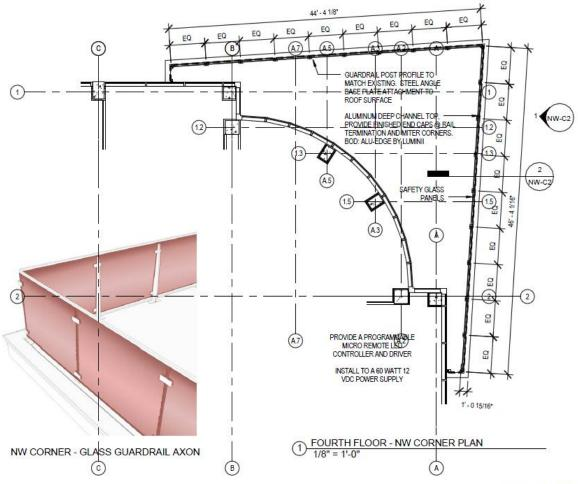
## File No. 150334. Signage.



NW CORNER - GLASS GUARDRAIL VIEW



EXAMPLE - SIMILAR IN BLUE





Drawing No.

NW-C1

UIHLEIN WILSON

ARCHITECTS

Title

Project

Date

Drawn by

MSOE 1150 N WATER ST. PHASE II Project Number 12-115 07/07/15 UWA

NW - CORNER GUARDRAIL

7/6/2015 11:32:59 AM