MENOMONEE 1 NALLEY

WE'RE NOT DONE YET!

Help us #PlanTheValley at PlanTheValley.org



Planning Team

Community Partners























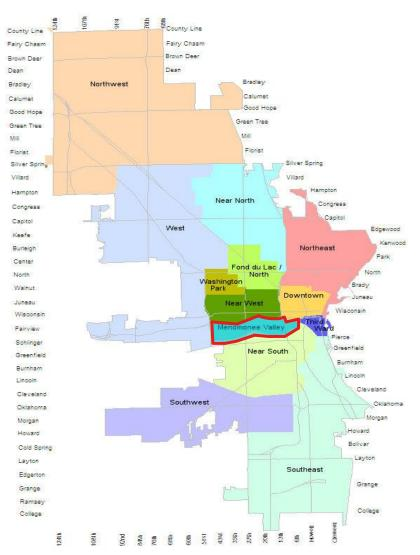
Planning Team

Consultant Team

- URS
- Bay Ridge Consulting
- Milwaukee Stat
- Urban Rubrics
- La Dallman Architects
- Zimmerman Architectural Studios
- Sigma Environmental
- EMCS

MENOMONEE 1 1 VALLEY 2.0

Planning Process



Market Study, Engineering, and Land Use Plan for the Menomonee Valley

Final Report Prepared for the Department of City Development City of Milwaukee



Co-Sponsors: Milwaukee Metropolitan Sewerage District Menomonee Valley Business Association

Lockwood Greene Consulting Fluor Daniel Consulting Trkla, Pettigrew, Allen & Payne, Inc. Edwards & Associates, Inc.

October 1998

MENOMONEE Schedule

Fall '13 Winter '13/'14 Spring '14 Summer '14 Fall '14 Winter '14/'15 Spring '15

Launch

Information Gathering

Public Workshops

Draft Plan Development


Public Reviews


Plan Revisions




Factory in the Garden

A multi-use industrial district in an attractive, sustainable setting










- 1. Industry in the Valley
- 2. Entertainment in the Valley
- 3. Greening the Valley
- 4. Connecting the Valley
- 5. Place making in the Valley

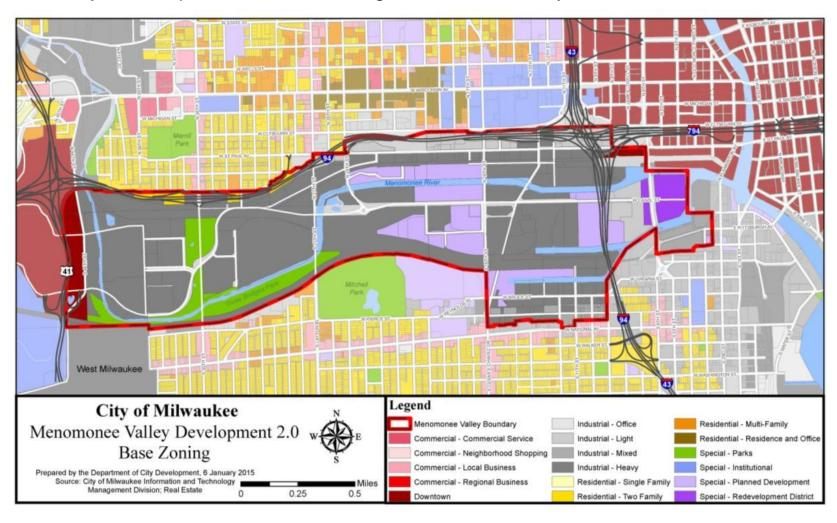
1. Industry in the Valley

Prioritize redeveloping remaining vacant parcels for light industrial uses.



1. Industry in the Valley

 Determine the effects of rezoning IH areas to lighter industrial zoning classifications in the Valley in anticipation of down zoning areas of the Valley from IH.



2. Entertainment in the Valley

• Support the existing Valley entertainment businesses.




2. Entertainment in the Valley

 Use the existing entertainment draws to complement manufacturers with a work-play corridor using "front-of-factory" retail or commercial uses related to product manufacturing



3. Greening the Valley

- Increase the amount of storm water run-off conveyed by green or passive infrastructure.
- Identify sites unsuitable for development for shared storm water runoff and parking facilities.








3. Greening the Valley

Increase the overall tree canopy coverage in the Valley.



4. Connecting the Valley

Expand riverwalks, and create new connections

















4. Connecting the Valley

Should exceptional circumstances arise, examine reconfiguring one or possibly more
of the Valley-spanning viaducts to improve greater access to the Valley floor.





5. Place making in the Valley









- East Valley Gateway FaB
- St. Paul Design Showroom Corridor
- Pierce & Bruce Industrial District
- I-94 Gateway
- Valley Connections

FaB District



St. Paul Design Showroom District









Pierce & Bruce Industrial District










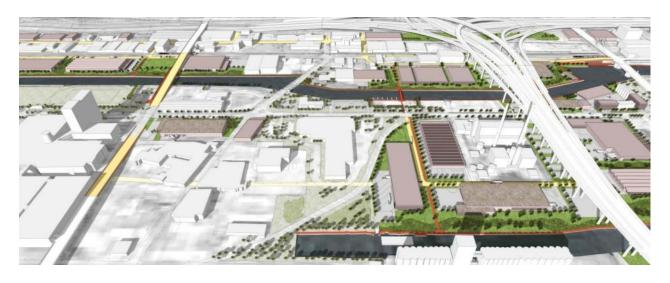
I-94 Gateway



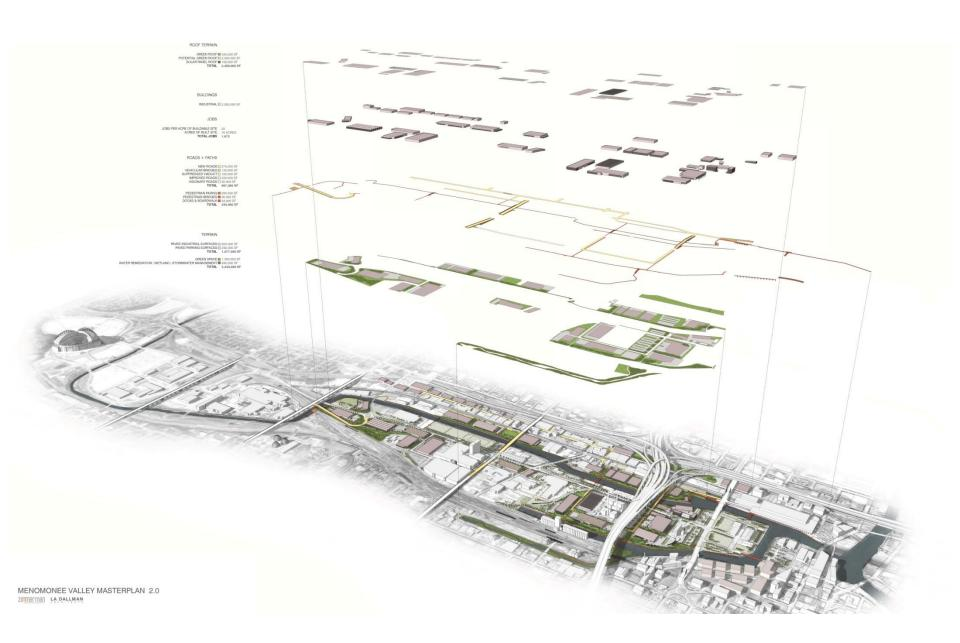




Valley Connections







Valley 2.0 Birdseye



Valley FaB



Valley Center



Valley Center













Valley Riverwalk

