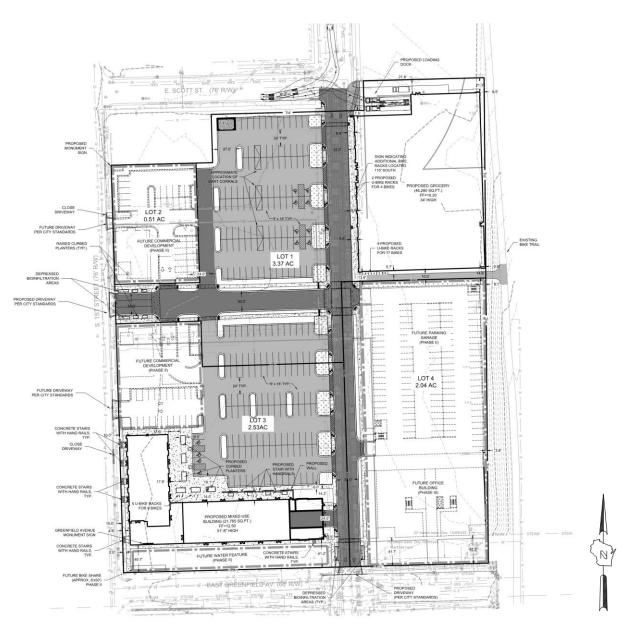


Vicinity Map – First and Greenfield



Site Plan







 \oplus

Phase I Site Plan



Phase II Site Plan



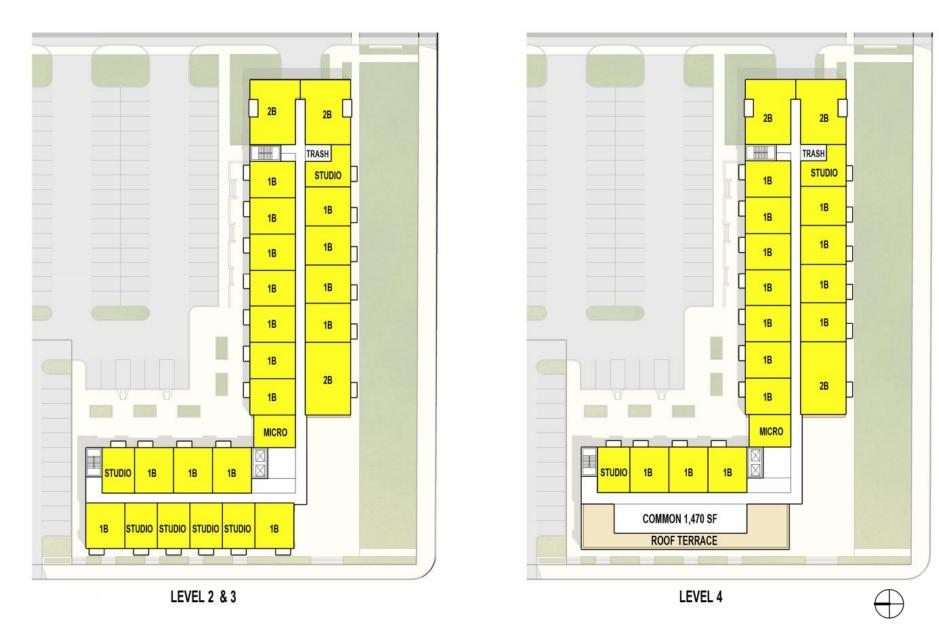
Phase III Site Plan





GROUND FLOOR

Mixed-Use Building Floor Plans



Mixed-Use Building Floor Plans





AERIAL FROM INTERSECTION OF GREENFIELD AVENUE & WATER STREET



VIEW FROM WATER STREET

Mixed-Use Building Perspectives



VIEW FROM INTERSECTION OF GREENFIELD AVENUE & WATER STREET



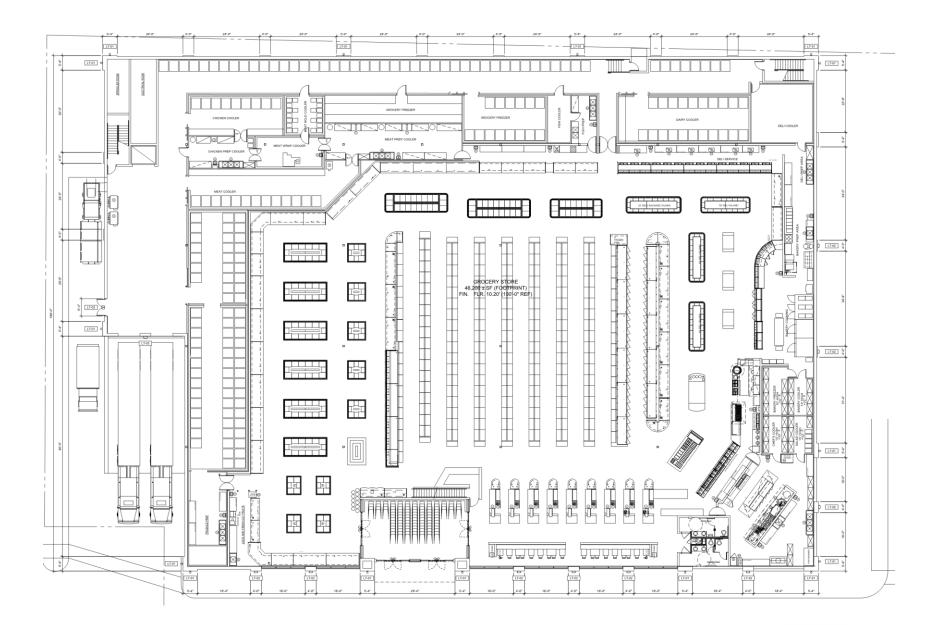
VIEW FROM NORTHEAST

Mixed-Use Building Perspectives



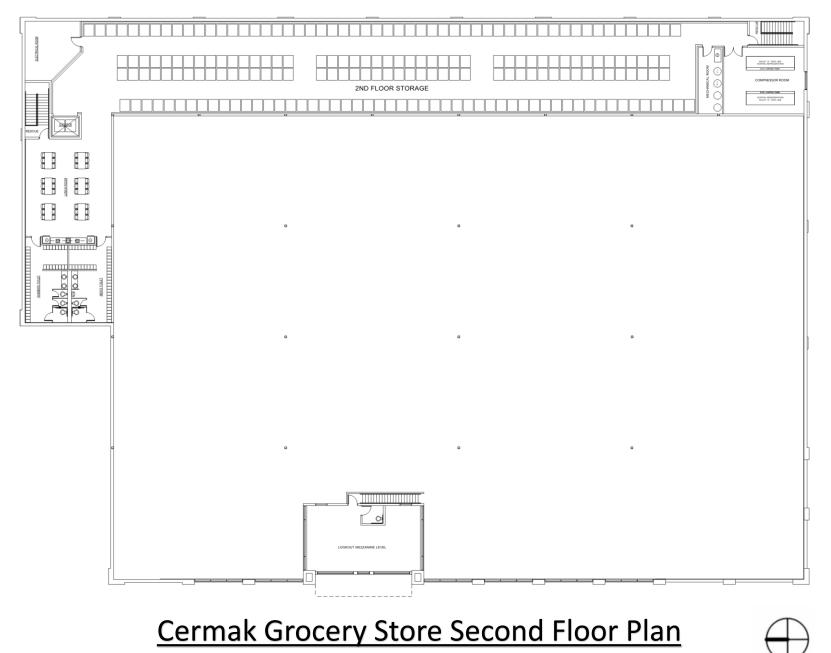


Mixed-Use Building Perspectives



Cermak Grocery Store First Floor Plan











SCALE: 3/32"= 1'-0

Cermak Grocery Store Building Elevations





Cermak Grocery Store Perspectives