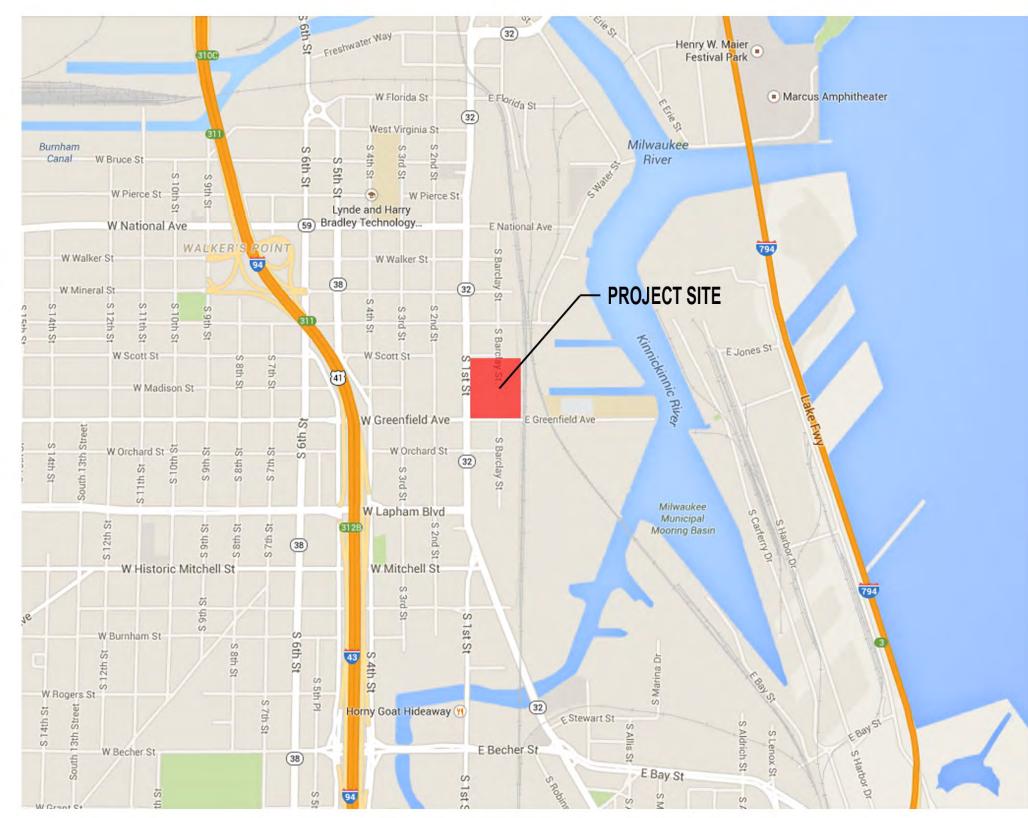


NI	n	E)	1	
N	וע	_/	•	

C001	Site Survey		
C100	Site Plan		
A001	Location Map		
A002	Architectural Site Plan Phase I		
A003	Architectural Site Plan Phase II		
A004	Architectural Site Plan Phase III		
A005	Phase I Parking Diagram		
A006	Phase II Parking Diagram		
A007	Phase III Parking Diagram		
A400	Site Photos		



FRESHWATER PLAZA 1ST & GREENFIELD





eppstein uhen: architects

milwaukee 3 3 3 East Chicago Street Milwaukee, Wisconsin 53202 tel 414 271 5350 fax 414 271 7794

2 2 2 West Washington Ave, Suite 650 Madison, Wisconsin 5 3 7 0 3 tel 608 442 5350 fax 608 442 6680

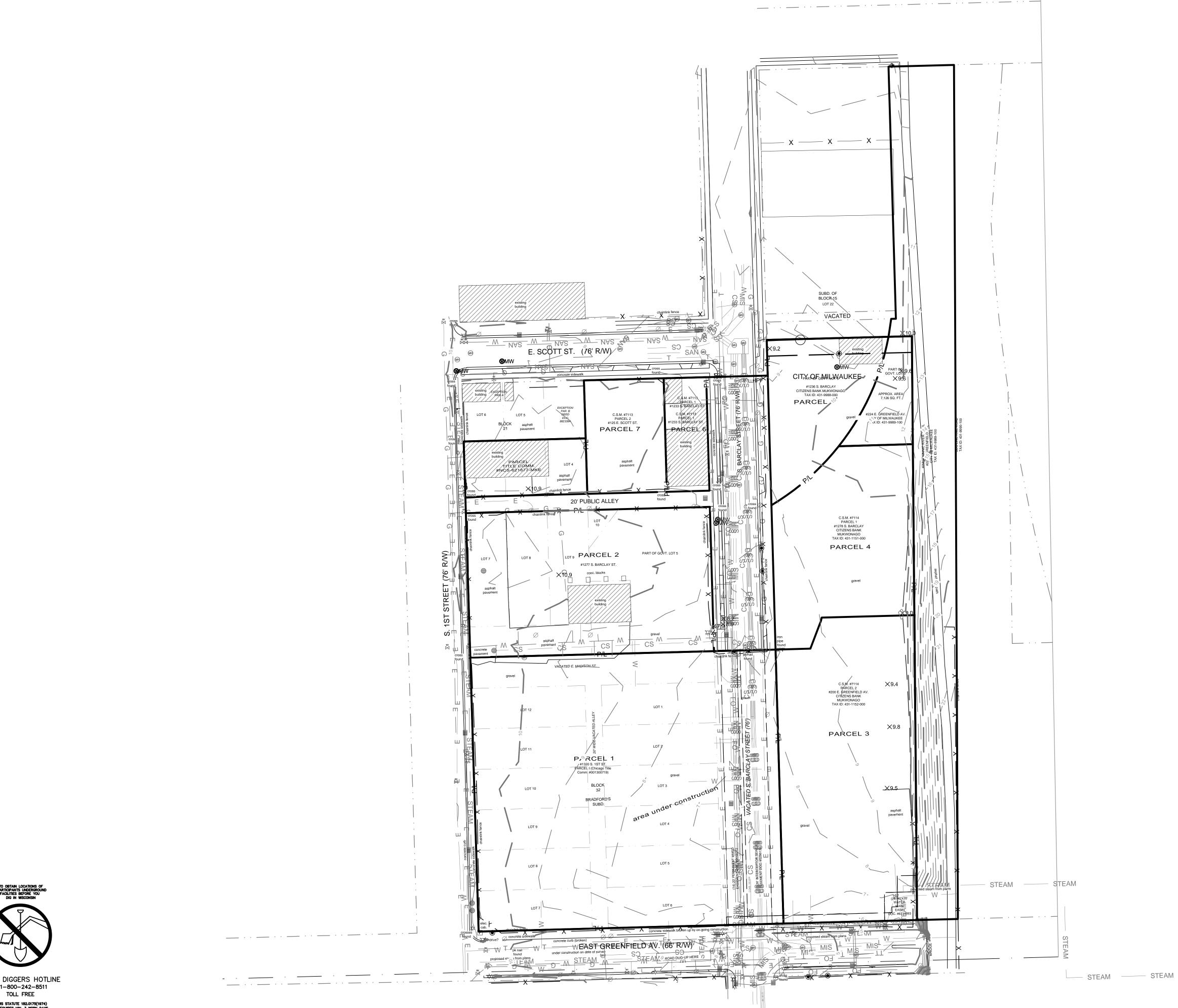


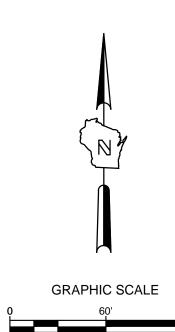




GPD SUBMITTAL FILE NUMBER: 141111

12/2/2014 PROJECT NUMBER: 113247-01





— SECTION 1/4 SECTION LINE P/L PROPERTY LINE — — — EASEMENT -x ----x ----x - CHAIN LINK FENCE TREE LINE OH — OVERHEAD UTILITY LINE E-----E ELECTRIC T TELEPHONE FO — FO — FIBER OPTIC CTV — CTV — CABLE TV SAN ———— SAN ———— SANITARY SEWER FM — FM — FORCE MAIN ST——ST—— STORM SEWER — W— WATER MAIN G — GAS EXISTING CONTOUR

IRON PIPE FOUND/SET

REBAR FOUND/SET

[™]PK PK NAIL FOUND/SET

DECIDUOUS TREE

CONIFEROUS TREE

SPIKE/NAIL

■ MONUMENT

BENCHMARK

→ SIGN

BUSH

• MANHOLE CATCH BASIN

CATCH BASIN (ROUND)

ROOF DRAIN X HYDRANT

₩ WATER VALVE ^{©V} GAS VALVE Ø UTILITY POLE GUY WIRE

GM GAS METER ■ ELECTRIC METER P UTILITY PEDESTAL

TRAFFIC SIGNAL LIGHT POLE

SOIL BORING

MONITORING WELL

GENERAL NOTES:

- 1. THE UNDERGROUND UTILITY INFORMATION SHOWN ON THIS DRAWING IS BASED ON FIELD LOCATIONS AND/OR RECORDS FURNISHED BY MUNICIPALITIES AND UTILITY COMPANIES. THE LOCATION AND ACCURACY OF WHICH CANNOT BE GUARANTEED. THERE MAY BE ADDITIONAL UNDERGROUND UTILITY INSTALLATIONS WITHIN THE PROJECT AREA THAT ARE NOT SHOWN.
- 2. VERIFY ACTUAL LOCATIONS AND INVERTS IN THE FIELD. ANY POTENTIAL ERRORS, OMISSIONS, OR DISCREPANCIES SHALL BE BROUGHT TO THE ATTENTION OF THE ENGINEER PRIOR TO PROCEEDING WITH CONSTRUCTION.
- 3. DRAWING IS BASED ON FIELD SURVEY COMPLETED BY THE SIGMA GROUP ON OCTOBER 15, 2013.
- 4. THE VERTICAL DATUM FOR THE PROJECT SURVEY IS CITY OF MILWAUKEE DATUM. THE BENCHMARK FOR THE PROJECT SURVEY IS THE CITY STANDARD BENCHMARK 503 AT S. BARCLAY & E. WASHINGTON ST. AT ELEVATION=8.574

INCOME. www.thesigmagroup.com 1300 West Canal Street Milwaukee, WI 53233 Phone: 414-643-4200 Fax: 414-643-4210

> & GREENFIELD JKEE, WISCONSIN 1ST MILWAU

FILE NUMBER: 141111

NO. REVISION DATE BY

DRAWING NO. C001-SURVEY.dwg

DATE: 12/2/2014

DRAWN BY: VMS

PROJECT NO: 14160

APPROVED BY:

CHECKED BY:

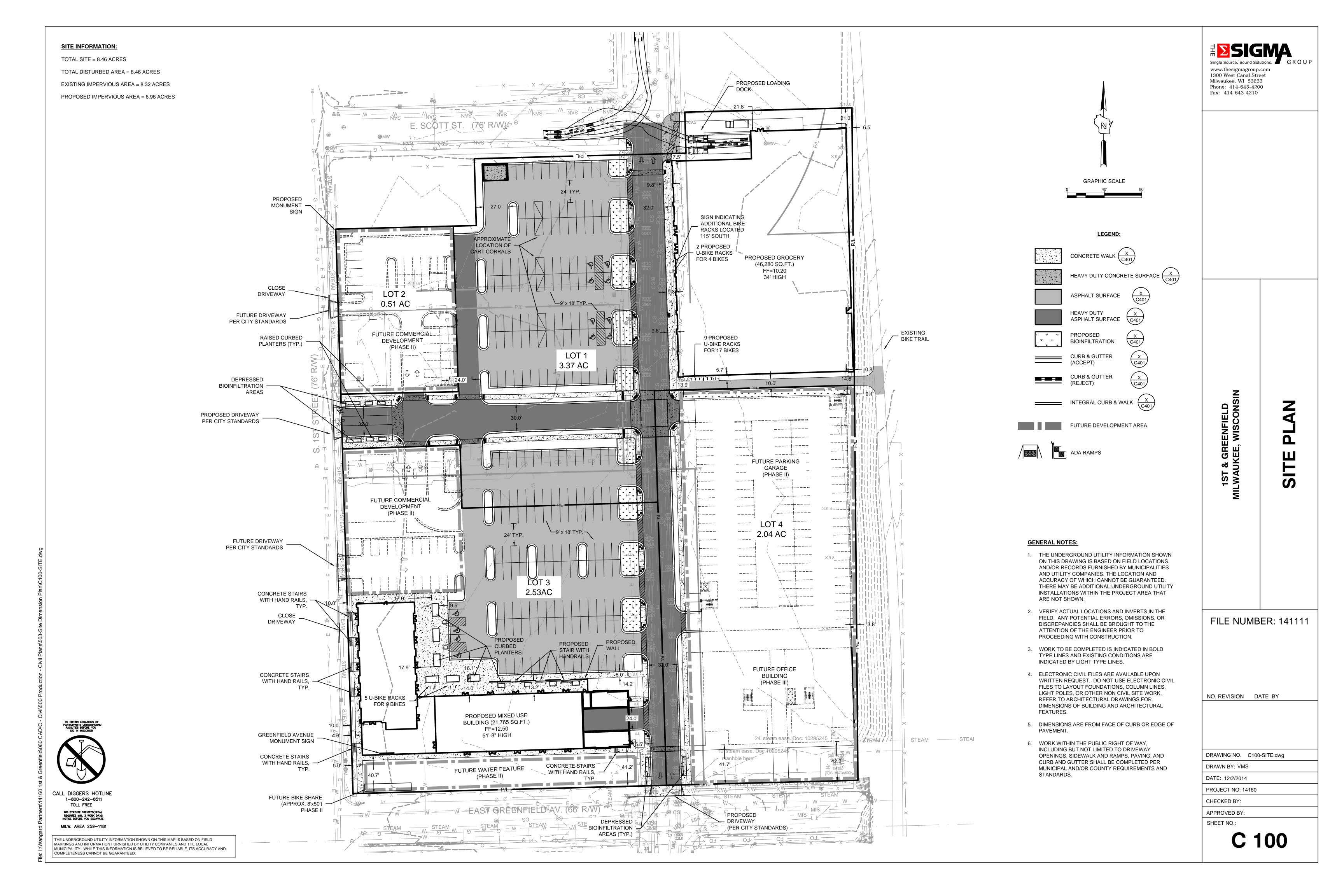
SHEET NO.:

C 001

CALL DIGGERS HOTLINE 1-800-242-8511

WIS STATUTE 182.0175(1974) REQUIRES MIN. 3 WORK DAYS NOTICE BEFORE YOU EXCAVATE MILW. AREA 259-1181

THE UNDERGROUND UTILITY INFORMATION SHOWN ON THIS MAP IS BASED ON FIELD MARKINGS AND INFORMATION FURNISHED BY UTILITY COMPANIES AND THE LOCAL MUNICIPALITY. WHILE THIS INFORMATION IS BELIEVED TO BE RELIABLE, ITS ACCURACY AND COMPLETENESS CANNOT BE GUARANTEED.

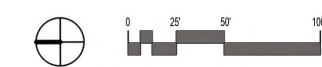










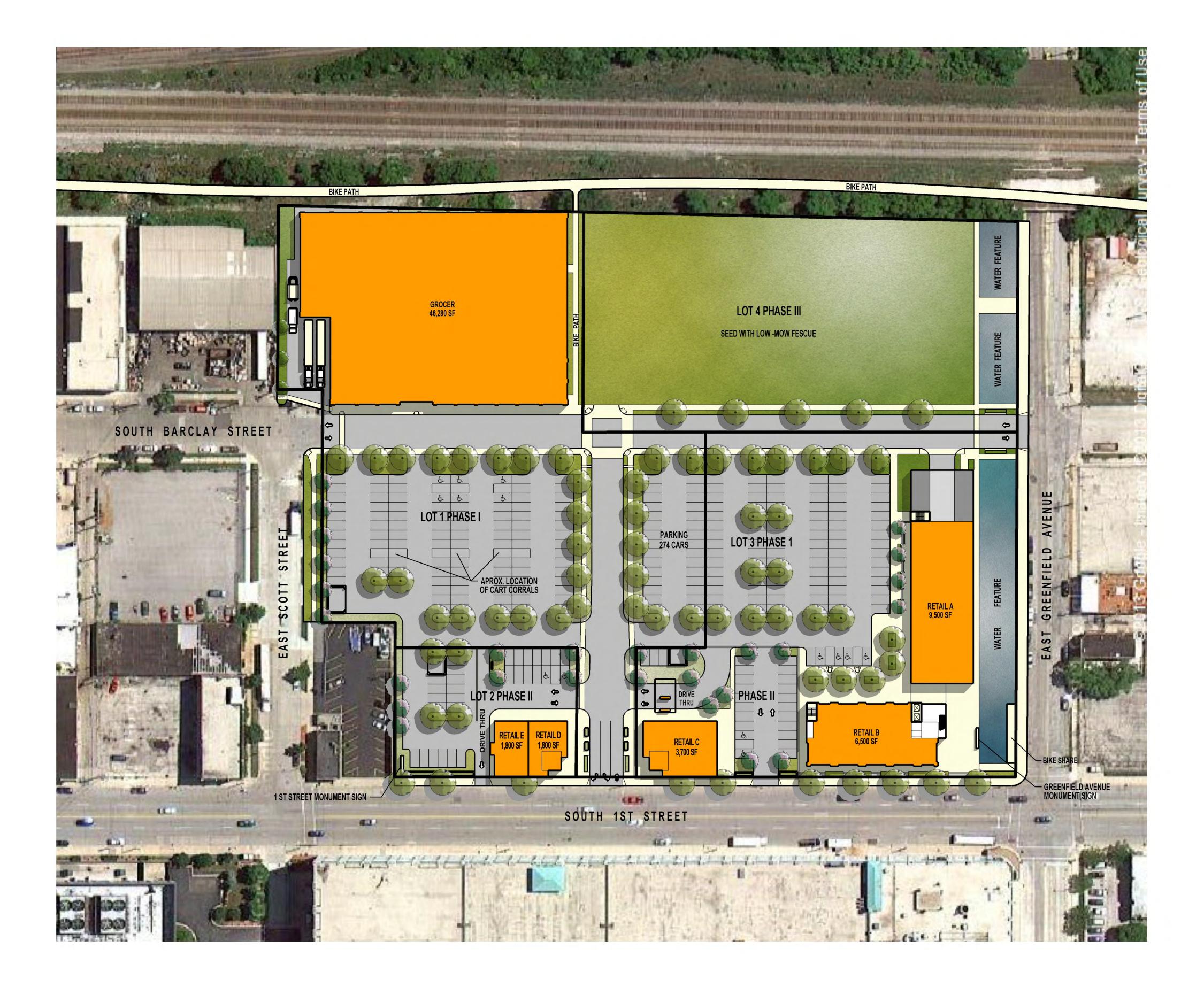


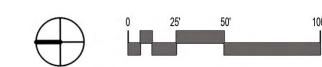






eppstein uhen : architects

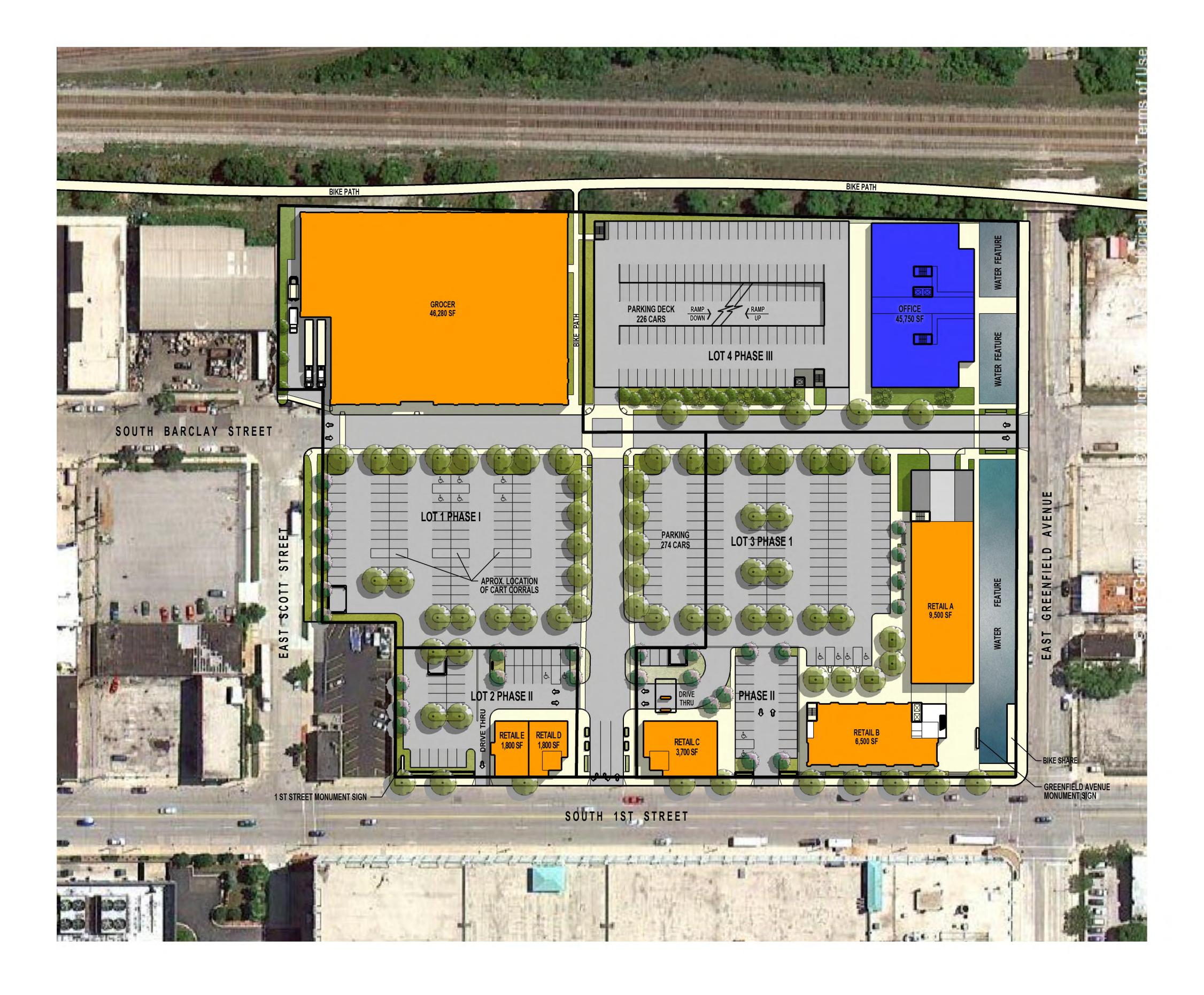










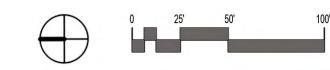


















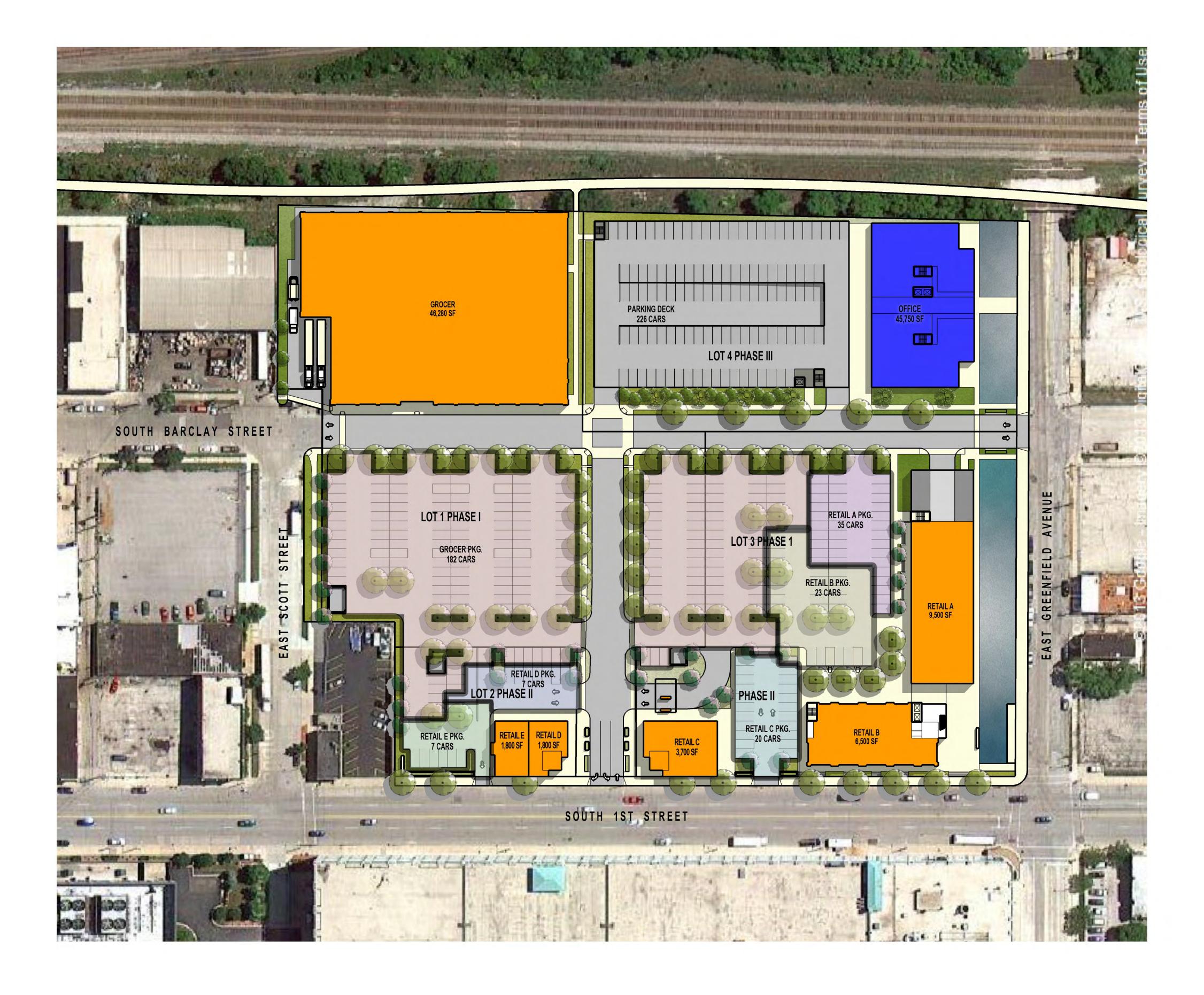


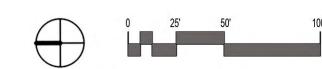
















euc




























FRESHWATER PLAZA

euc eppstein uhen : architects