File No. 140491. Resolution relating to a minor modification to a Detailed Planned Development known as 1150 North Water Street for signage changes on land located on the east side of North Water Street, south of East Juneau Avenue, in the 4th Aldermanic District.





View from N Water

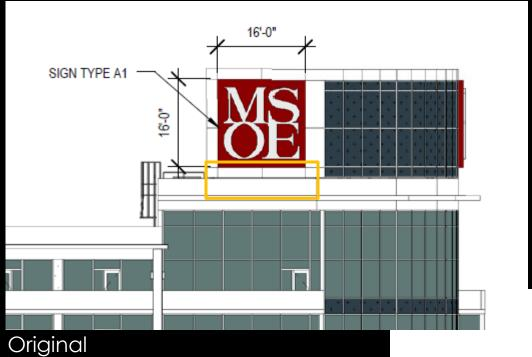


View from N Water

File No. 140491. Proposed Changes: North Elevation



File No. 140491. Proposed Changes: North Elevation

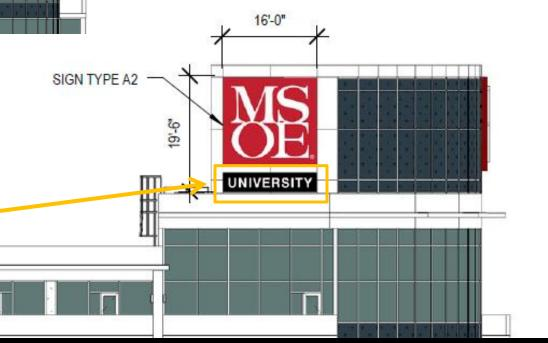


Proposed

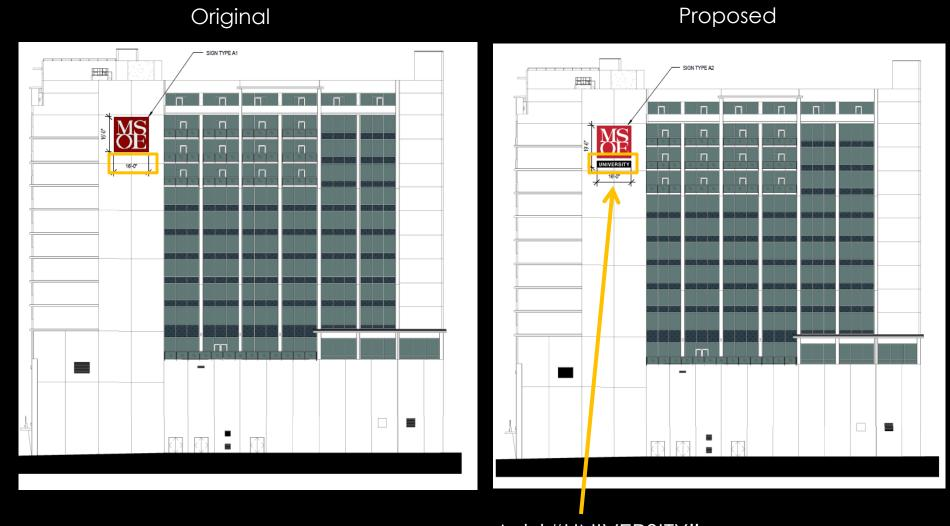
311<u>3</u>11131

Addition of the text "UNIVERSITY" beneath MSOE Sign

Increase sign height from 16'-0" to 19'-6"




File No. 140491. Proposed Changes: South Elevation




Add "UNIVERSITY" Increase sign height from 16'-0" to 19'-6"

File No. 140491. Proposed Changes: East Elevation Original




Proposed

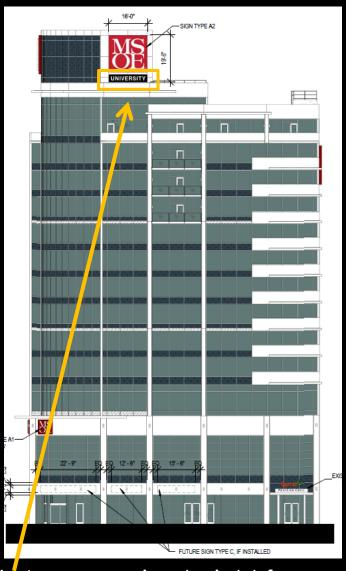


Add "UNIVERSITY" - Increase sign height from 16'-0" to 19'-6"

File No. 140491. Proposed Changes: West Elevation Original



Proposed



Add "UNIVERSITY" - Increase sign height from 16'-0" to 19'-6"