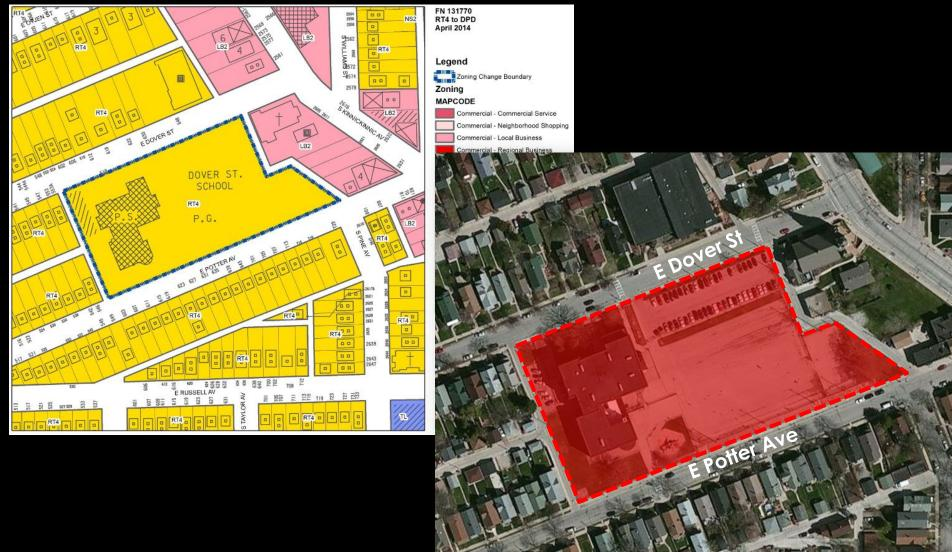
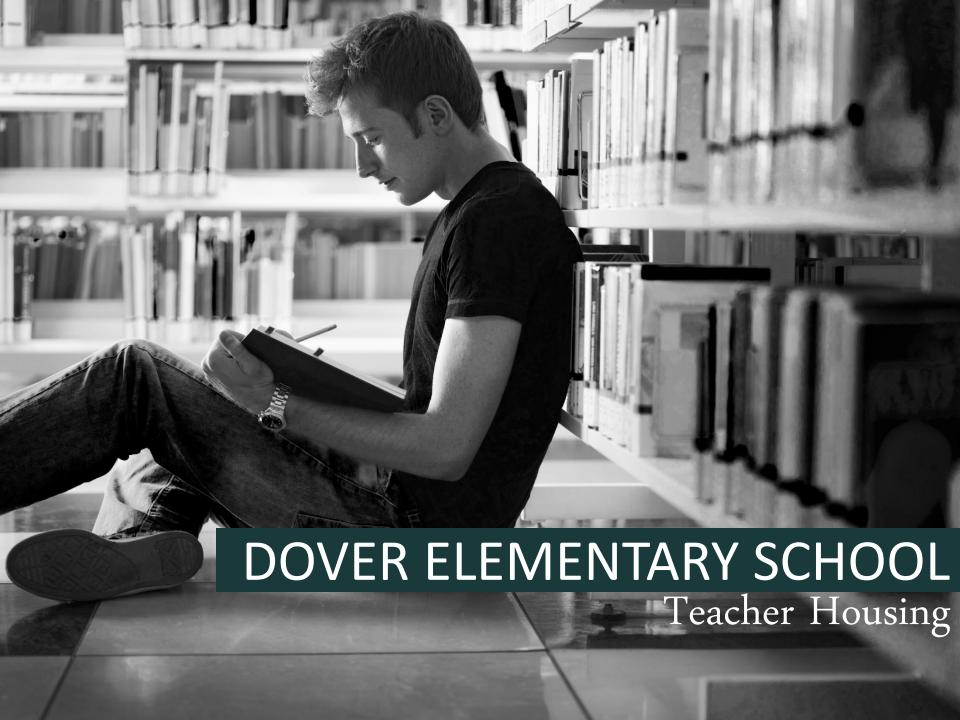
File No. 140165. An ordinance relating to the change in zoning from Two-Family Residential to Detailed Planned Development to facilitate redevelopment on land located at 619 East Dover Street, on the south side of East Dover Street, west of South Kinnickinnic Avenue, in









November 25, 2013


To whom it may Concern,

Seawall Development is pleased to be working with CommonBond Communities and Maures Development to help address the need for teacher housing in Milwaukes. I was fortunate to connect with Amanda, Ellen and Melissa when they came to tour our Miller's Court and Union Mill projects in Baltimore this summer.

We are the creators of the Center for Educational Excellence model which provides stunning apartments for teachers and office space for education focused morprofits, all at discounted cents. We have done over \$100,000,000 of transformative projects to date and believe Milwankee to be the perfect city to replicate the model in. I time and time again we have seen the powerful impact that taking great cure of our teachers can have to their commitment to the children they teach. We look forward to working with CommonBond to implement a successful financing structure and bring strong partners, such as Teach for America, to the Dover school redevelopment. With our teacher housing expertise and CommonBond and Maures' Milwankee market knowledge and local relationships. MPS' goal for teacher housing can be attained.


Warm Regards,

Thibault Manckin Scawall Development





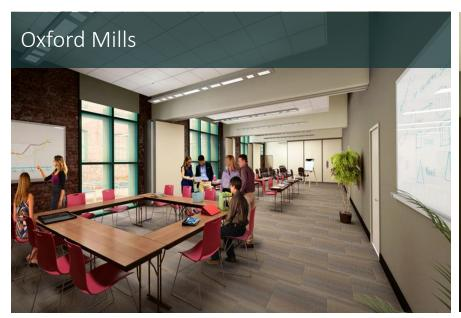




















EXISTING AERIAL



EXISTING STREET VIEW 1



EXISTING STREET VIEW 2





E. DOVER STREET LOOKING WEST AT EXISTING DOVER STREET SCHOOL.



SITE PHOTOGRAPHS



E. DOVER STREET AT DOVER STREET SCHOOL ENTRANCE.



SITE PHOTOGRAPHS

April, 2014 Engberg Anderson Project No. 142325



E. DOVER STREET LOOKING WEST AT ST. LUCAS LUTHERAN CHURCH

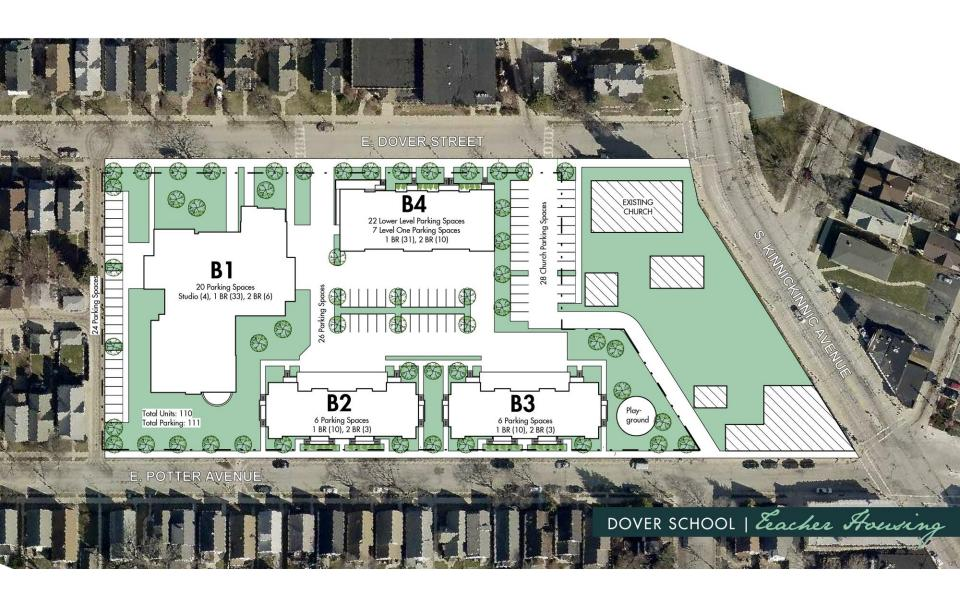


SITE PHOTOGRAPHS

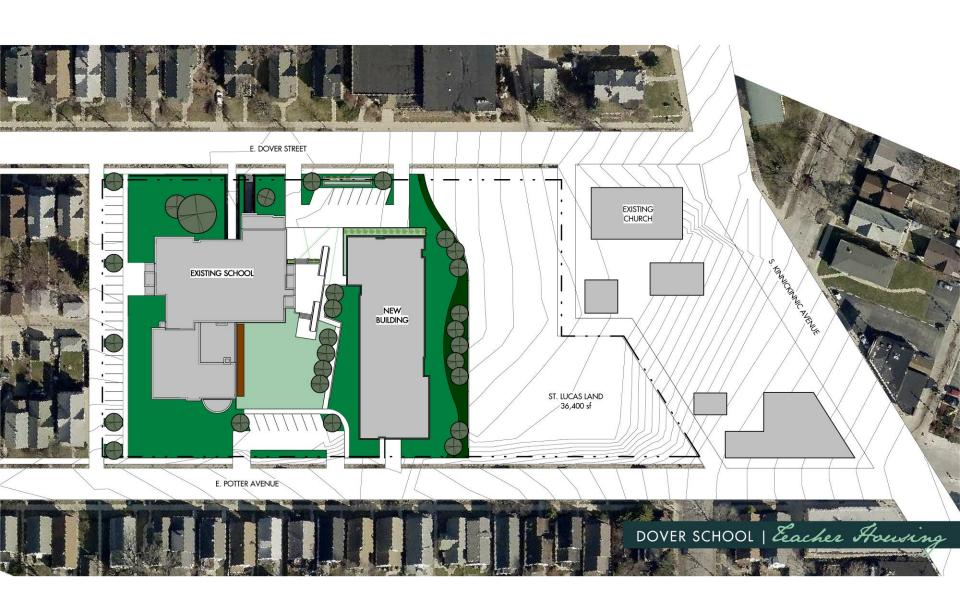
Scale:

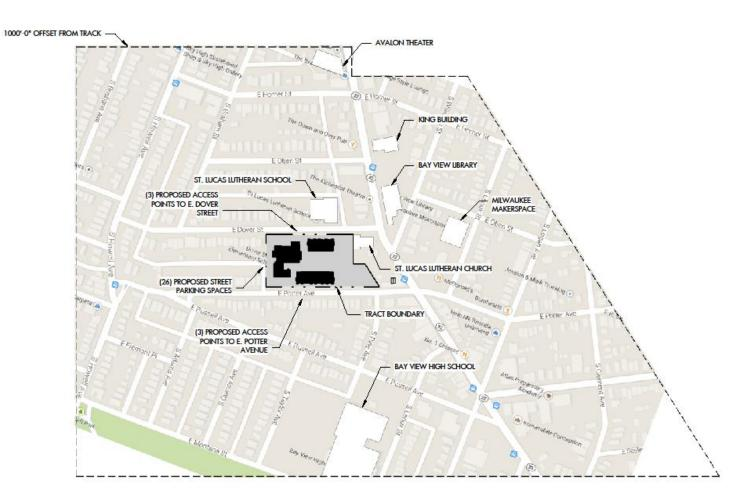
April 11, 2014

OLD SITE PLAN



OLD SITE PLAN





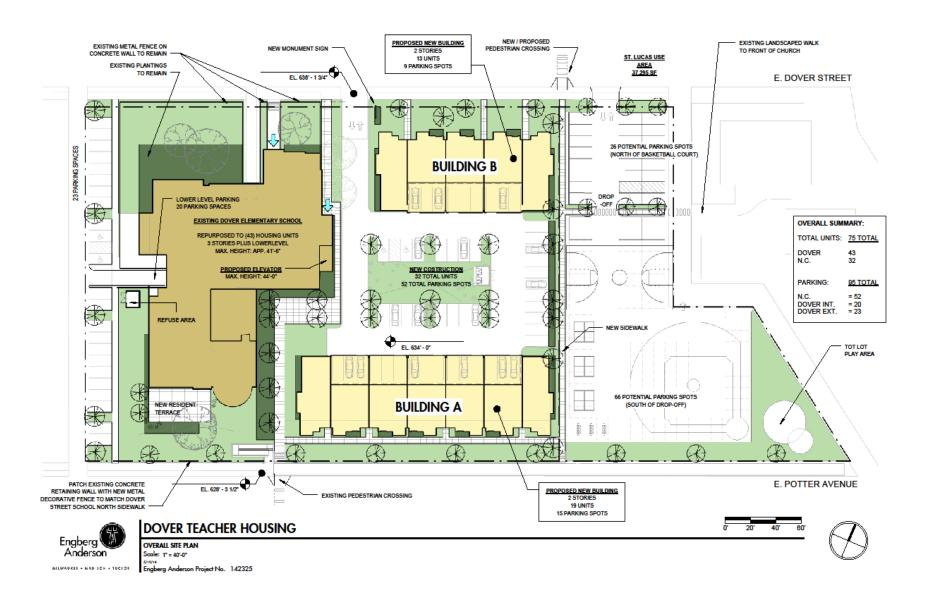


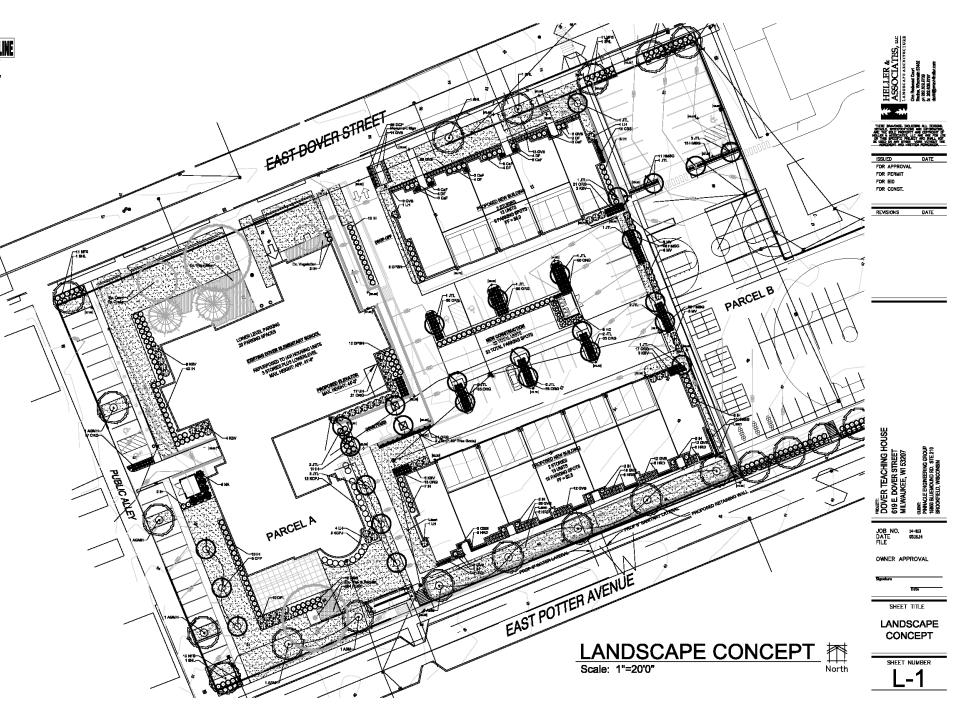
VICINITY MAP Scale: 1" = 300'-0"





NEW SITE PLAN







BUILDING A - SOUTH ELEVATION



BUILDING A - NORTH ELEVATION



DOVER TEACHER HOUSING

BUILDING A - ELEVATIONS Scale: 1/16" = 1'-0"

5/19/14



BUILDING B - NORTH ELEVATION

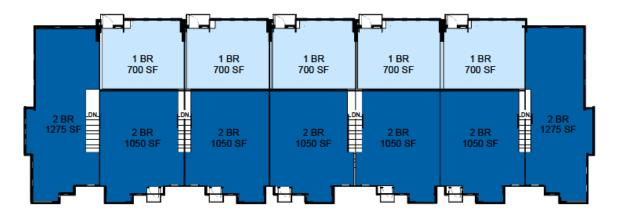


Engberg Anderson

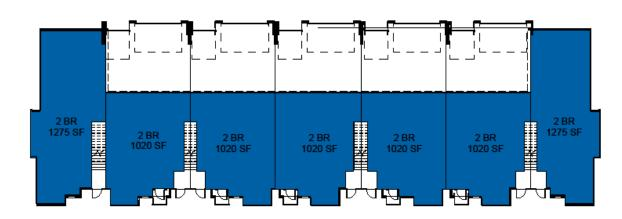
DOVER TEACHER HOUSING

BUILDING B - ELEVATIONS

Scale: 1/16" = 1'-0"



BUILDING A - LEVEL TWO PLAN

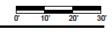


BUILDING A - LEVEL ONE PLAN



DOVER TEACHER HOUSING

BUILDING A - PLANS Scale: 1" = 20'-0"








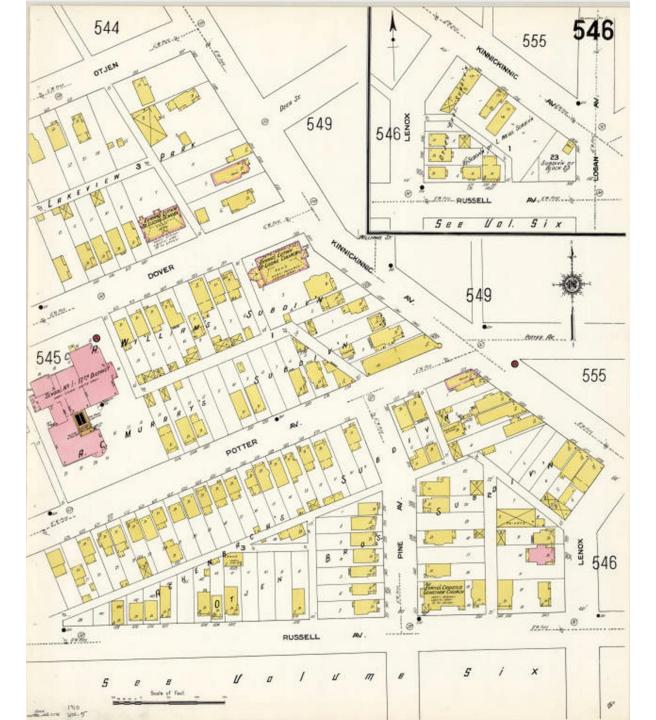


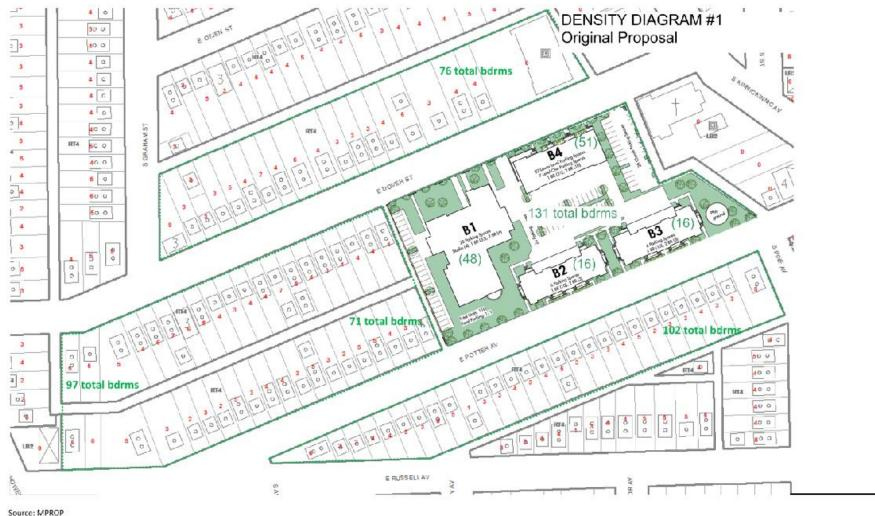
PERSPECTIVE











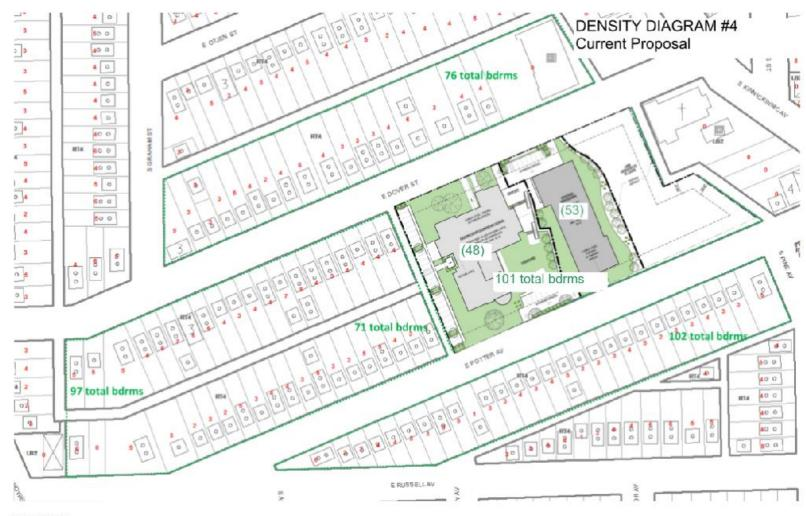
Source, IV PRO



DOVER TEACHER HOUSING

DENSITY DIAGRAM 1 Scale: NTS

April, 2014 Engberg Anderson Project No. 142325



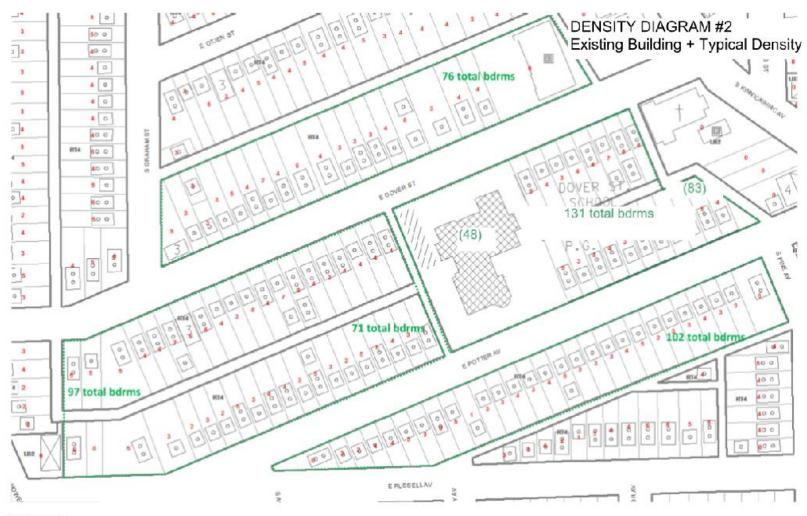


DOVER TEACHER HOUSING

DENSITY DIAGRAM 4

Scale: NTS

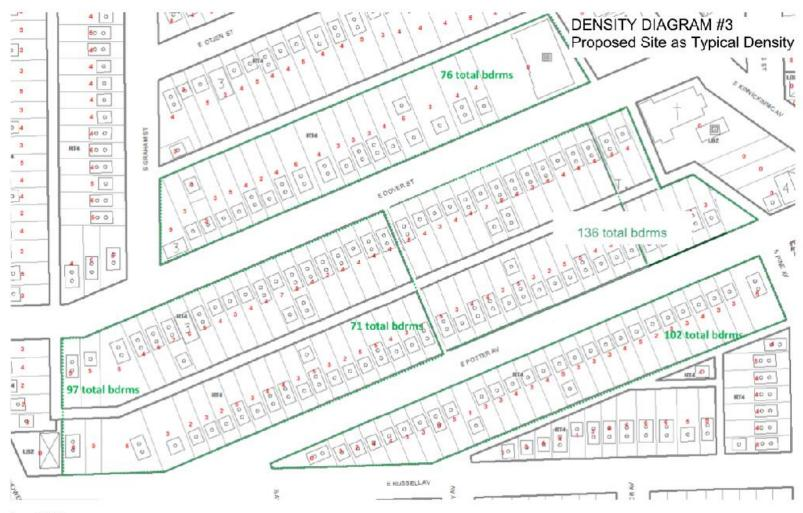
April 1, 2014 Engberg Anderson Project No. 142325





DOVER TEACHER HOUSING

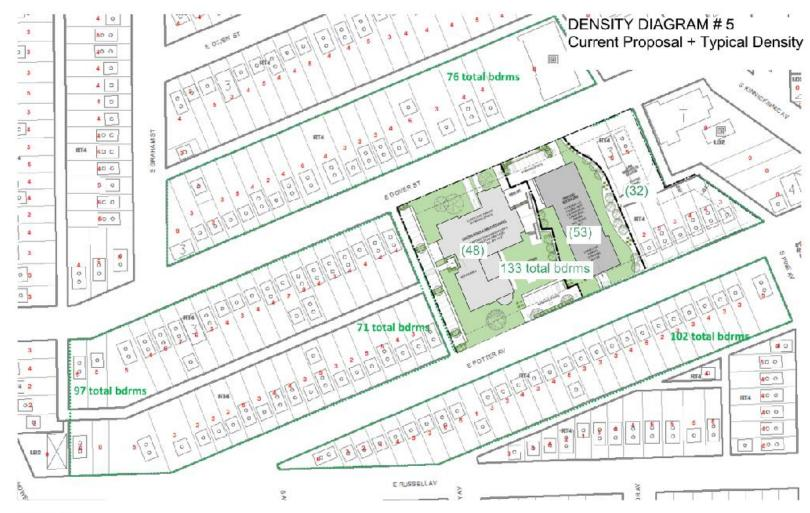
DENSITY DIAGRAM 2 Scale: NTS





DOVER TEACHER HOUSING

DENSITY DIAGRAM 3 Scole: NTS





DOVER TEACHER HOUSING

DENSITY DIAGRAM 5

Scale: NTS

April 1, 2014 Engberg Anderson Project No. 142325