File No. 130454. An ordinance relating to the Second Amendment to the Detailed Planned Development known as Forest County Potawatomi Legacy District, Phase 1, for parking, on land located on the south side of West Canal Street, west of South 16th Street, in the **8th Aldermanic District**. This zoning change was requested by the Forest County Potawatomi Community, and will provide for the increase in size of a new parking structure that is proposed for the site.



## Context Photos



View of site from W Potawatomi Circle

# Context Photos



North view from site



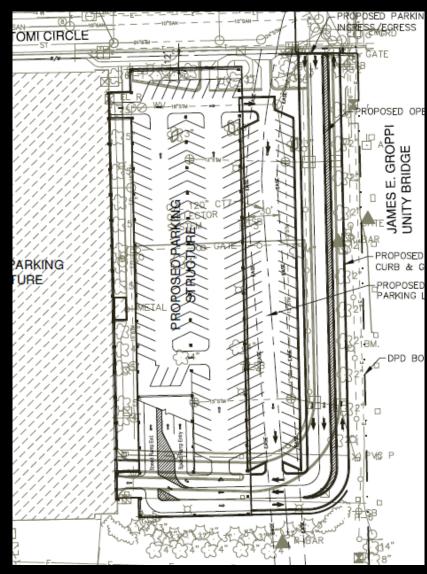


West view from site



South view from site

## Site plans

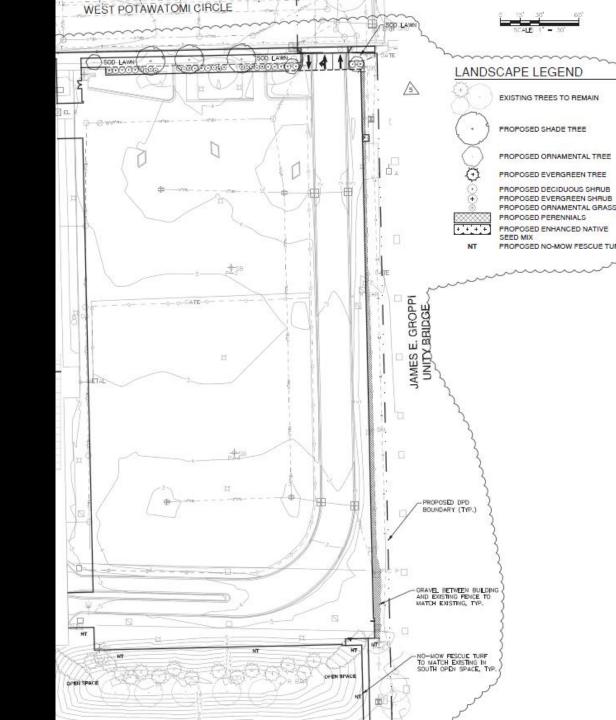


RAGE NEW PARKING GARAGE Footprint +/-95034 SF

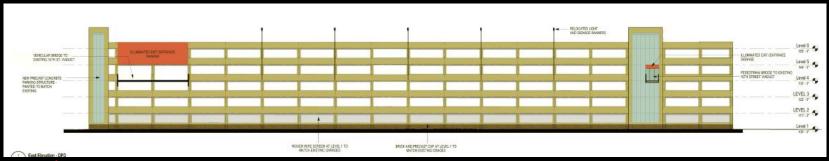
Original Proposed Parking Garage

Revised Proposed Parking Garage

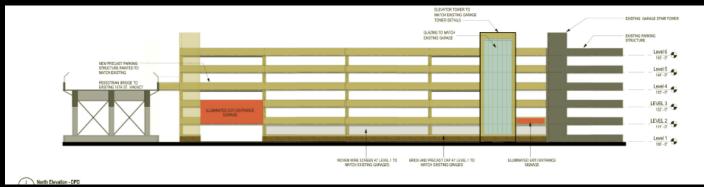
Landscape plan



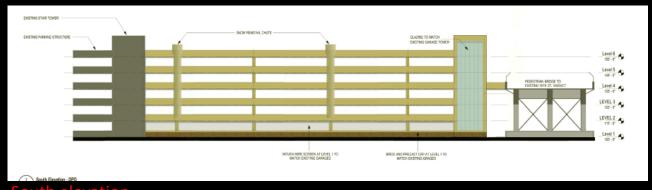
## Elevations



#### East elevation



#### North elevation



South elevation

# Previous Elevations **East elevation** EXISTING STAIR TOWER North elevation EXISTING PARKING STRUCTURE South elevation