FCPC HOTEL AND PARKING STRUCTURE ADDITION

2301 WEST CANAL STREET MILWAUKEE, WISCONSIN

DETAILED PLAN DEVELOPMENT

| | CHEET INDEV |
|--------|---|
| | SHEET INDEX |
| | |
| DPD-1 | COVER SHEET / VICINITY MAP / SHEET INDEX |
| DPD-2 | BOUNDARY AND TOPOGRAPHY SURVEY |
| DPD-3 | PROPOSED PROJECT BOUNDARY DESCRIPTION |
| DPD-4 | EXISTING FACILITIES SITE PLAN |
| DPD-5 | PROPOSED FACILITIES SITE PLAN |
| DPD-6A | PROPOSED HOTEL UTILITY PLAN |
| DPD-6B | PROPOSED PARKING STRUCTURE UTILITY PLAN |
| DPD-7A | PROPOSED HOTEL GRADING PLAN |
| DPD-7B | PROPOSED PARKING STRUCTURE GRADING PLAN |
| DPD-8A | PROPOSED HOTEL LANDSCAPE PLAN |
| DPD-8B | PROPOSED PARKING STRUCTURE LANDSCAPE PLAN |
| DPD-9A | PROPOSED NORTH BUILDING ELEVATION - HOTEL |
| DPD-9B | PROPOSED EAST BUILDING ELEVATION - HOTEL |
| DPD-9C | PROPOSED SOUTH BUILDING ELEVATION - HOTEL |
| DPD-9D | PROPOSED WEST BUILDING ELEVATION - HOTEL |
| DPD-9E | PROPOSED HOTEL PERSPECTIVE |
| DPD-9F | PROPOSED ELEVATIONS - PARKING STRUCTURE |
| DPD-10 | PROPOSED SITE SIGNAGE AND DETAILS PLAN |



PROJECT SITE





Cuningham Grou

St. Anthony Main 201 Main St. SE Suite 325 Minneapolis, MN

Tel: 612 379 3

www.cuningham.co

ilsulati





o. Date

No. Date Description
1 02/23/12 City Comments

| Project Title | |
|-----------------|----------|
| Comm. No.: | 11-0033 |
| Checked By: | Checker |
| Drawn By: | PEN |
| PIC / AIC: | JWC |
| Date: | 02/13/12 |
| Document Phase: | SD |
| | |

Detailed Plan
Development - Hotel
and Parking Structure

Shoot T

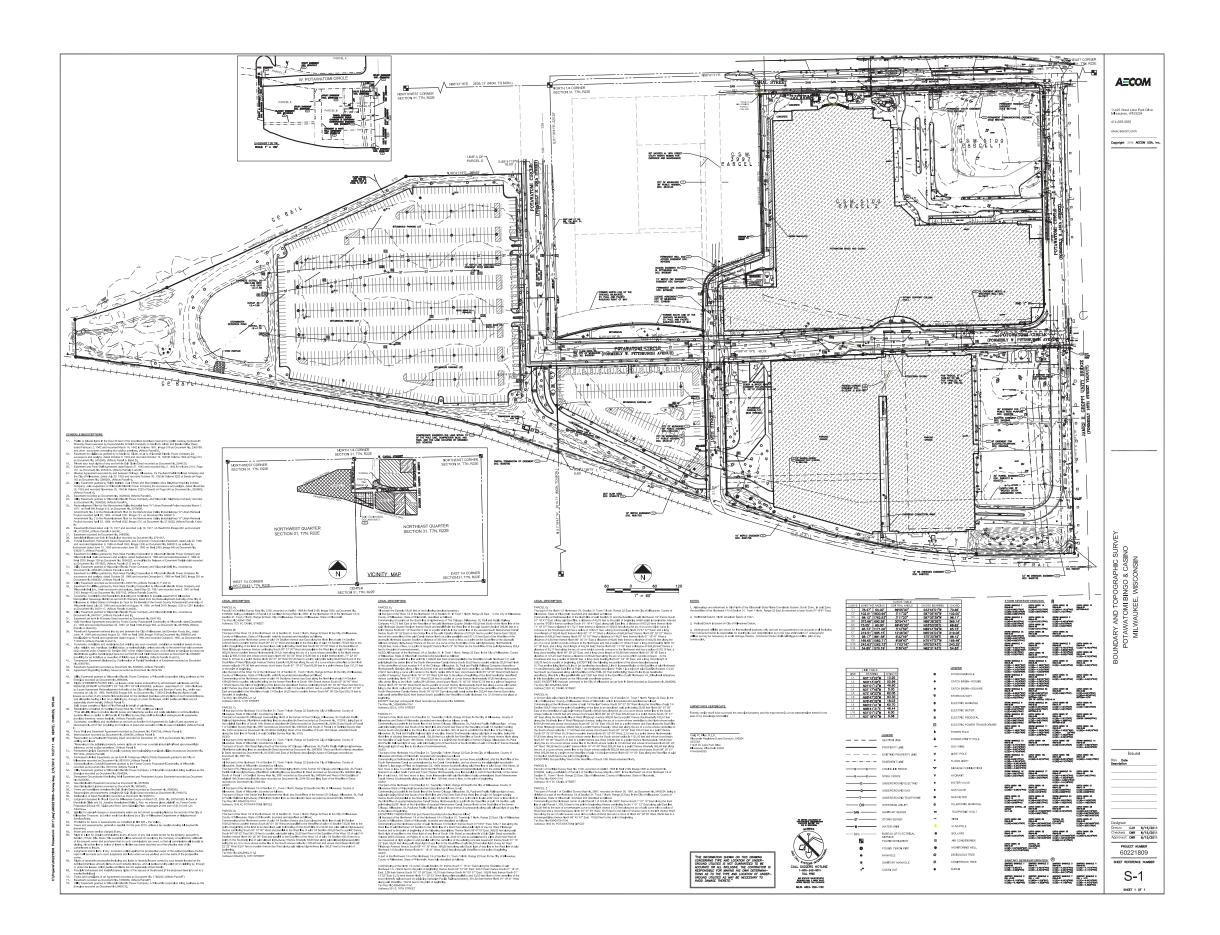
COVER SHEET / VICINITY MAP / SHEET

Sheet Number

DPD-

012 3:34:49 PW

Copyright © 2012 by Curringham Group Architecture, P.A. (All R Reserved)





St. Anthony Main 201 Main St. SE Suite 325 Minneapolis, MN 55414

Tel: 612 379 3400 Fax: 612 379 4400

www.cuningham.com

Consultant





No. Date Description

| 02/10/12 |
|----------|
| JWC |
| PEN |
| Checker |
| 11-0033 |
| |

Detailed Plan Development - Hotel and Parking Structure Addition

Sheet Title

BOUNDARY AND TOPOGRAPHIC SURVEY

Sheet Number

DPD-2

Copyright © 2012 by Cuningham Group Architecture, P.A. (All Rights Research)

Commencing at the Northwest Corner of the Northeast Quarter of Section 31, Township 7 North, Range 22 East; thence South 01*18'41" East along the West line of said Northeast Quarter, 636.11 feet to the **Point of** Beginning; thence easterly 373.66 feet along the arc of a curve concave to the South with a radius of 692.59 feet, through a central angle of 30°54'41", and whose chord bears North 86°38'28" East, 369.14 feet; thence North 00° 13'29" East, 50.99 feet; thence North 01° 01'12" West, 46.90 feet to a point of curvature; thence feet, through a central angle of 30°54'41", and whose chord bears North 86°38'28" East, 369.14 feet; thence North 01° 31'29" East, 50.99 feet; thence North 01° 01'12" West, 46.90 feet to a point of curvature; thence northeasterly 73.05 feet along the arc of a curve concave to the southeast with a radius of 60.00 feet, through a central angle of 69°45'30", and whose chord bears North 33°53'05" East, 68.62 feet; thence North 68°45'49" East, 118.00 feet to a point of unit of West line of parcel 2 of C.S.M. No, 5100; thence North 01°01'12" West along sald West line 393.73 feet to the southerly right-of-way line, of West Canal Street; thence North 88°41'31" East along said southerly right-of-way line, 701.26 feet to the westerly right-of-way line of Potawatoric Circle; thence South 01°13'29" East along said westerly right-of-way, 650.00 feet to a non-tangential point of curvature; thence easterly 60.81 feet along the arc of a curve concave to the South with a radius of 1171.00 feet, through a central angle of 2°58'32", and whose chord bears South 88°44'34" West, 244.62 feet; thence North 01°17'46" West, 5.00 feet to a non-tangential point of curvature; thence westerly 19.51 feet along the arc of a curve concave to the North with a radius of 985.15 feet, through a central angle of 12°46'00", and whose chord bears North 85°04'04" West, 219.06 feet; thence North 78°42'22" West, 106.06 feet to a point of curvature; thence westerly 98.17 feet along the arc of a curve concave to the North with a radius of 881.58 feet, through a central angle of 6°22'49", and whose chord bears North 75°30'58" West, 98.12 feet; thence North 72°30'3 West, 62.05 feet; thence North 76°45'32" West, 108.05 feet; the Containing 1.068.437 square feet, more or less.

TOTAL SITE AREA = 1,068,437 SQ. FT. (24.528 AC.)

RIGHT-OF-WAY AREA = 98,320 SQ. FT. (2.257 AC.)

PROPERTY AREA = 970,117 SQ. FT. (22.271AC.)

W. CANAL STREET N88°41'31"E 2639.07'_(MON. TO MON.) _ _ _ _ N88°41'16"E 2639.13' (MON. TO MON.) NORTHEAST CORNER N 88°41'31" E 701.26 NORTH 1/4 CORNER SECTION 31, T7N, R22E NORTHWEST CORNER SECTION 31, T7N, R22E SECTION 31, T7N, R22E -WEST LINE OF THE NORTHEAST QUARTER SECTION 31, T7N, R22E POTAWATOMI FXISTING BUILDING POTAWATOMI CIRCLE CIRCLE POTAWATOMI CIRCLI POTAWATOMI CIRCLE GROPPI 19TH EXISTING PARKING STRUCTURE EXISTING CENTER SECTION 31, T7N, R22E

LINE TABLE

L2 N01°01'12"W 46.90'

L5 N68°47'35W 83.30'

L13 N01°18'41"W 0.06'

50.99'

80.88'

LINE BEARING

L1 N00°13'29"E

L3 N01°17'46"W

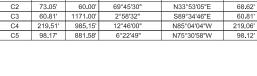
L6 N76°45'32"W L7 N60°21'41"W

L8 N01°13'22"W L9 S88°46'38"W

L10 S01°13'22"E L12 N71°18'37"W

L4 N72°19'33"W





N86°38'28"E 369.14'

N33°53'05"E 68.62"

CURVE TABLE

C1 373.66' 692.59'

CURVE LENGTH RADIUS CENTRAL ANGLE CHORD BEARING CHORD

30°54'41"

AECOM



CUNINGHAM G R O U P

St. Anthony Main 201 Main St. SE Suite 325 Minneapolis, MN 55414

Tel: 612 379 3400 Fax: 612 379 4400

www.cuningham.com

Consultant



GREENFIRE



Description No. Date

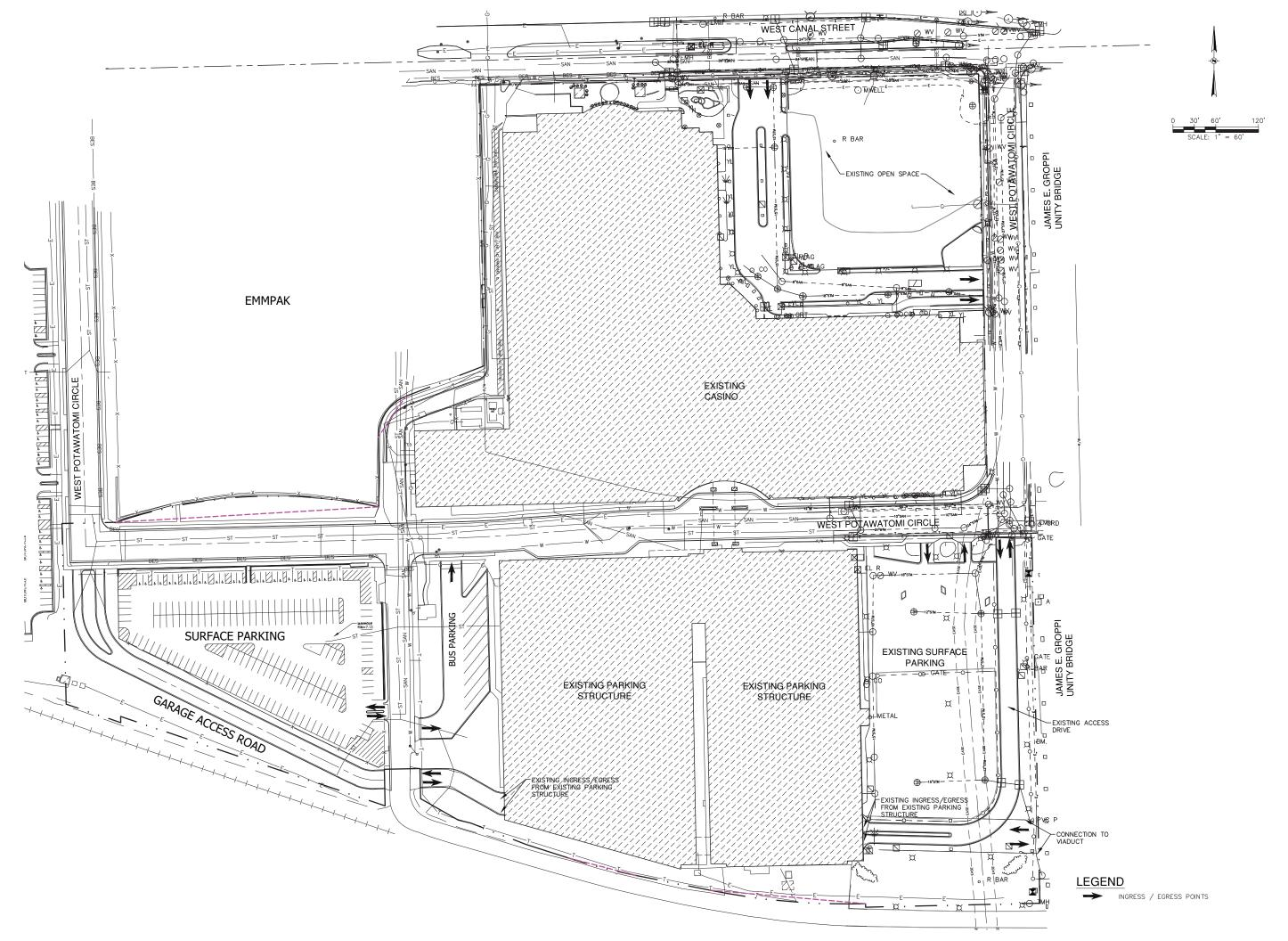
| Document Phase: | |
|-----------------|----------|
| Date: | 02/10/12 |
| PIC / AIC: | JWC |
| Drawn By: | PEN |
| Checked By: | Checker |
| Comm. No.: | 11-0033 |

Detailed Plan Development - Hotel and Parking Structure Addition

Sheet Title

PROPOSED PROJECT BOUNDARY DESCRIPTION

Sheet Number





St. Anthony Main 201 Main St. SE Suite 325 Minneapolis, MN 55414

Tel: 612 379 3400 Fax: 612 379 4400

www.cuningham.com



| Document Phase: | |
|-----------------|----------|
| Date: | 03/27/12 |
| PIC / AIC: | JTM |
| Drawn By: | DMM |
| Checked By: | SJF |
| Comm. No.: | 11-0033 |

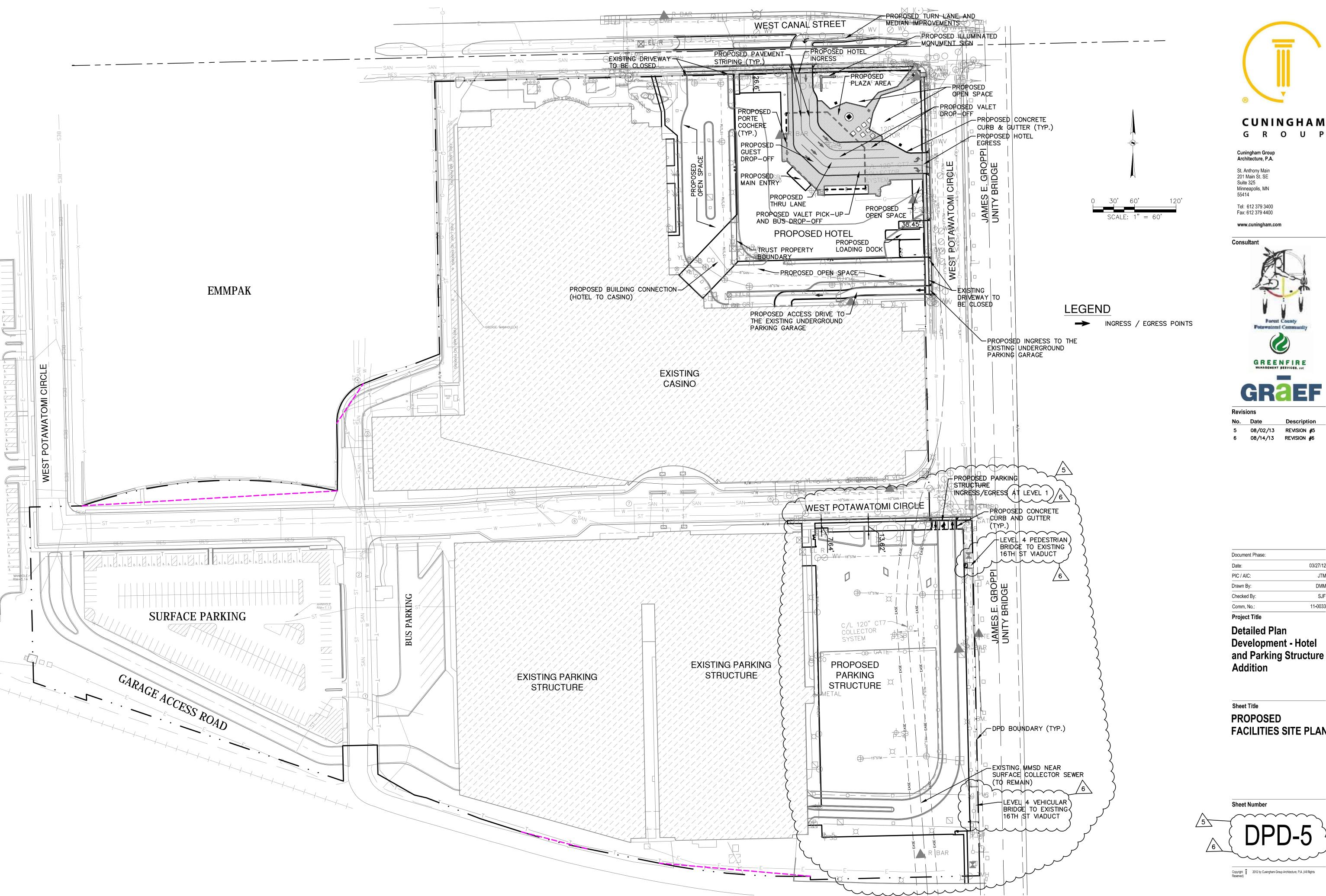
Project Title

Detailed Plan Development - Hotel and Parking Structure Addition

Sheet Title

EXISTING FACILITIES SITE PLAN

Sheet Number





Cuningham Group Architecture, P.A.

St. Anthony Main 201 Main St. SE Suite 325 Minneapolis, MN 55414

> Tel: 612 379 3400 Fax: 612 379 4400

www.cuningham.com

Consultant



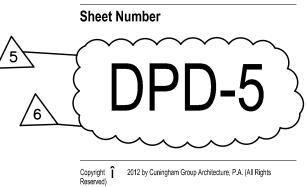
08/02/13 REVISION #5

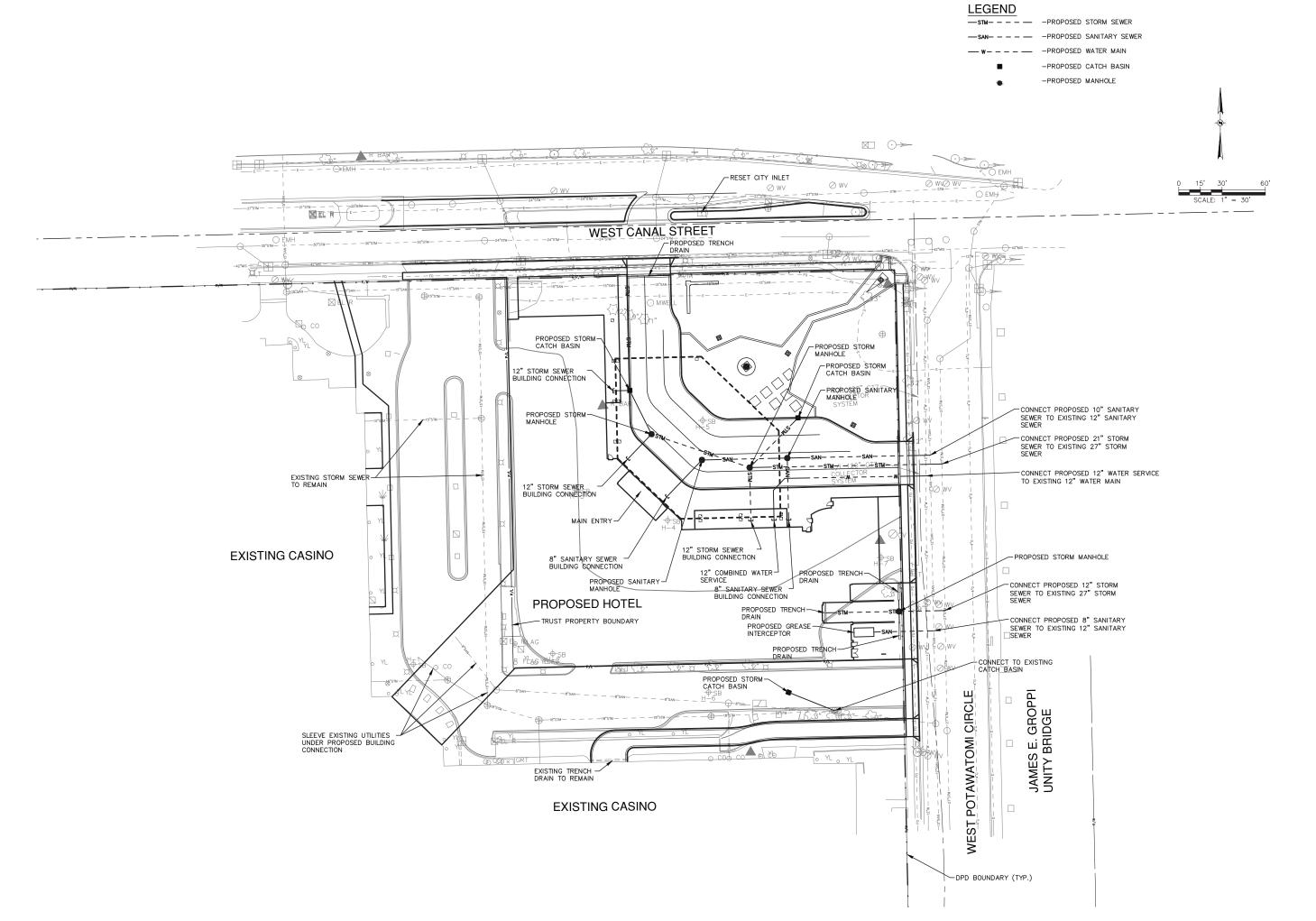
6 08/14/13 REVISION #6

Document Phase: 03/27/12 Drawn By: Checked By 11-0033 Comm. No.:

Detailed Plan Development - Hotel

PROPOSED FACILITIES SITE PLAN







Cuningham Gro

St. Anthony Main 201 Main St. SE Suite 325 Minneapolis, MN 55414

Tel: 612 379 3400 Fax: 612 379 4400

www.cuningham.com

Consultant



GRaEF

No. Date

| Document Phase: | 03/27/12 |
| Date: 03/27/12 |
| PIC / AIC: JTM |
| Drawn By: DMM |
| Checked By: SJF |
| Comm, No.: 11-033

Project Title

Detailed Plan
Development - Hotel
and Parking Structure
Addition

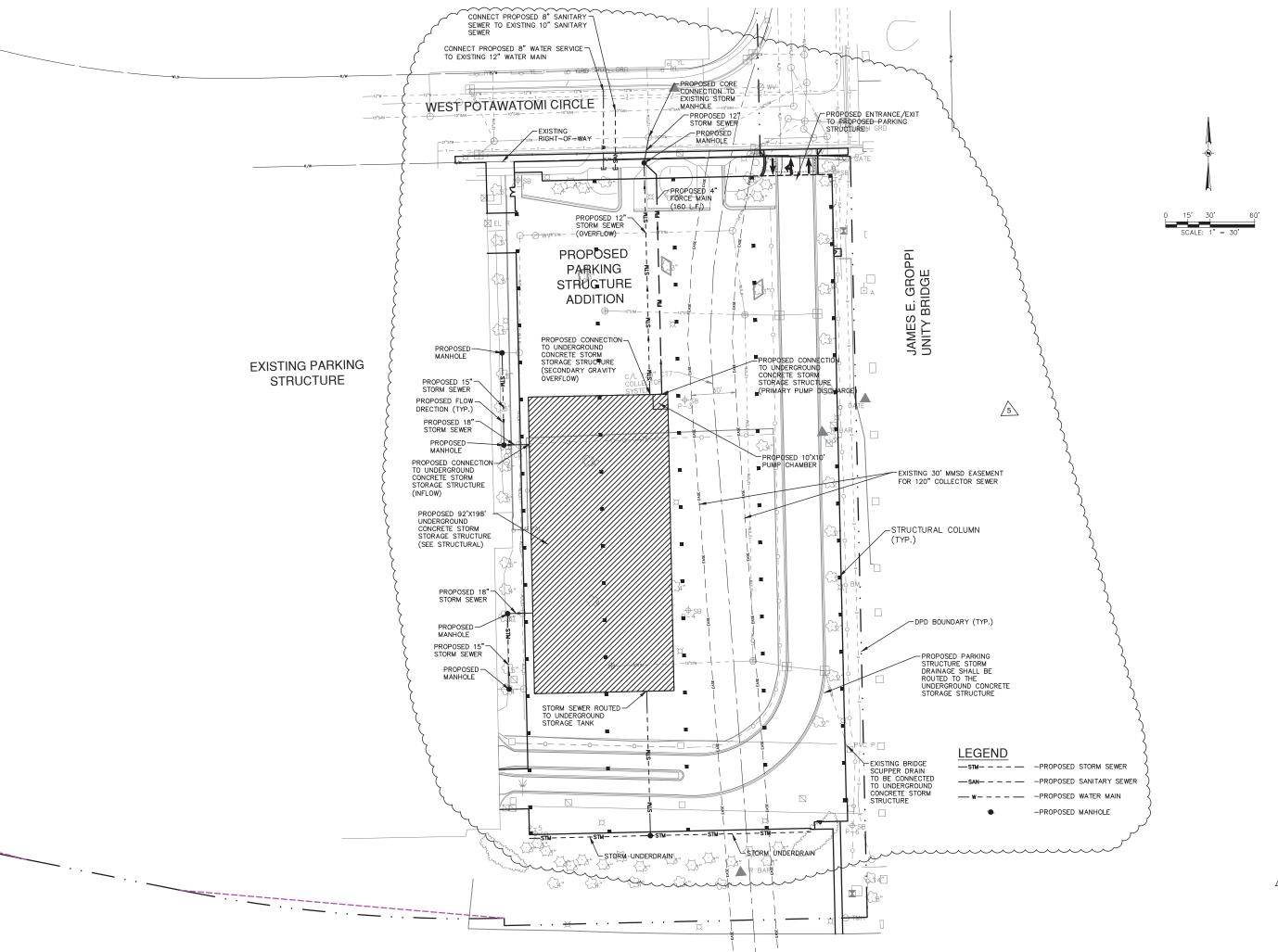
Sheet Title

PROPOSED HOTEL UTILITY PLAN

Sheet Number

DPD-6A

Copyright © 2012 by Cuningham Group Architecture, P.A. (All Rights Reserved)





CUNINGHAM GROUP

Cuningham G

St. Anthony Main 201 Main St. SE Suite 325 Minneapolis, MN 55414

Tel: 612 379 3400 Fax: 612 379 4400

www.cuningham.com

Consultant





No. Date

Date Description
08/02/13 REVISION #5

| Document Phase: | |
|-----------------|----------|
| Date: | 03/27/12 |
| PIC / AIC: | JTM |
| Drawn By: | DMM |
| Checked By: | SJF |
| Comm No : | 11-0033 |

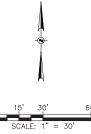
Project Title

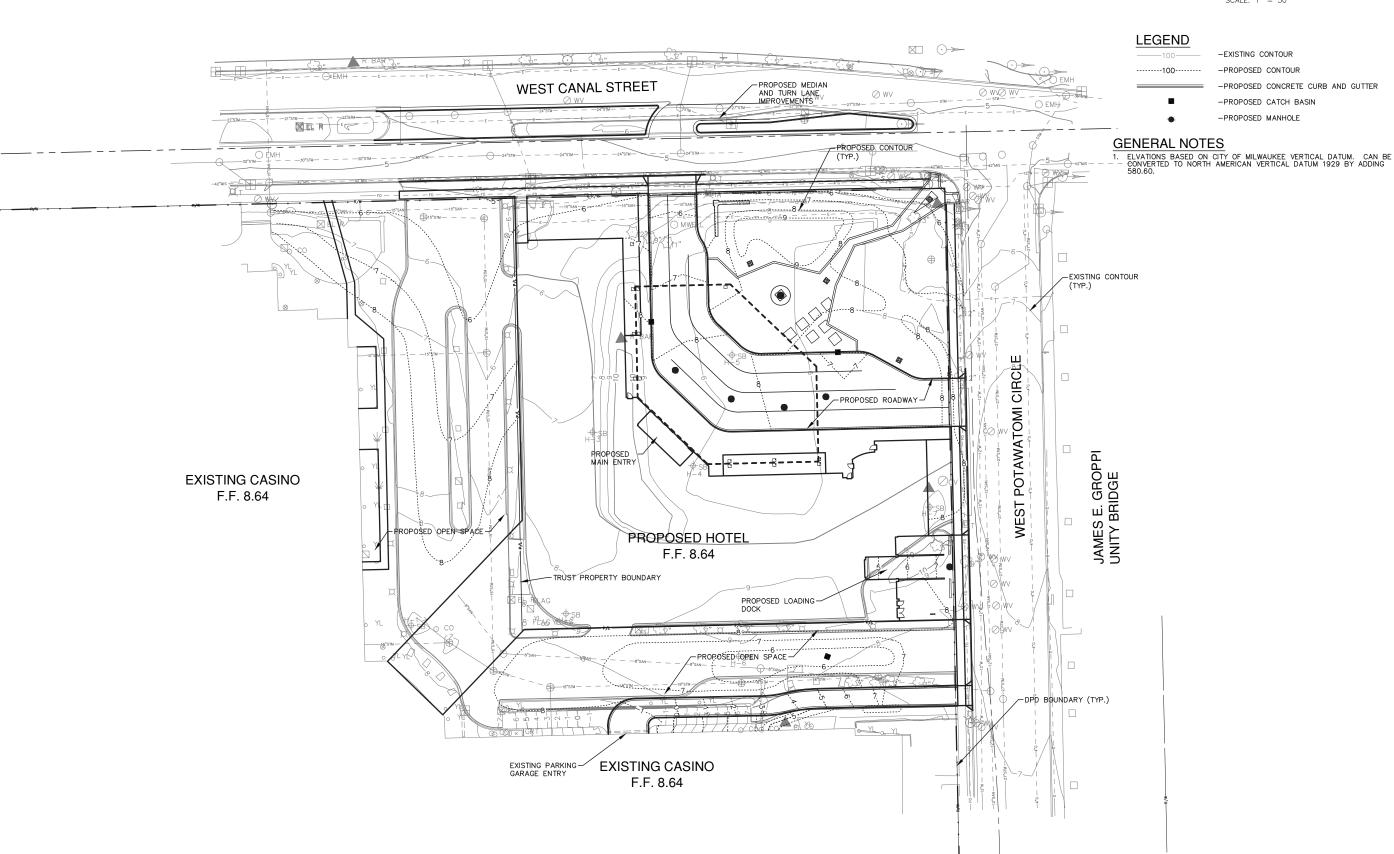
Detailed Plan
Development - Hotel
and Parking Structure
Addition

Sheet Title

PROPOSED PARKING STRUCTURE UTILITY PLAN









St. Anthony Main 201 Main St. SE Suite 325 Minneapolis, MN 55414

Tel: 612 379 3400 Fax: 612 379 4400

www.cuningham.com



03/27/12 JTM PIC / AIC: Checked By: 11-0033

Project Title

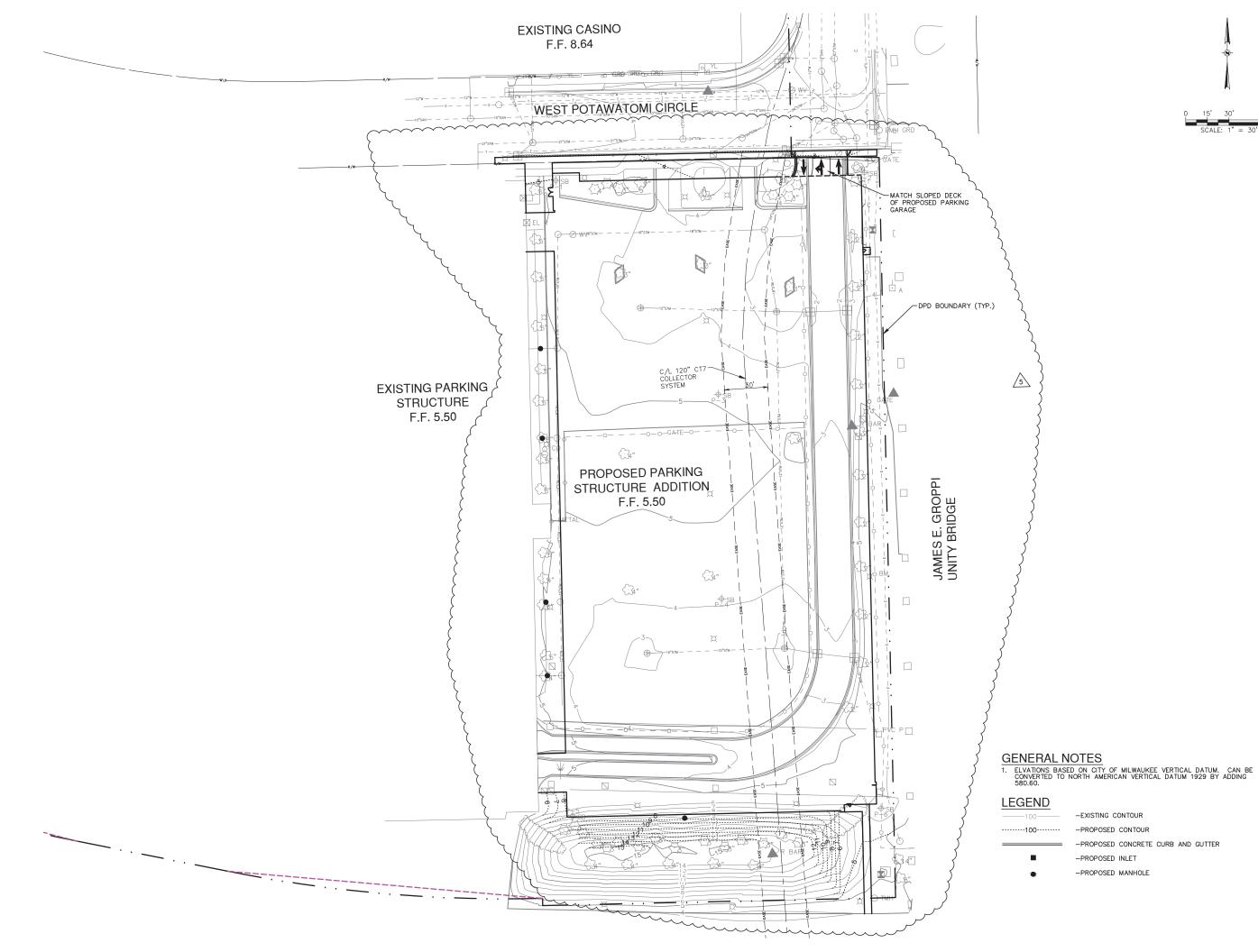
Detailed Plan Development - Hotel and Parking Structure Addition

Sheet Title

PROPOSED HOTEL **GRADING PLAN**

Sheet Number

DPD-7A







St. Anthony Main 201 Main St. SE Suite 325 Minneapolis, MN 55414

Tel: 612 379 3400 Fax: 612 379 4400

www.cuningham.com



GREENFIRE

 No.
 Date
 Description

 5
 08/02/13
 REVISION #5

| Document Phase: | |
|-----------------|----------|
| Date: | 03/27/12 |
| PIC / AIC: | JTM |
| Drawn By: | DMM |
| Checked By: | SJF |
| Comm. No.: | 11-0033 |

Project Title

Detailed Plan Development - Hotel and Parking Structure Addition

Sheet Title

PROPOSED PARKING STRUCTURE GRADING PLAN





G R O U P

St. Anthony Main 201 Main St. SE Suite 325 Minneapolis, MN 55414

Tel: 612 379 3400 Fax: 612 379 4400

www.cuningham.com

No. Date



Description

| Date: | 03/27/12 |
|-------------|----------|
| PIC / AIC: | JTM |
| Drawn By: | DMM |
| Checked By: | SJF |
| Comm. No.: | 11-0033 |

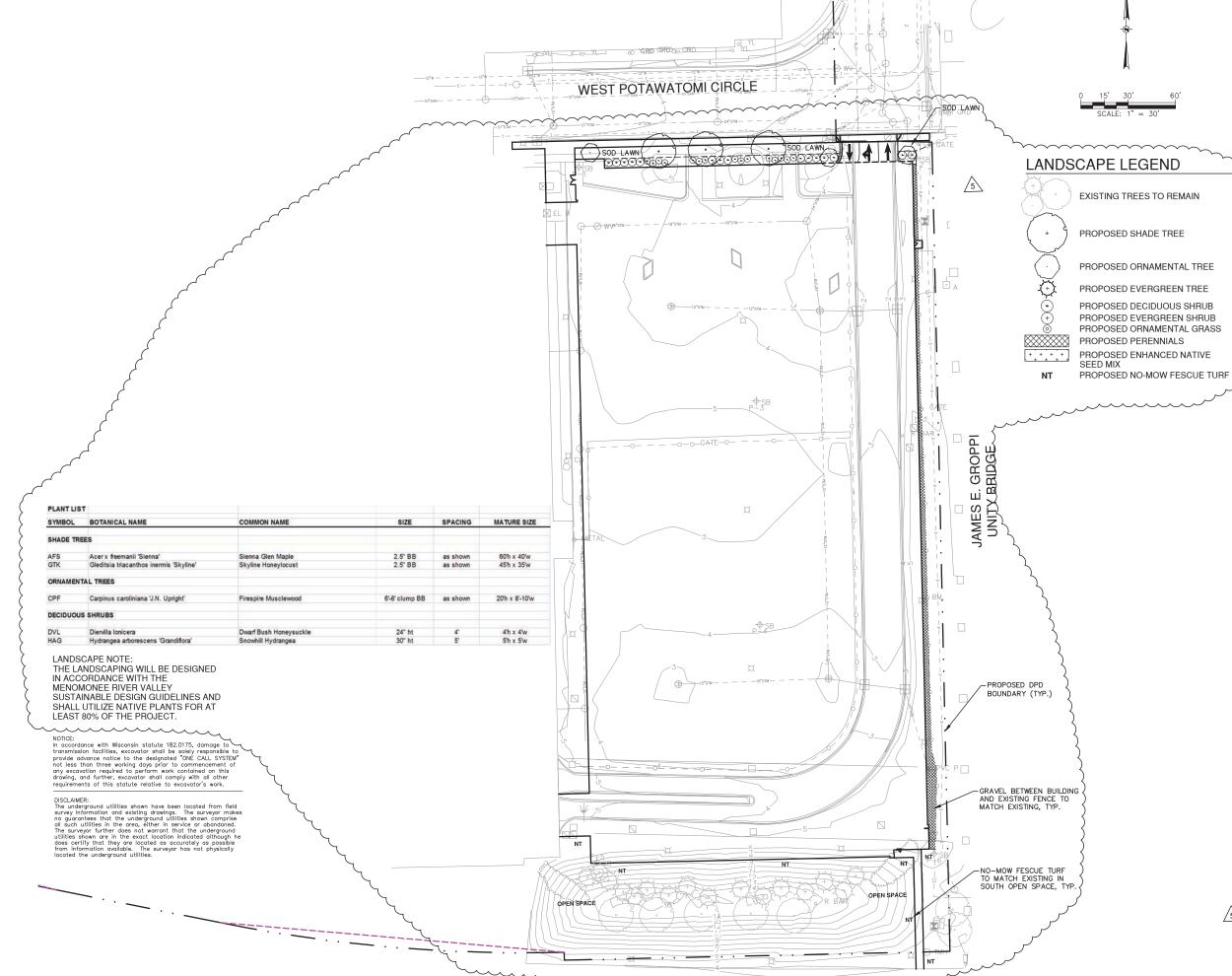
Detailed Plan Development - Hotel and Parking Structure Addition

Sheet Title

PROPOSED HOTEL LANDSCAPE PLAN

Sheet Number

DISCLAIMER:
The underground utilities shown have been located from field survey information and existing drawings. The surveyor makes no guarantees that the underground utilities shown comprise all such utilities in the area, either in service or obandoned. The surveyor further does not warrant that the underground utilities shown are in the exact location indicated although he does certify that they are located as accurately as possible from information available. The surveyor has not physically located the underground utilities.





St. Anthony Main 201 Main St. SE Suite 325 Minneapolis, MN 55414

Tel: 612 379 3400 Fax: 612 379 4400

www.cuningham.com

Consultant

No. Date

GREENFIRE

Description

03/27/12 PIC / AIC: Checked By: 11-0033

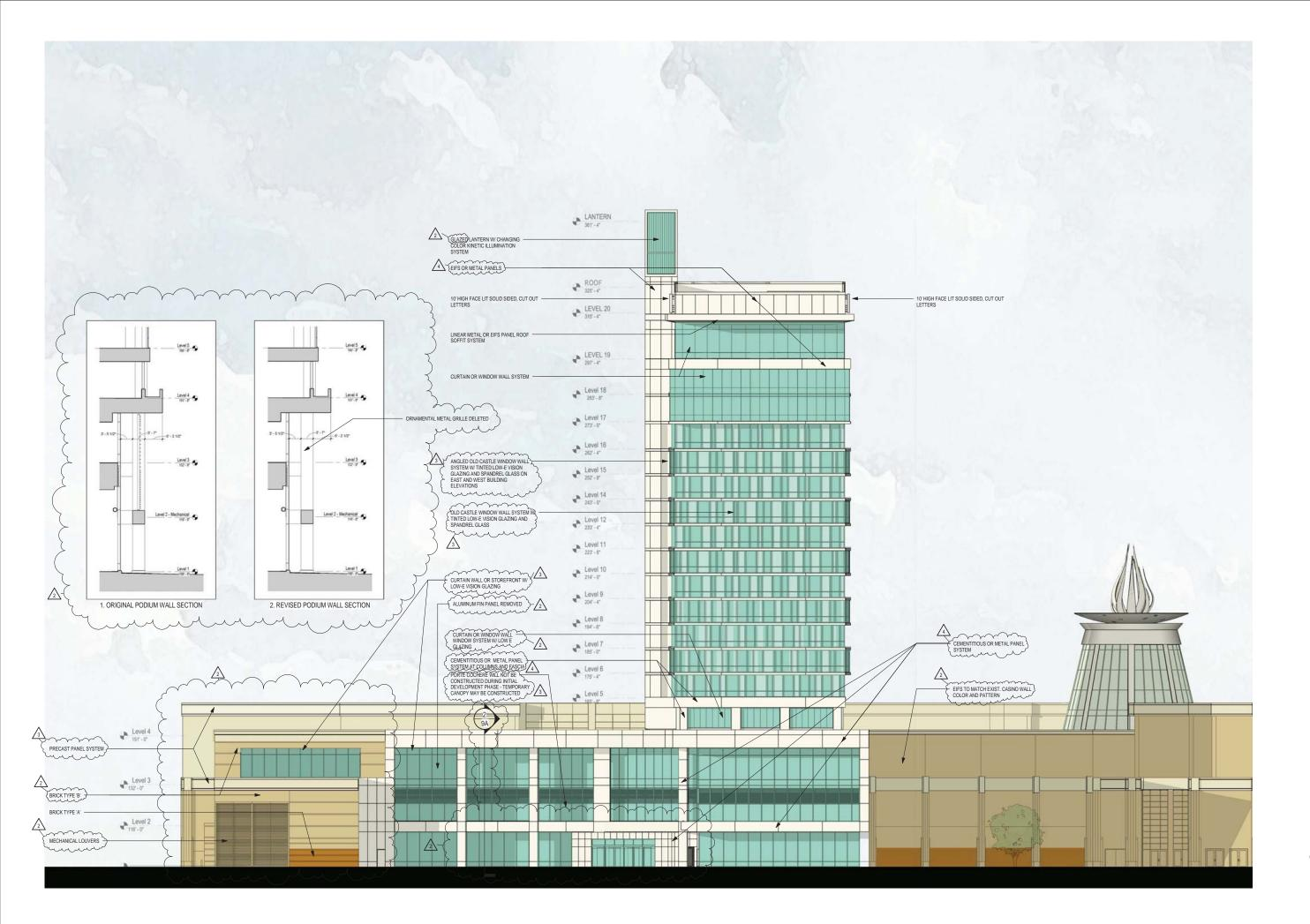
Project Title

Detailed Plan Development - Hotel and Parking Structure Addition

Sheet Title

PROPOSED PARKING STRUCTURE LANDSCAPE PLAN

Sheet Number





Cuningham Group Architecture, P.A.

St. Anthony Main 201 Main St. SE Suite 325 Minneapolis, MN 55414

Tel: 612 379 3400 Fax: 612 379 4400

www.cuningham.com





GREENFIRE

- No.
 Date
 Descri

 2
 04/04/13 Revision #2

 3
 04/18/13 Revision #3

 4
 04/22/13 Revision #4

| Document Phase: | DD |
|-----------------|------------|
| Date: | 03/27/2012 |
| PIC / AIC: | JWC |
| Drawn By: | Author |
| Checked By: | Checker |
| Comm. No.: | 11-0033 |

POTAWATOMI HOTEL PHASE 1

Sheet Title

Proposed North Building Elevation -Hotel







St. Anthony Main 201 Main St. SE Suite 325 Minneapolis, MN 55414

Tel: 612 379 3400 Fax: 612 379 4400



GREENFIRE

 No.
 Date
 Descri

 2
 04/04/13 Revision #2

 3
 04/18/13 Revision #3

 4
 04/22/13 Revision #4

| Document Phase: | DD |
|-----------------|------------|
| Date: | 03/27/2012 |
| PIC / AIC: | JWC |
| Drawn By: | Author |
| Checked By: | Checker |
| Comm. No.: | 11-0033 |
| Project Title | |

POTAWATOMI HOTEL PHASE 1

Sheet Title

Proposed East Building Elevation - Hotel







Cuningham Group Architecture, P.A.

St. Anthony Main 201 Main St. SE Suite 325 Minneapolis, MN 55414

www.cuningham.com



GREENFIRE



 No.
 Date
 Description

 2
 04/04/13 Revision #2

 4
 04/22/13 Revision #4

| Project Title | |
|-----------------|------------|
| Comm. No.: | 11-0033 |
| Checked By: | Checker |
| Drawn By: | Author |
| PIC / AIC: | JWC |
| Date: | 03/27/2012 |
| Document Phase: | DD |

POTAWATOMI HOTEL PHASE 1

Sheet Title

Proposed South Building Elevation -Hotel







Cuningham Group Architecture, P.A.

St. Anthony Main 201 Main St. SE Suite 325 Minneapolis, MN 55414





GREENFIRE

 No.
 Date
 Description

 2
 04/04/13 Revision #2

 4
 04/22/13 Revision #4


| Document Phase: | DD |
|-----------------|------------|
| Date: | 03/27/2012 |
| PIC / AIC: | JWC |
| Drawn By: | Author |
| Checked By: | Checker |
| Comm. No.: | 11-0033 |
| Project Title | |

POTAWATOMI HOTEL PHASE 1

Sheet Title

Proposed West Building Elevation - Hotel







Cuningham G

St. Anthony Main 201 Main St. SE Suite 325 Minneapolis, MN

Tel: 612 379

. .





GREENFIRE

Revisio

No. Date Descriptio
2 04/04/13 Revision #2

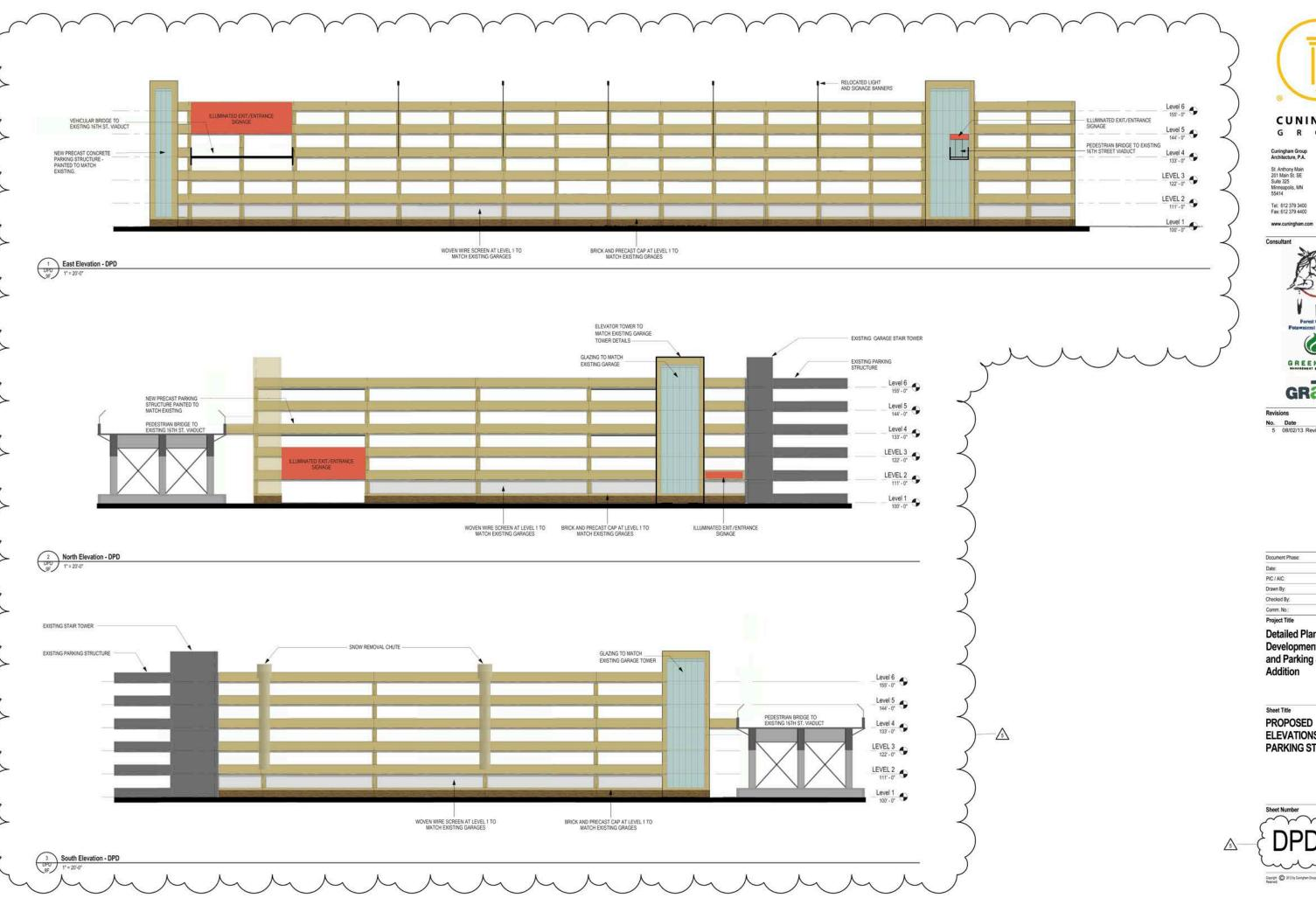
| Document Phase: | DD |
|-----------------|------------|
| Date: | 03/27/2012 |
| PIC / AIC: | JWC |
| Drawn By: | Author |
| Checked By: | Checker |
| Comm. No.: | 11-0033 |

POTAWATOMI HOTEL PHASE 1

Sheet Title

Proposed Hotel Perspective











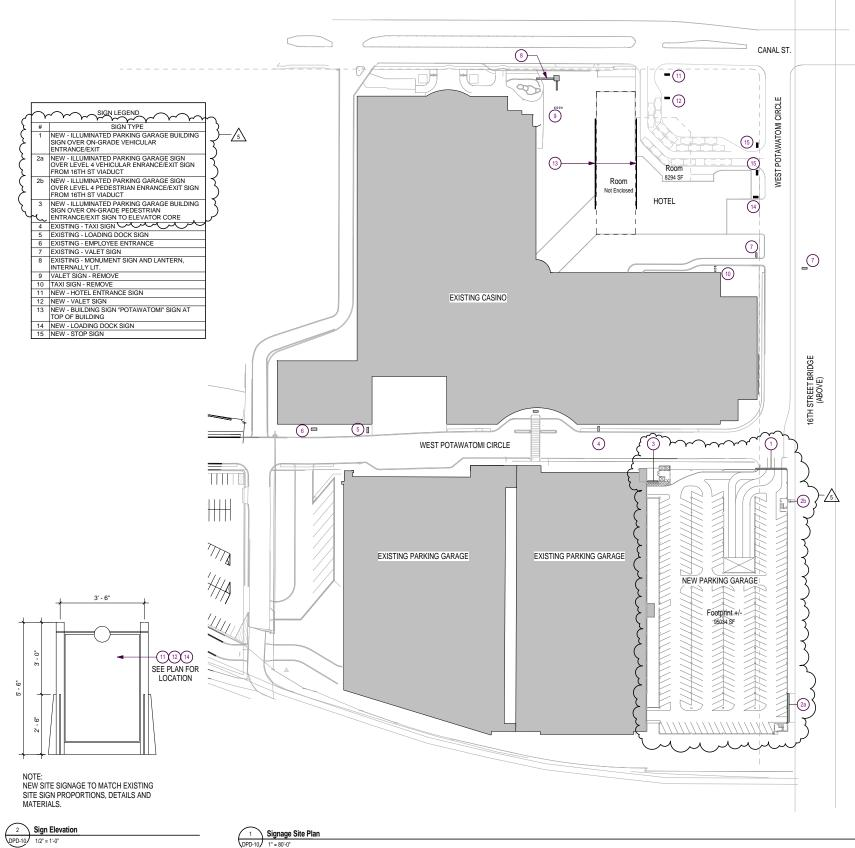
| Document Phase: | SE |
|-----------------|----------|
| Date: | 02/13/12 |
| PIC / AIC: | JWC |
| Drawn By: | Author |
| Checked By: | Checker |
| Comm. No.: | 11-0033 |

Detailed Plan Development - Hotel and Parking Structure Addition

PROPOSED ELEVATIONS -PARKING STRUCTURE









Cuningham Group Architecture, P.A.

St. Anthony Main 201 Main St. SE Suite 325 Minneapolis, MN 55414

Tel: 612 379 3400 Fax: 612 379 4400

www.cuningham.com





 No.
 Date
 Description

 1
 02/23/12 City Comments

 5
 08/02/13 Revision #5

| 11-0033 |
|----------|
| Checker |
| Autho |
| JWC |
| 02/13/12 |
| SD |
| |

Detailed Plan Development - Hotel and Parking Structure Addition

Sheet Title

PROPOSED SITE SIGNAGE AND **DETAILS PLAN**

