MSOE Parking Structure & Soccer Field •\$28 million investment in the Park East Corridor •Located at Broadway, Knapp & Market Street •750+ parking structure

- •Collegiate Soccer Field
- •50,000 sq ft of Commercial Space

BMO Harris Parking re-configuration •167 stalls relocated after 5 years(220 existing)

# Public Open Space •26,000 square feet green space

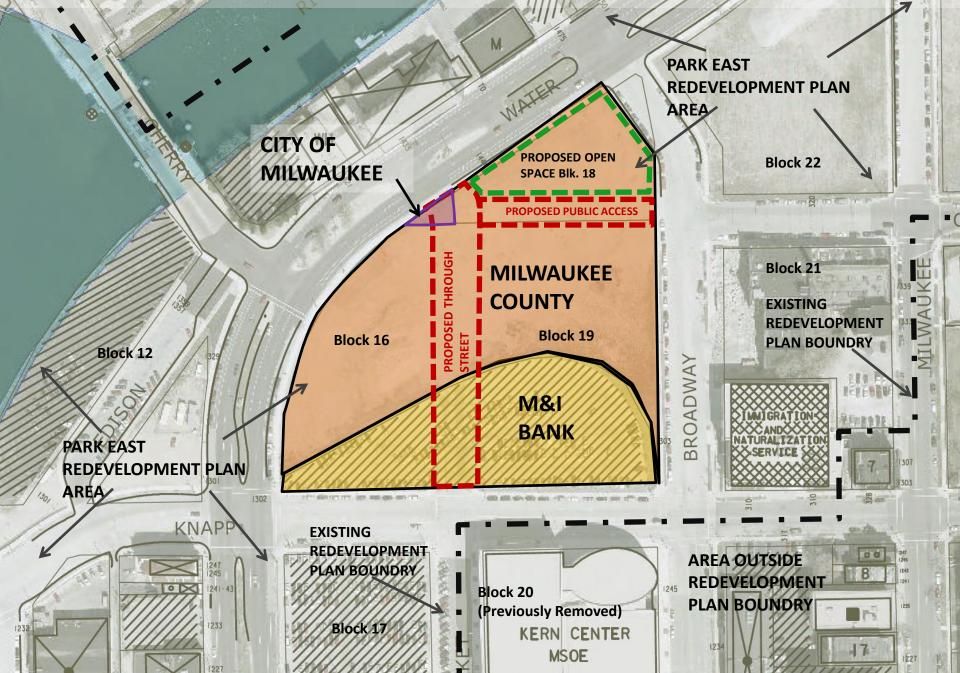
# MSOE Parking Structure & Soccer Field



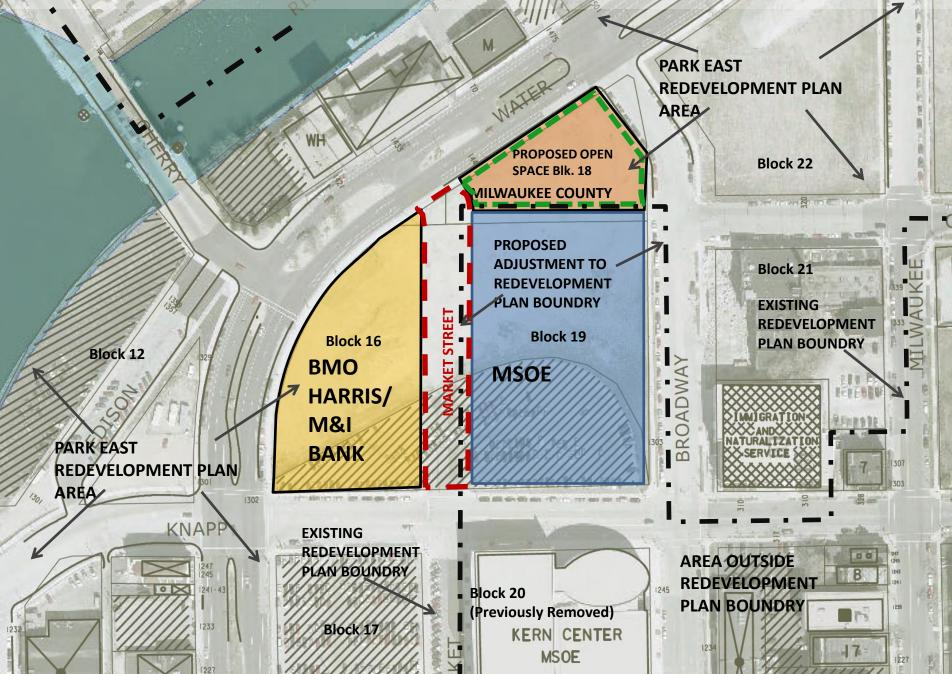
## **Collegiate Soccer Field**



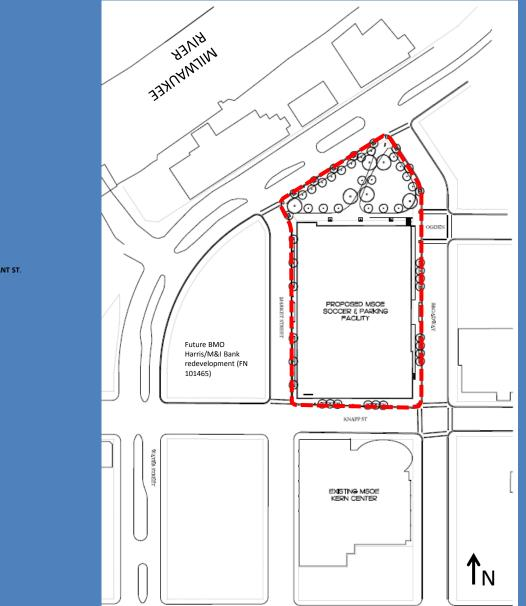
#### **CURRENT OWNERSHIP and BOUNDARIES**



#### **PROPOSED OWNERSHIP and BOUNDARIES**



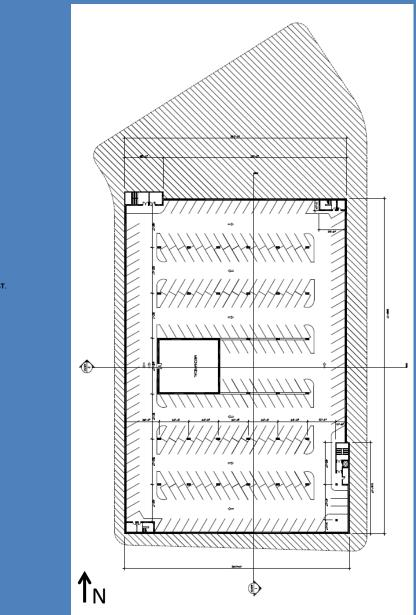
#### MSOE DPD Site Plan



PLEASANT ST.

, N

#### **MSOE DPD** Lower Level Plan



PLEASANT ST.

#### **MSOE DPD** Market Street Level Plan



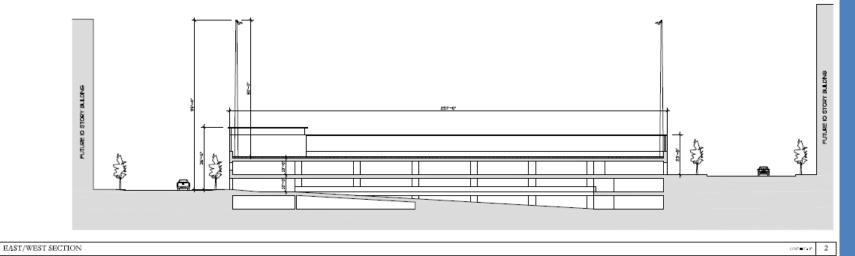
#### **MSOE DPD** Broadway Street Level Plan

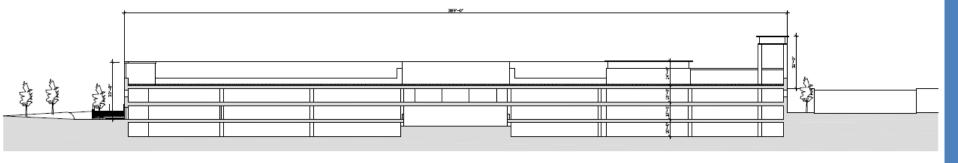


#### MSOE DPD Field Level Plan



#### **MSOE DPD** Sections



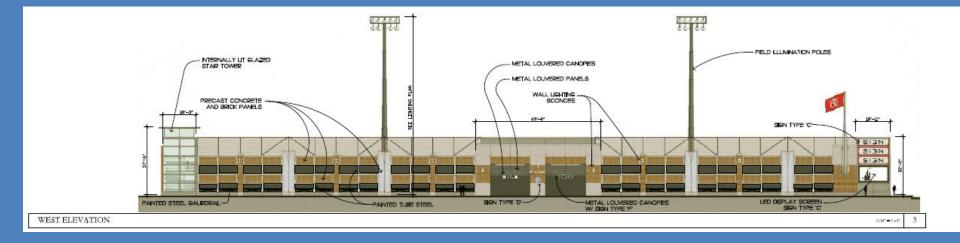


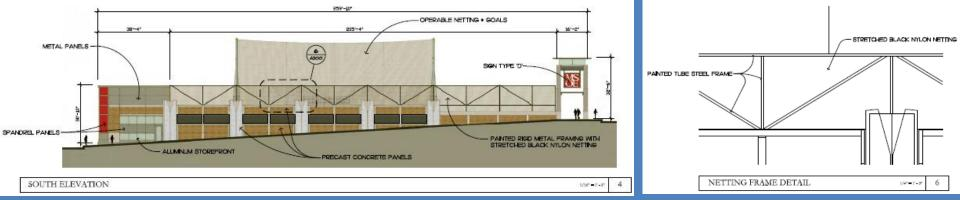
NORTH/SOUTH SECTION

1/10"=1-0"

#### **MSOE DPD** Elevations

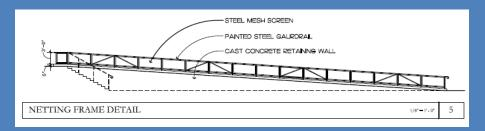


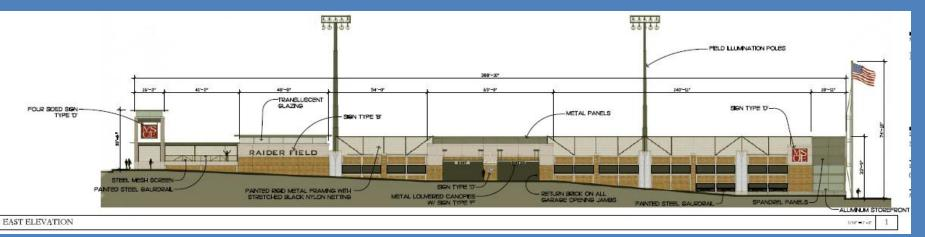


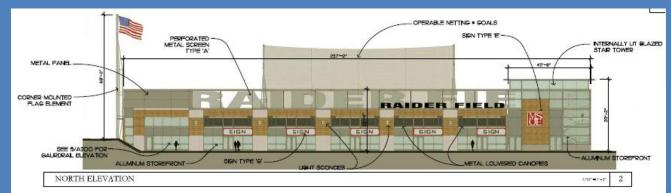


#### **MSOE DPD** Elevations

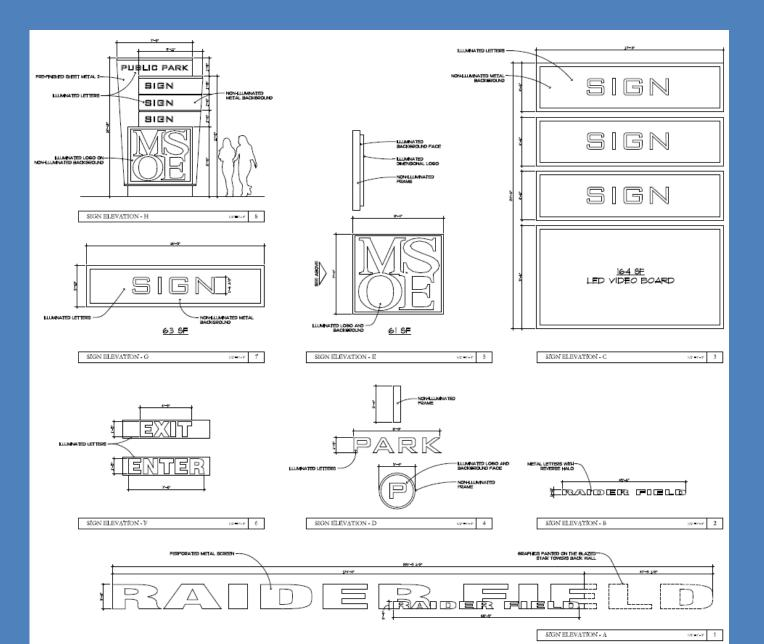




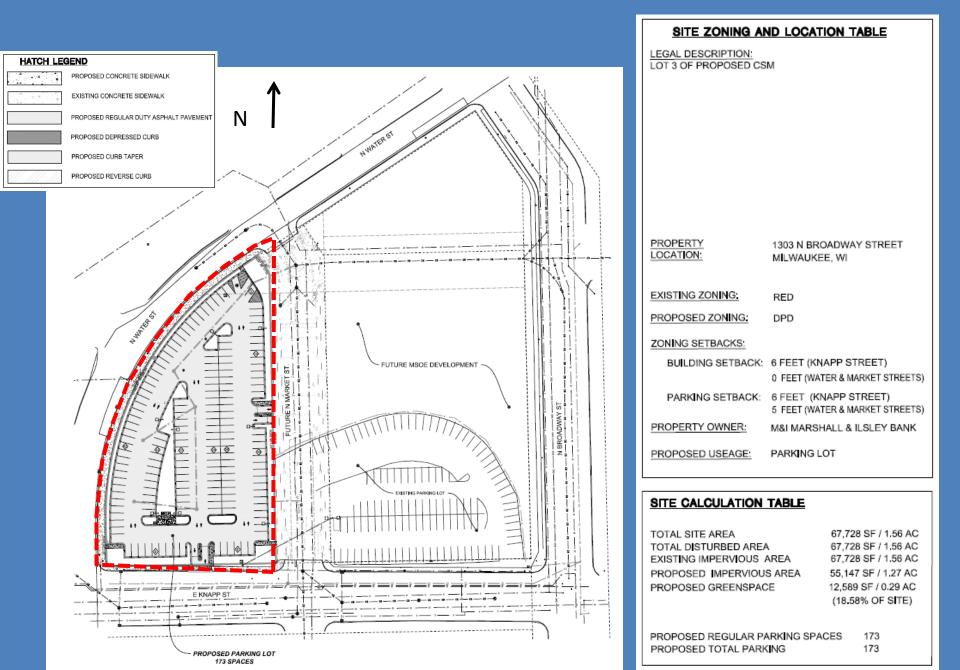




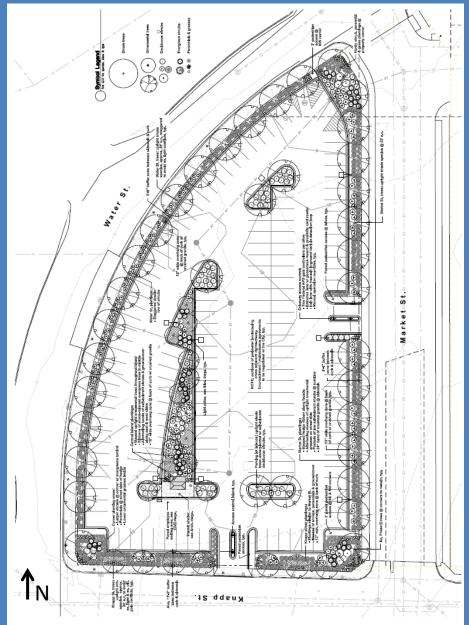
# **MSOE DPD** Signage



#### **BMO Harris DPD** Site Plan



# BMO Harris DPD Landscape Plan – Phase 3, Built Out



#### Land Division

#### CERTIFIED SURVEY MAP NO. \_

BEING A DIVISION OF LOTS 1, 2, 3, 4, 5 AND 6, IN BLOCK 145, AND THE NORTHERLY ½ OF VACATED OGDEN AVENUE AND THAT PART OF VACATED MARKET STREET ADJOINING SAID BLOCK AND LOTS 1, 2, 3, 4, 5, 7, 8, 9, 10, 11 AND 12 IN BLOCK 149 AND THAT PORTION OF VACATED OGDEN AVENUE AND THAT PART OF VACATED MARKET STREET ADJOINING SAID BLOCK AND LOTS 1, 2, 3, 4, 5, 6, 10, 11 AND 12 IN BLOCK 150 AND THE SOUTHERLY ½ OF VACATED OGDEN AVENUE AND THE EASTERLY ½ OF VACATED MARKET STREET ADJOINING SAID BLOCK ALL LOCATED IN THE SOUTHEAST ¼ OF THE SOUTHEAST ¼ OF SECTION 20, TOWN 7 NORTH, RANGE 22 EAST, IN THE CITY OF MILWAUKEE, MILWAUKEE COUNTY, WISCONSIN.

