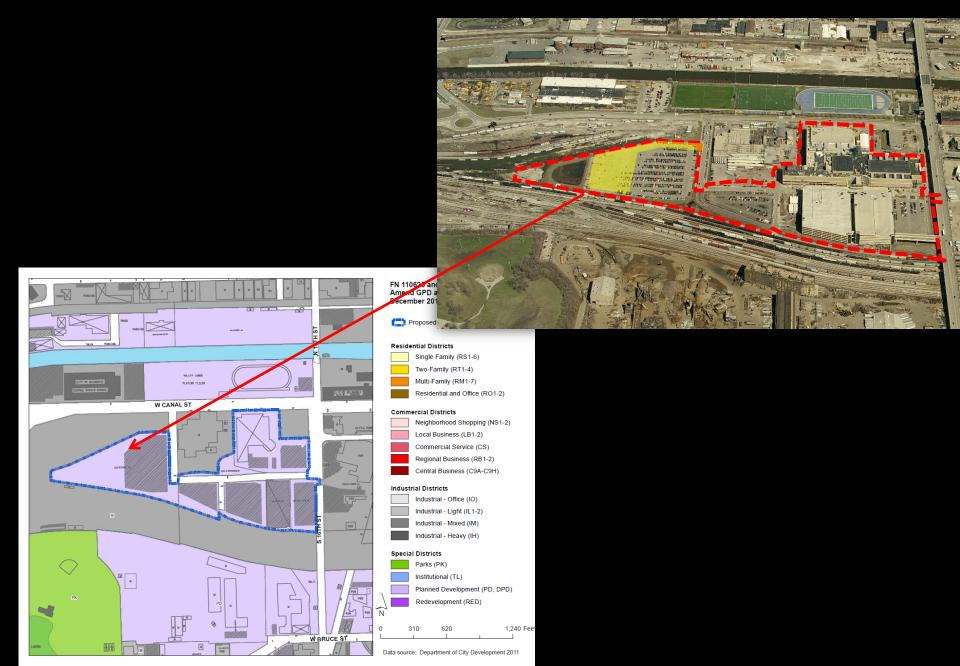
Forest County Potawatomi Legacy District GPD and DPD



Forest County Potawatomi Legacy District GPD Existing Context





North View from Biogas Generation Site





East - Northeast View from Biogas Generation Site

Forest County Potawatomi Legacy District GPD Existing Context



South View from Biogas Generation Site



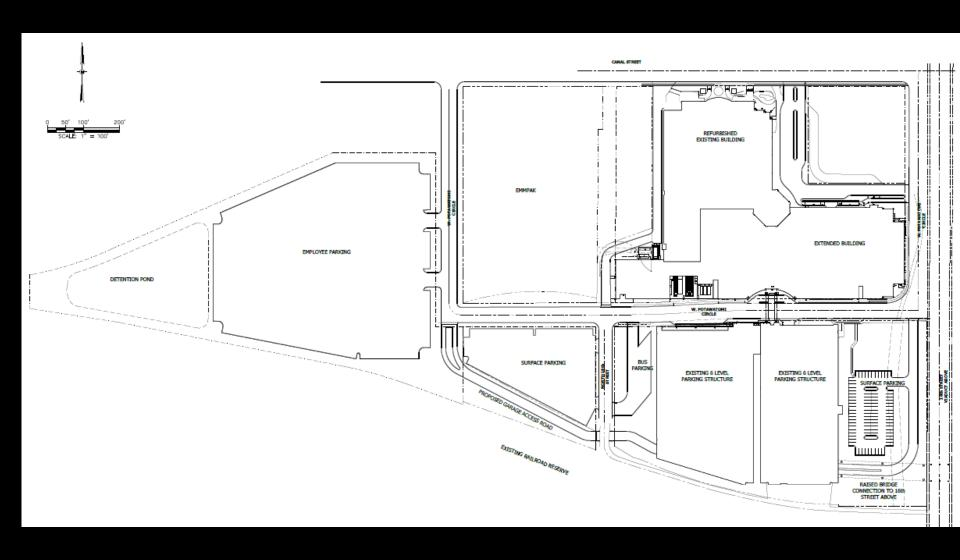
Southwest View from Biogas Generation Site



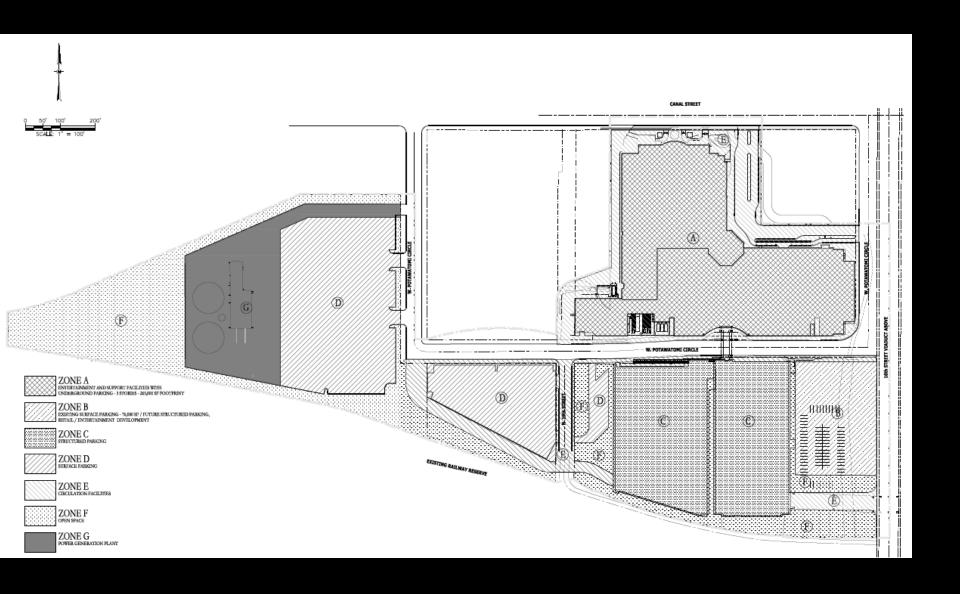


West View from Biogas Generation Site

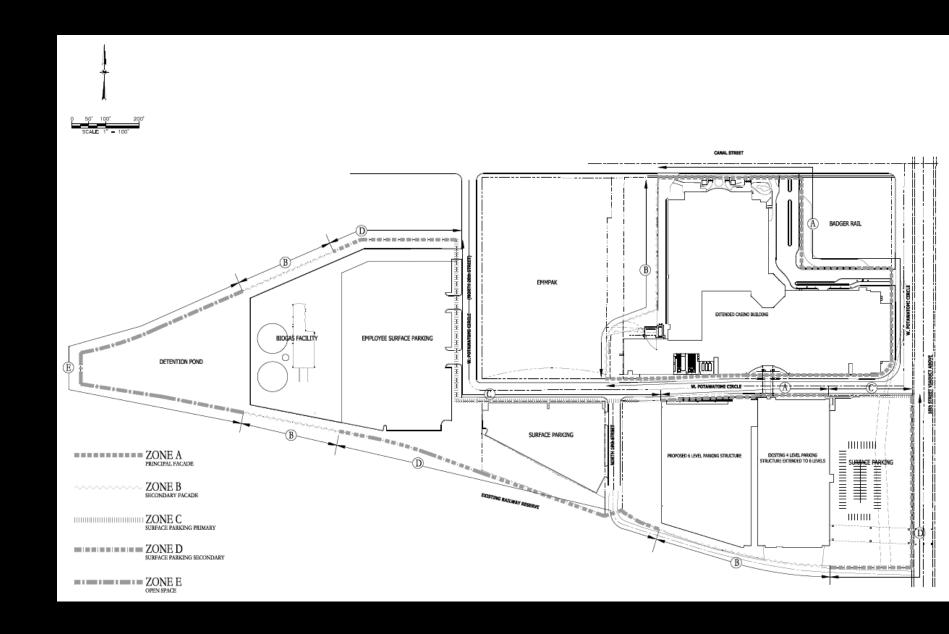
Forest County Potawatomi Legacy District GPD Existing Facilities Site Plan



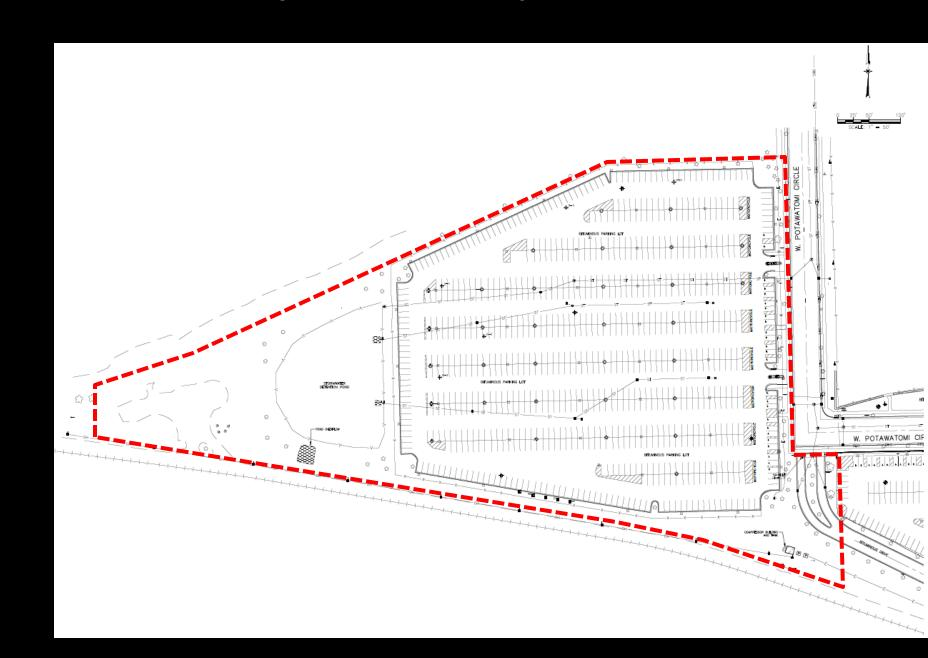
Forest County Potawatomi Legacy District GPD Proposed Building and Parking Site Plan



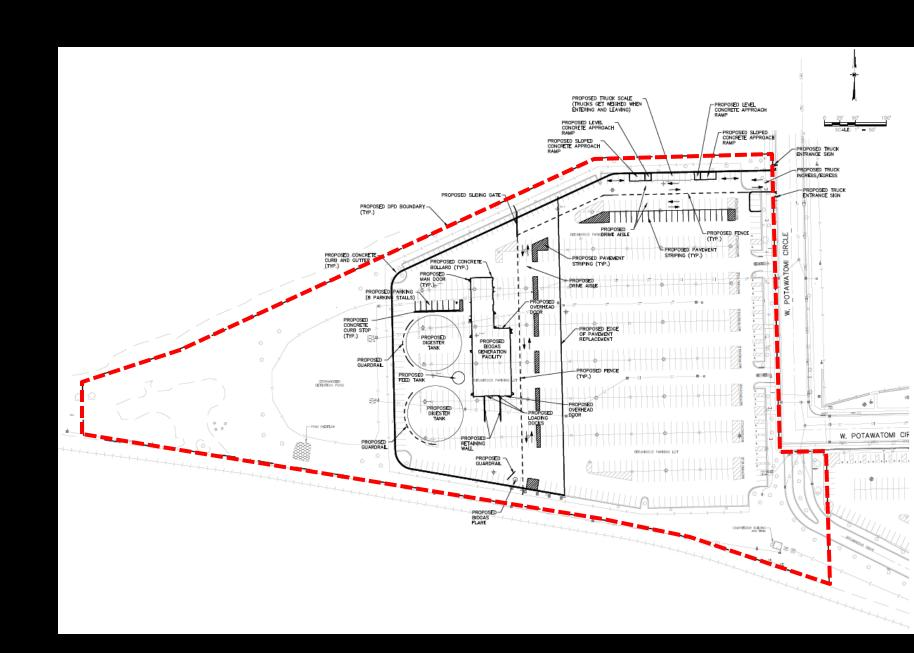
Forest County Potawatomi Legacy District GPD Proposed Perimeter and Façade Standards



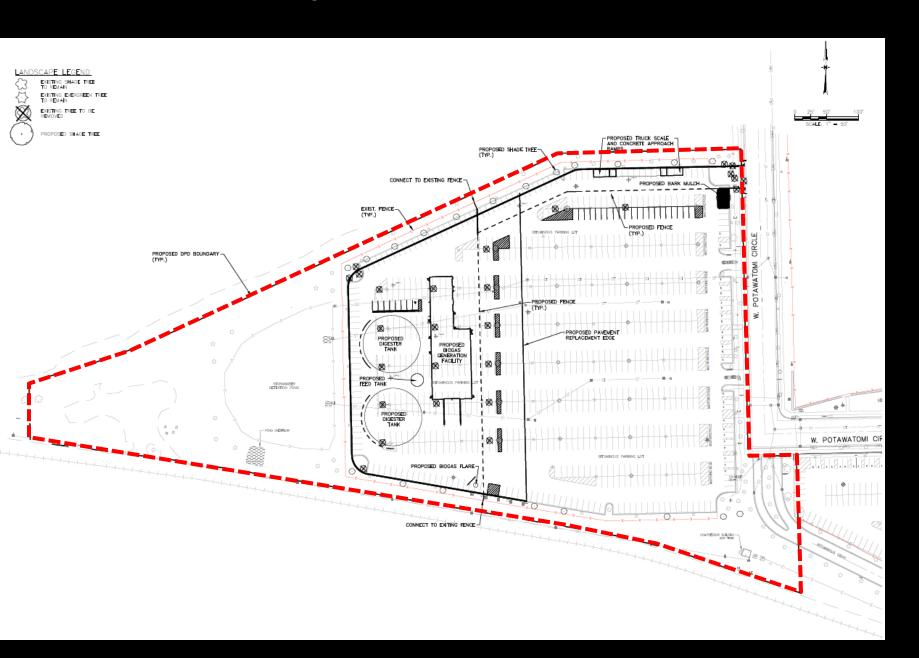
Forest County Potawatomi Legacy District DPD Existing Facilities Site Plan



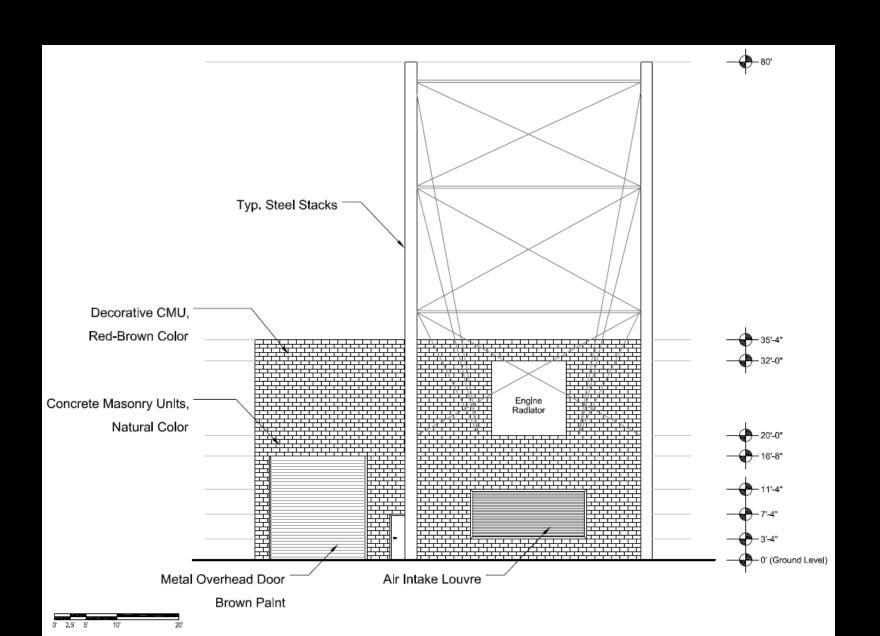
Forest County Potawatomi Legacy District DPD Proposed Building and Parking Site Plan



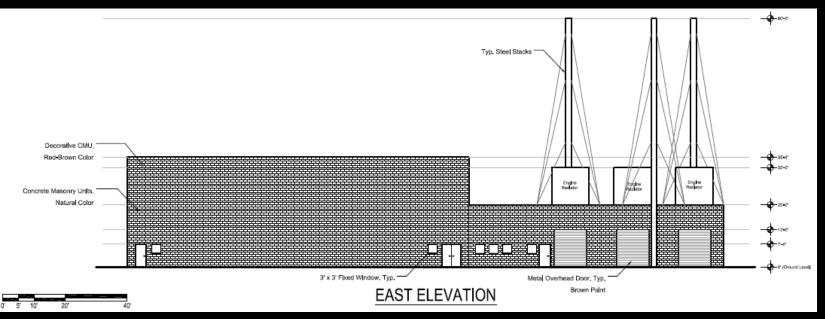
Forest County Potawatomi Legacy District DPD Proposed Landscape Plan

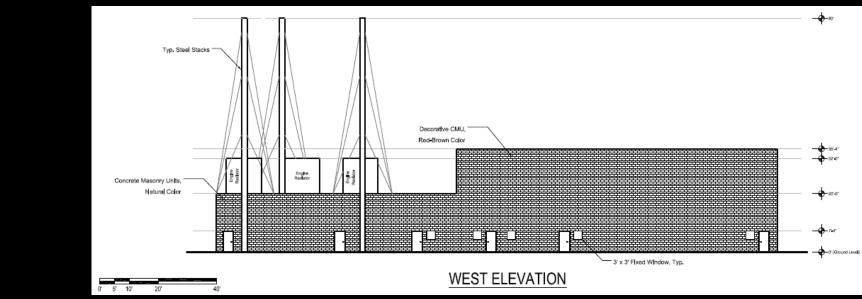


Forest County Potawatomi Legacy District DPD Proposed North Elevation

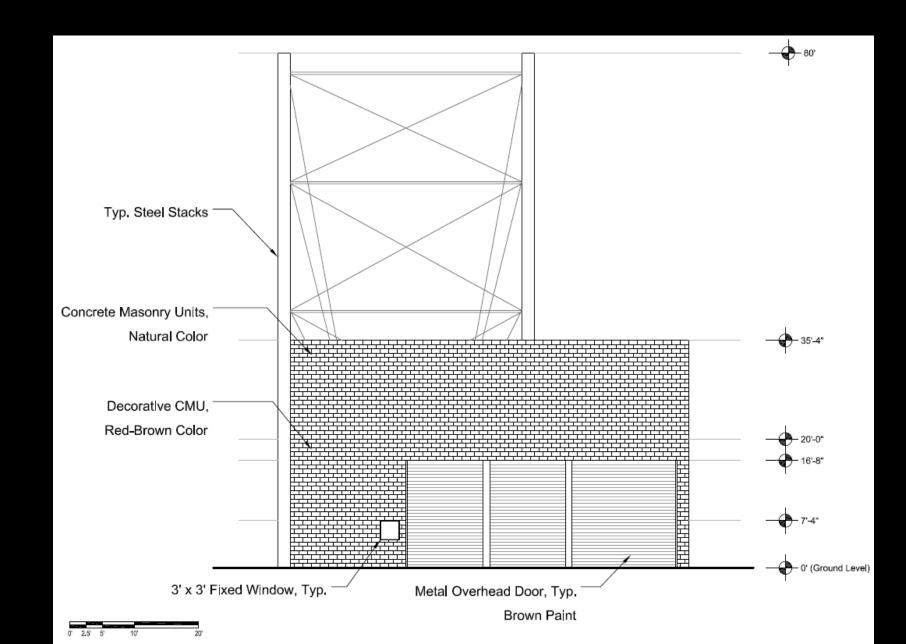


Forest County Potawatomi Legacy District DPD Proposed East & West Elevations

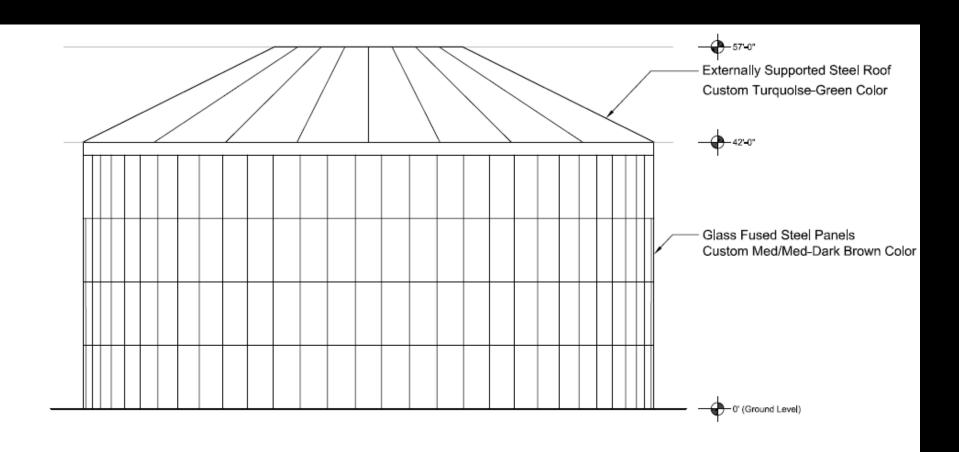




Forest County Potawatomi Legacy District DPD Proposed South Elevation

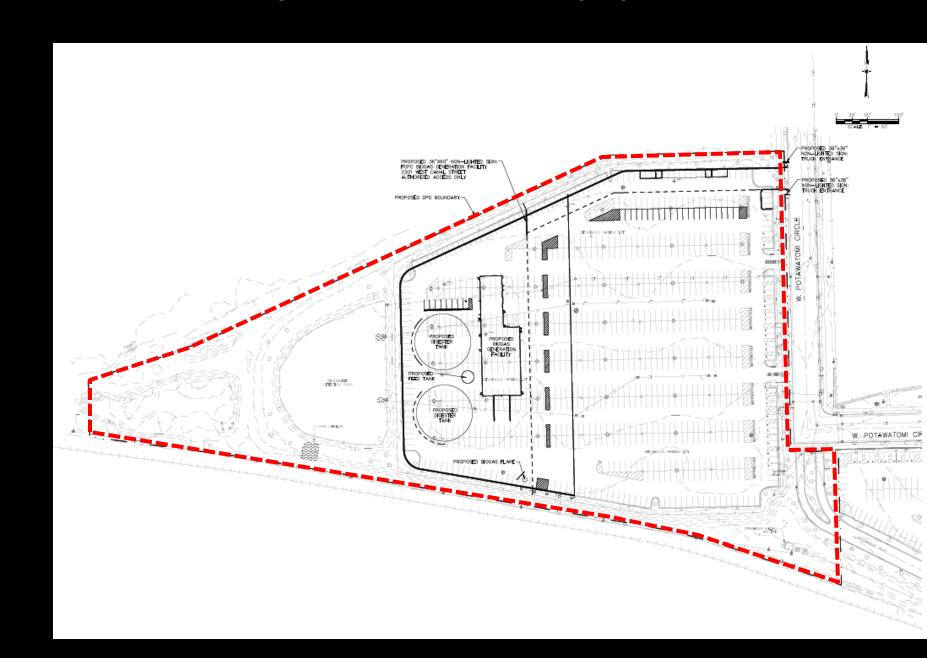


Forest County Potawatomi Legacy District DPD Proposed Digester Tank Elevation





Forest County Potawatomi Legacy District DPD Proposed Signage Plan









Eye Level View from W. Potawatomi Cir.





Eye Level from W. Canal St. and W. Potawatomi Cir. (Example CP Rail Obstructions Shown)



(No CP Rail Obstructions Shown)



