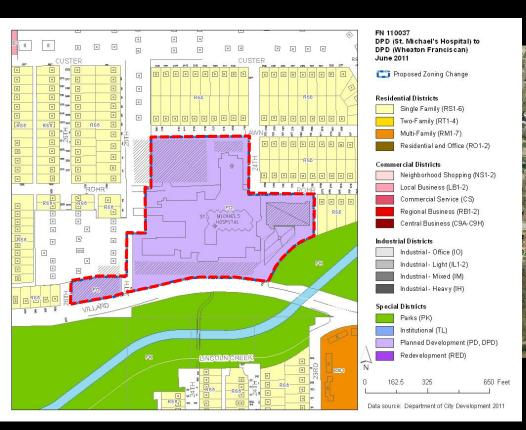
File No. 110037. A substitute ordinance relating to the change in zoning from Detailed Planned Development known as St. Michael's Hospital, to Detailed Planned Development known as Wheaton Franciscan, on land located on the north side of West Villard Avenue, generally east of North 25th Street, in the 1st Aldermanic District. This zoning change was applied for by Wheaton Franciscan, and will permit the construction of a new Family Care Center, which will replace the existing center currently operating on the former St. Michael's Hospital property.





#### **Wheaton Franciscan** *Existing Context*



### **Wheaton Franciscan** *Existing Site Photos*

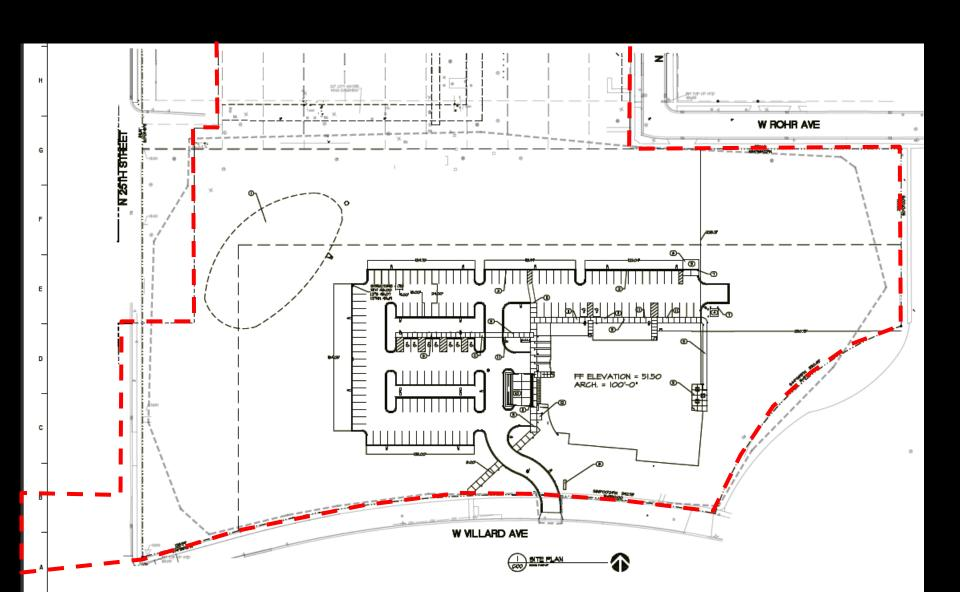




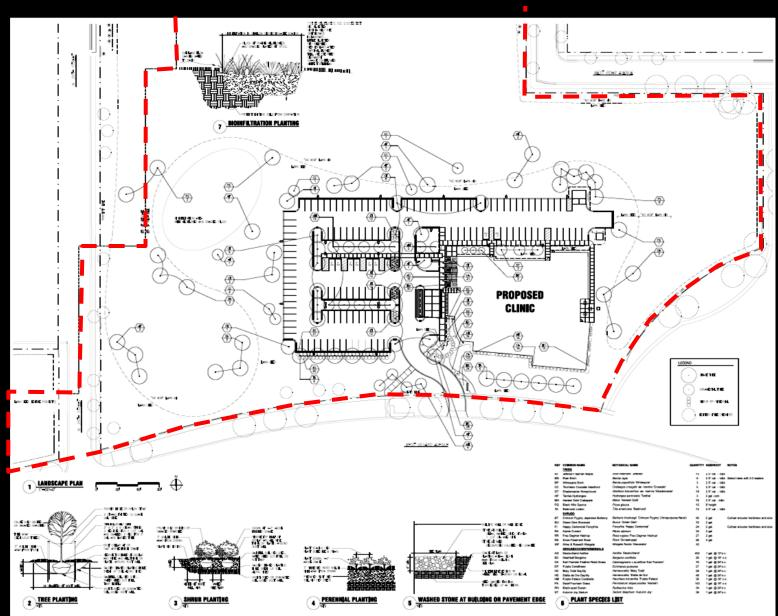




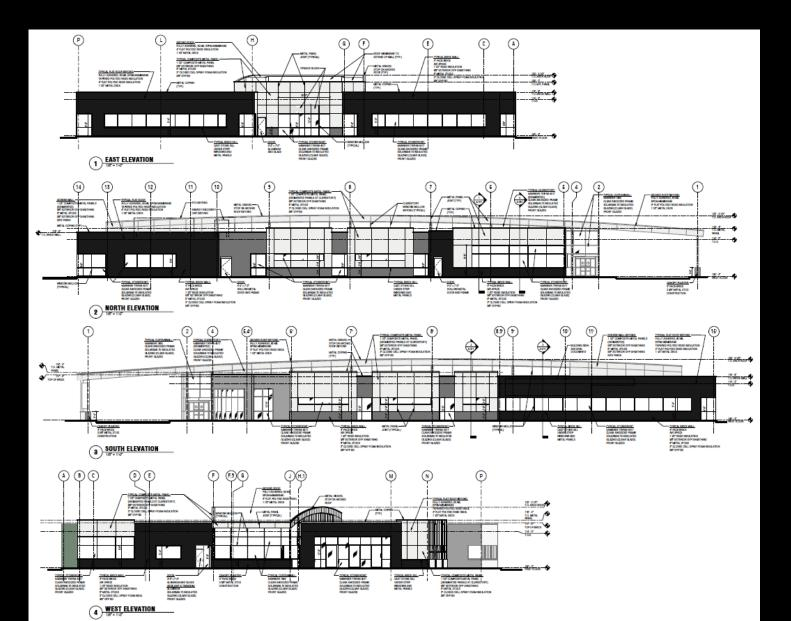
**Wheaton Franciscan** Site Plan



### **Wheaton Franciscan** *Landscape Plan*



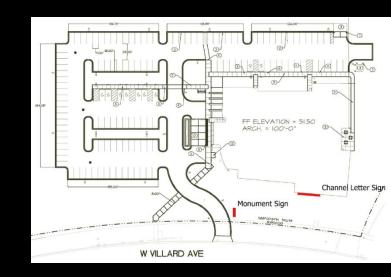
#### **Wheaton Franciscan** *Elevations*



#### Wheaton Franciscan Signage



Above: Channel Letter Wall Sign



120 volt photo cell UL listed LED Illumination Wheaton Franciscan St. Joseph



Right: Monument Sign

Wheaton Franciscan St. Joseph Family Care Center Monument Sign Visual

2400 W. Villard Ave

Wheaton Franciscan

### **Wheaton Franciscan** Conceptual Renderings



Left: View of entry looking East

> Right: View from parking lot looking Southeast



Below: Birds eye view looking Northeast

Below: View from Villard looking West



