

Special Event Ordinance

MCO 105-55.5-2-c: Approval or Denial of Permit

The commissioner shall issue a permit unless:

- c-1. The special event is of such a size or nature requiring the diversion of so great a number of police officers, ambulances or other emergency services as to deny reasonable emergency services to the city as a whole.
- c-2. The time, route, size and nature of the special event will unreasonably disrupt the safe and orderly use of any street or any public place, or material portion thereof, which is ordinarily subject to great congestion or traffic at the proposed time, or substantially interrupt the safe and orderly movement of other traffic.

Permit is denied and the applicant works with City departments to create an operating agreement The operating agreement is the contract between the applicant and the City which details the applicant's responsibilities:

Details needed for the permit application (route map, traffic control plan, security plan, emergency plan, notification plan, clean-up plan, mitigation of impacts on affected properties, permits with outside agencies

Timeline of payment for City services (MPD, DPW)

Indemnification and Insurance

Milestone Dates

Route Finalized 1/19/2024

Completed Permit 2/24/2024

Traffic Control Contract 3/8/2024

Insurance 3/8/2024

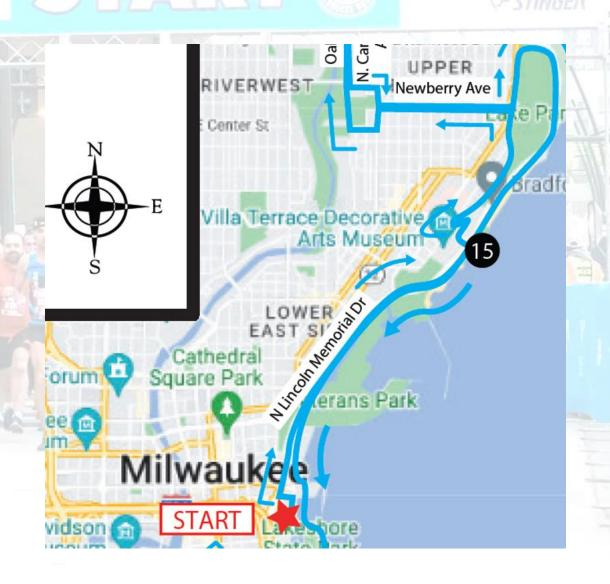
DPW and MPD Payment In Full 3/15/2024

Event Date 4/13/2024

<u>District 4</u> <u>Ald. Bauman</u>

Starts and Maier Festival Grounds

Heads north using Harbor Drive
Heads west on Clybourn Street
Heads north on Lincoln Memorial
Drive to County park lands
(Veterans Park, McKinley Park,
Bradford Beach, Lake Park)



District 3

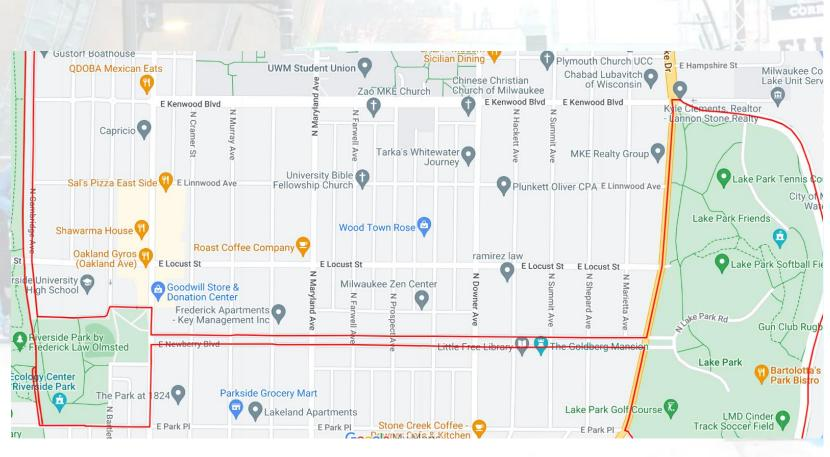
Ald. Brostoff

Exits park lands Lincoln Memorial Drive at Kenwood

Heads south on Lake Drive
Heads west on Newberry Blvd. Heads
to the Oak Leaf Trail via Oakland
Avenue, Geneva Place and Bartlett
Avenue

Heads north to Lincoln Park and back south on Oak Leaf Trail

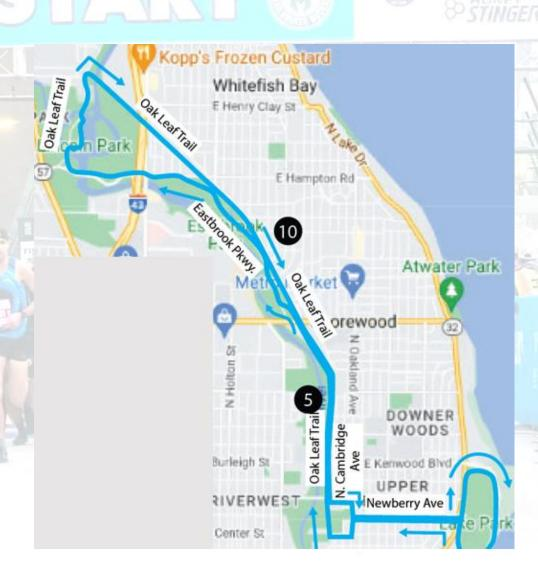
Heads back east to the lakefront using Park Place, Oakland Ave.
Newberry Blvd. Lake Drive, Wahl Ave.
Terrace Ave. to Water Tower Road



Oak Leaf Trail

Off of City streets

Travels north to Lincoln Park and back south using the Oak Leaf Trail



District 4 Ald. Bauman

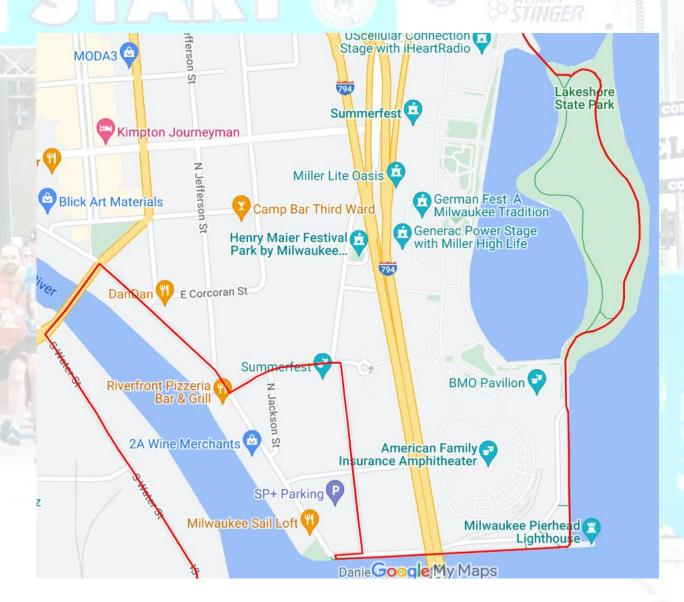
Exits County parks lands and heads south on Lincoln Memorial Drive to Clybourn

Heads east on Clybourn to the Hank Aaron State Trail on the Maier festival grounds

Exits Maier festival grounds at Summerfest Place

Heads:

West on Summerfest Place
Northwest on Erie Street
Across the Broadway Bridge

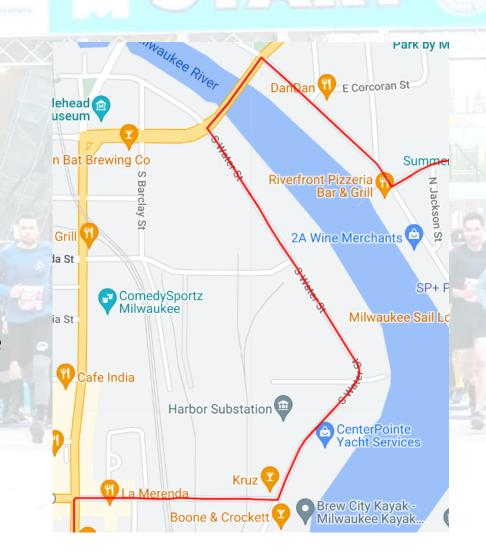


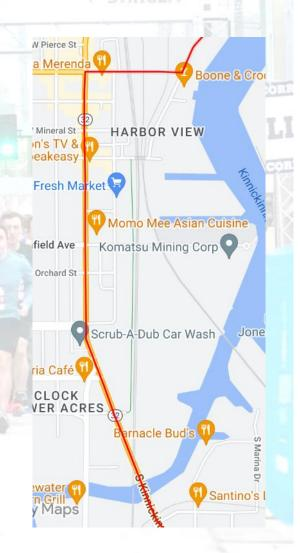
District 12 Pres. Perez

Crosses Broadway Bridge

Heads:

South on Water Street
West on National Avenue
South 1st Street
Exits district across the
Kinnickinnic Bridge





District 12 Ald. Dimitrijevic

Heads:

South on Kinnickinnic Avenue

East on Russell Avenue

South on the Oak Leaf Trail to Bay View Park

Exits Bay View Park and heads west on Oklahoma Avenue

Finishes at Humboldt Park

