File No. 230627. A substitute resolution relating to a Minor Modification to the Detailed Planned Development known as Garden Apartments for changes to the previously approved residential development at 4450 South 27th Street, located on the east side of South 27th Street, south of West Whitaker Avenue, in the 13th Aldermanic District.



File No. 230627. Context







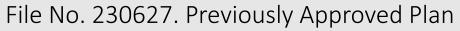


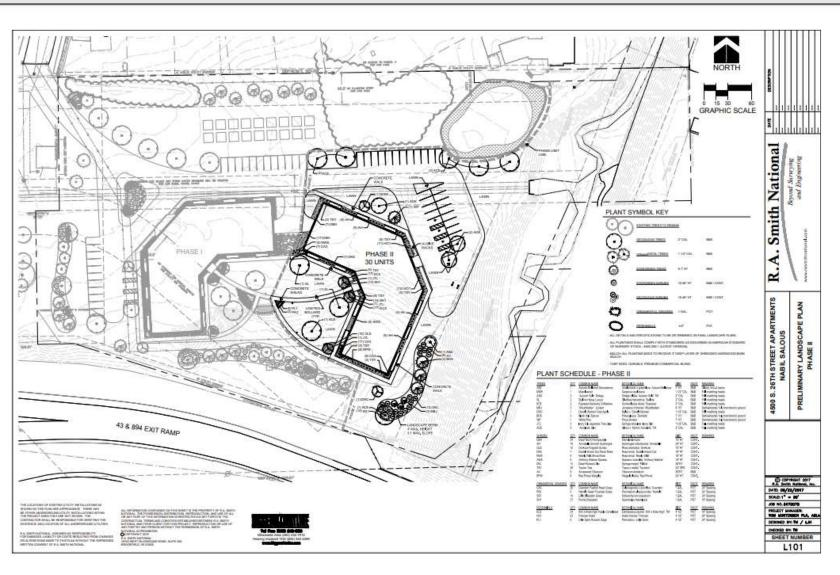
File No. 230627. Consistency with Comprehensive Plan



Southeast Side Plan

- Adopted in 2009, amended in 2017 with the South 27th Street Strategic Action Plan
- The plan recommends an increase in mixed use and denser development types to make S. 27th Street more attractive to a diverse set of patrons and visitors, and begins to transform its reputation as a primarily auto-centric corridor.
- Multi-family residential development, as a first for this corridor, is a step towards fulfilling this recommendation.
- The proposed minor modification is consistent with the Southeast Side Plan.





File No. 230627. Previously Approved Building Design



APPROXIAMETE VIEW FROM INNER COURTYARD



4500 S 26th Street Apartments - Nabil Salous ZONING CHANGE PROPOSAL

otherware first Multin Chemin Advant Multin 20417



APPROXIAMETE VIEW FROM NORTHERN PROPERTY BOUNDARY

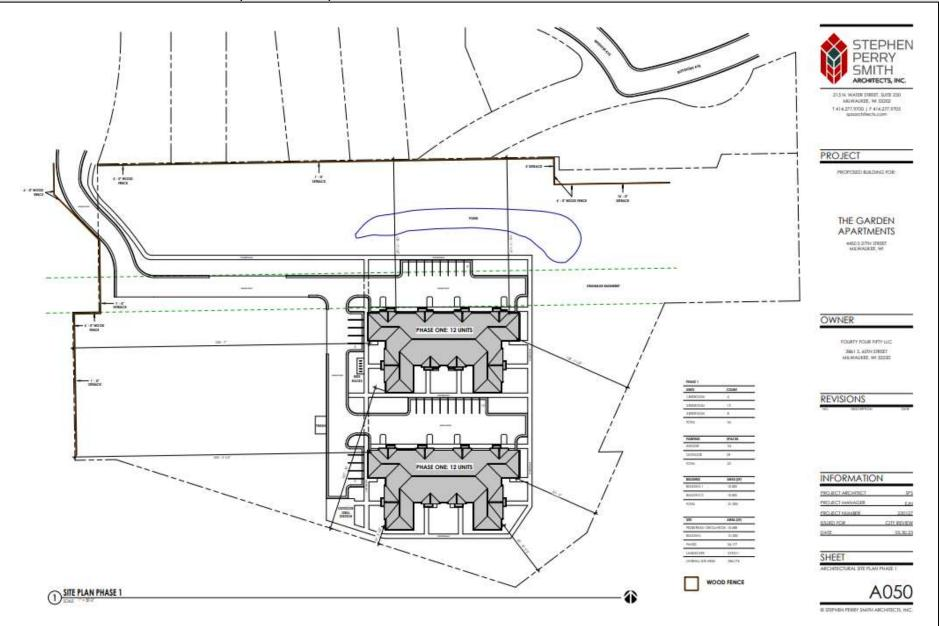


4500 S 26th Street Apartments - Nabil Salous ZONING CHANGE PROPOSAL

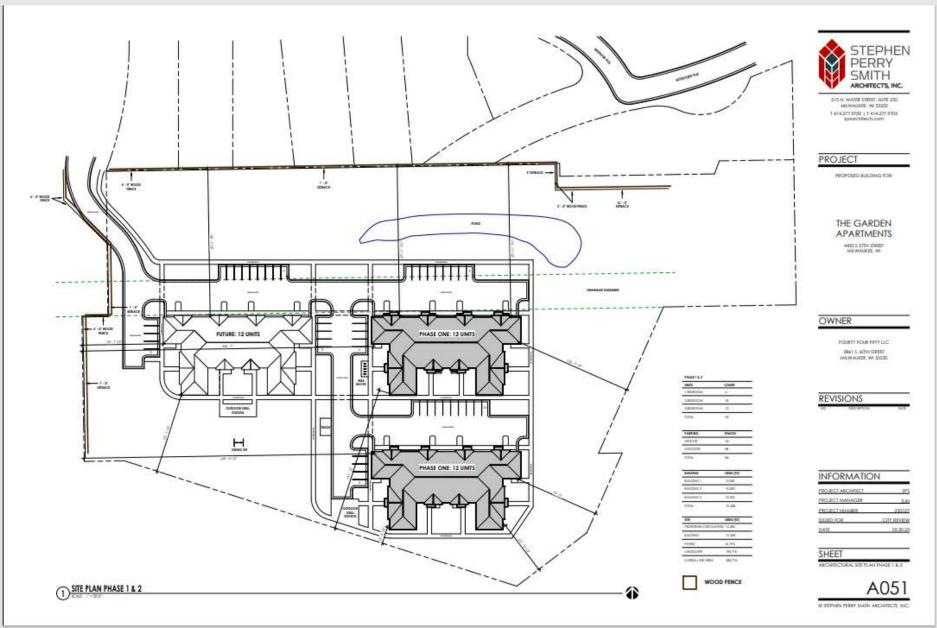
Advant	-	- 1.4	e 14	1471
22410	- H	1465	344	

A2

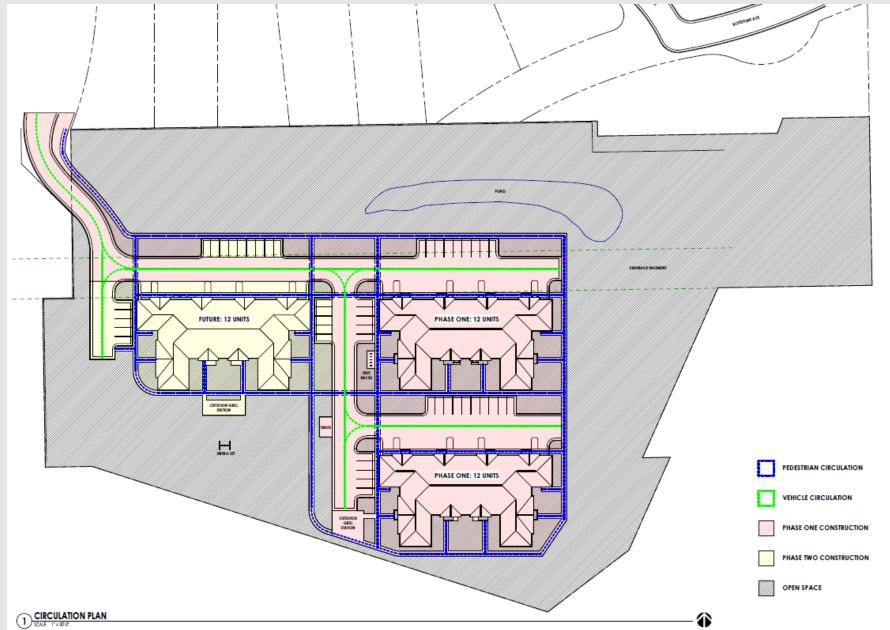
File No. 230627. Modified Site Plan (Phase 1)

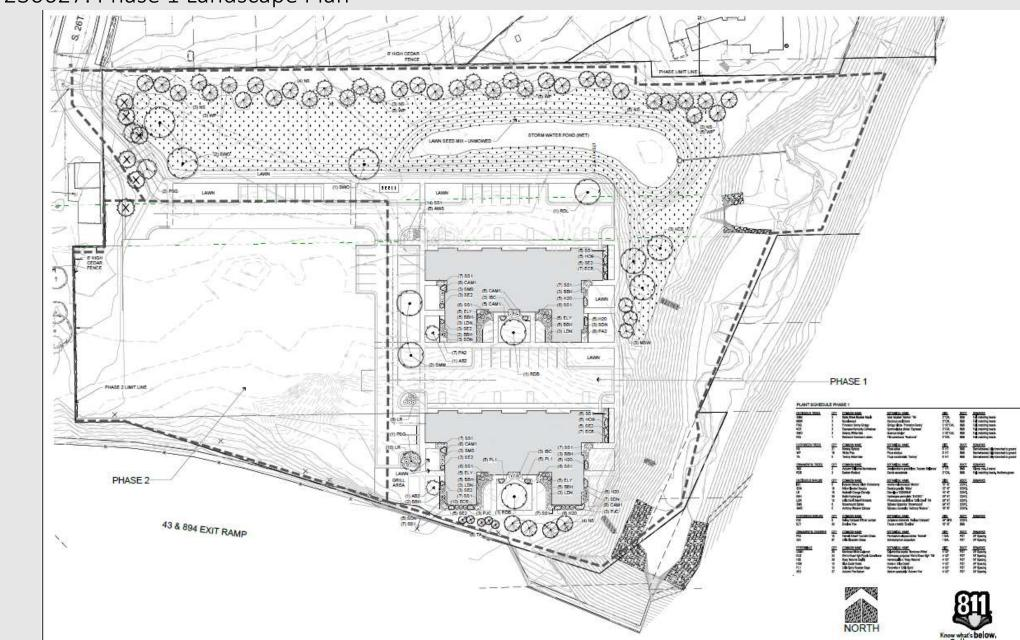


File No. 230627. Modified Site Plan (Phase 2)

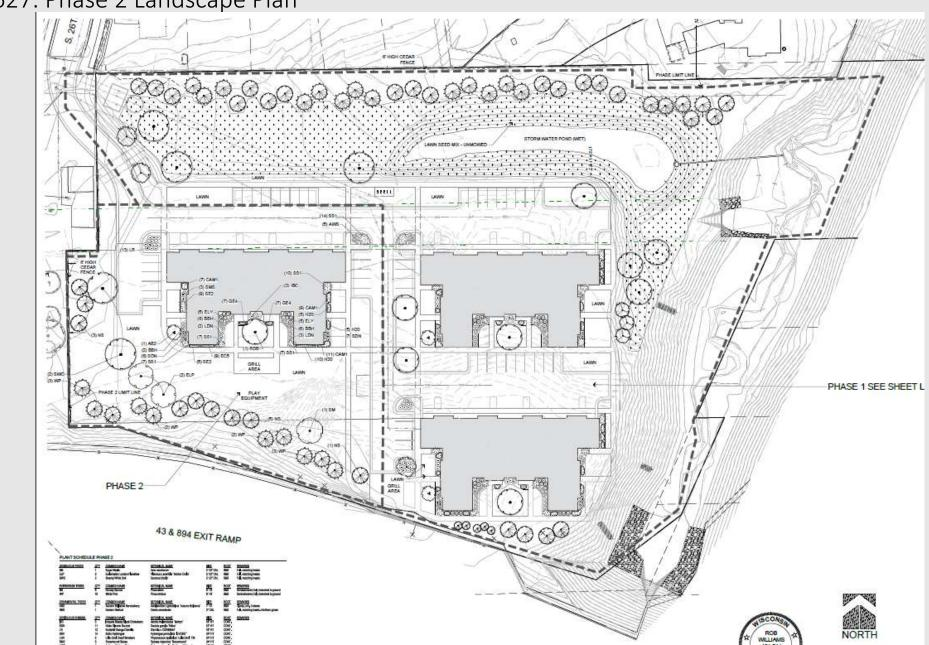


File No. 230627. Circulation Plan



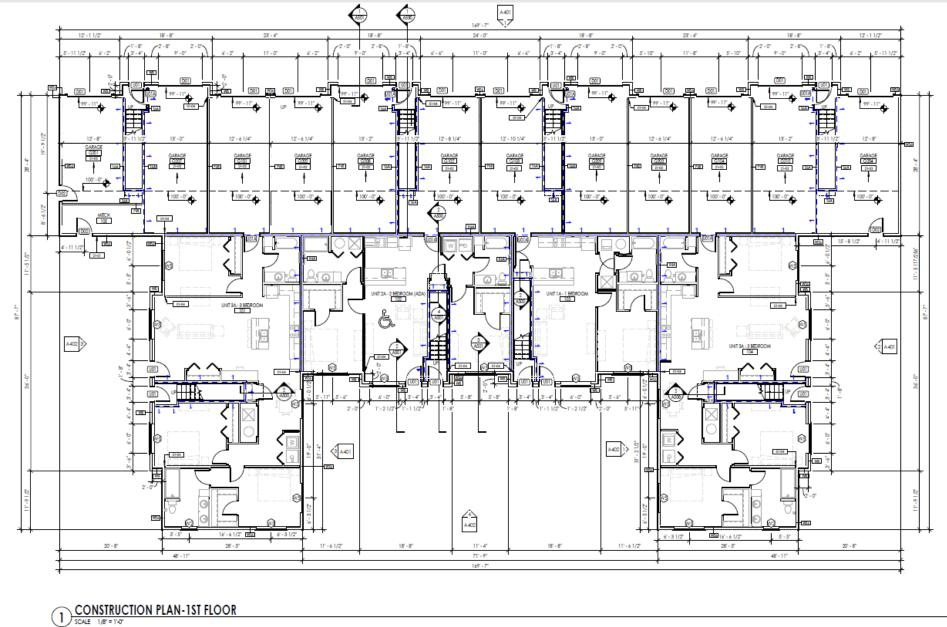


File No. 230627. Phase 1 Landscape Plan

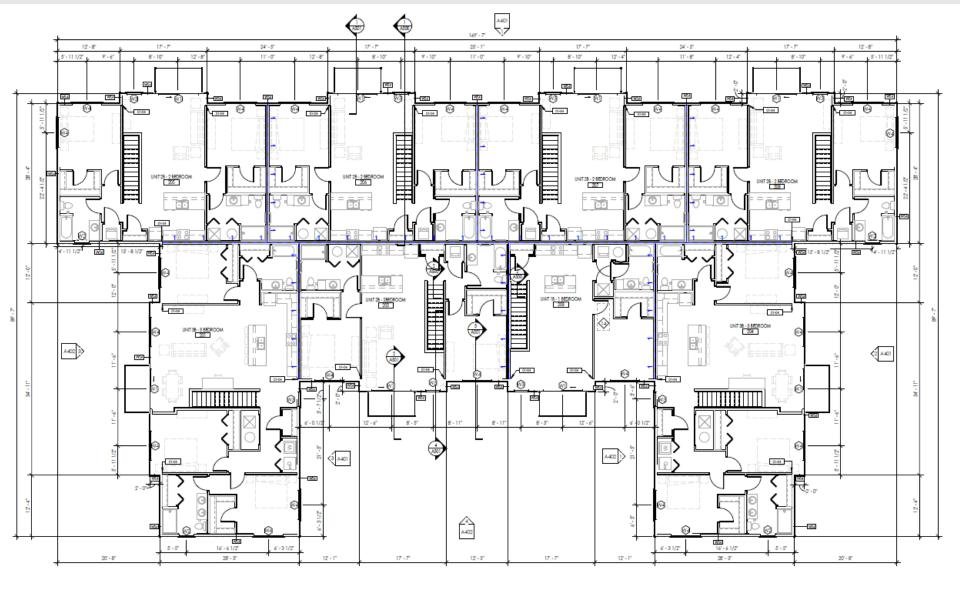


File No. 230627. Phase 2 Landscape Plan

File No. 230627. 1st Floor Plan

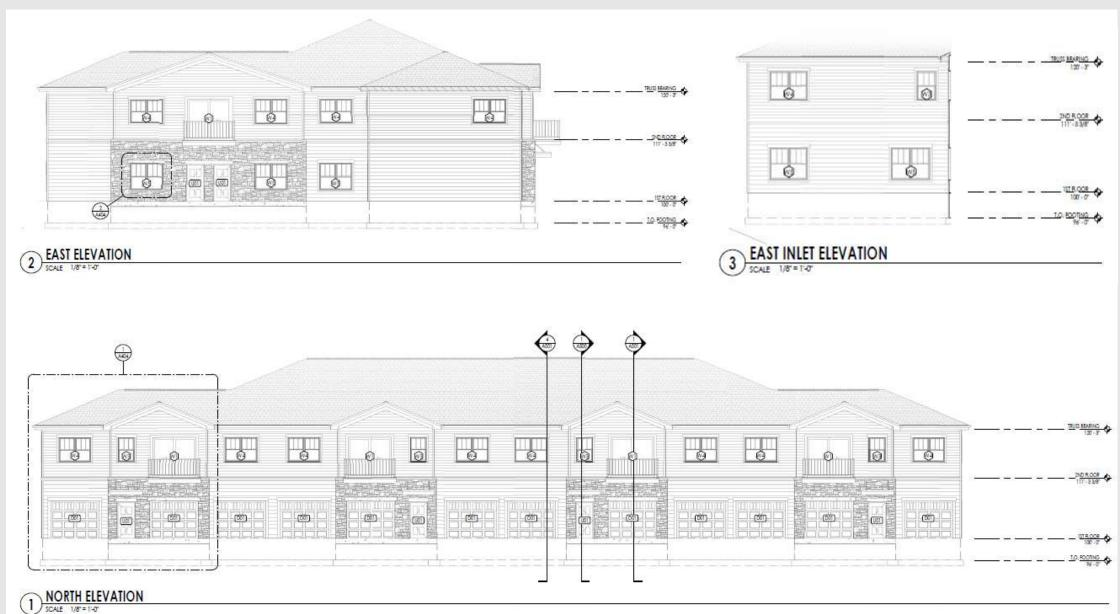


File No. 230627. 2nd Floor Plan



DECONSTRUCTION PLAN-2ND FLOOR

File No. 230627. Elevations



File No. 230627. Elevations



File No. 230627. Elevations

