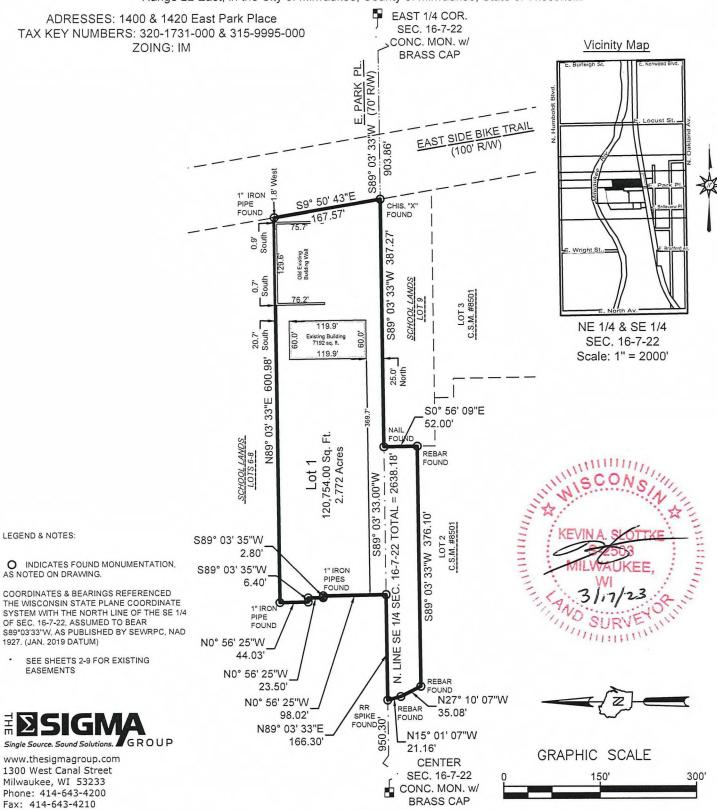
Lot 1 of Certified Survey Map 8501 in the Northeast 1/4 and the Northwest 1/4 of the Southeast 1/4, and Part of the South 1/2 of School Section Lot 8 in the Southeast 1/4 and the Southwest 1/4 of the Northeast 1/4, All in the Section 16, Township 7 North, Range 22 East, in the City of Milwaukee, County of Milwaukee, State of Wisconsin



INFRASTRUCTURE
SERVICES DIVISION

4/12/2023

CONTRAL DRAFTING & RECORDS MANAGER

4-12-23

ENGIR IN CHARGE ENVIRON. ENGR.

CORRECT

OTTY ENGINEER

APPROVED

PROJECT NUMBER 21181

DEPARTMENT OF CITY DEVELOPMENT CITY OF MILWAUKEE

DRAFTED BY KMA

DATE 03/17/2023

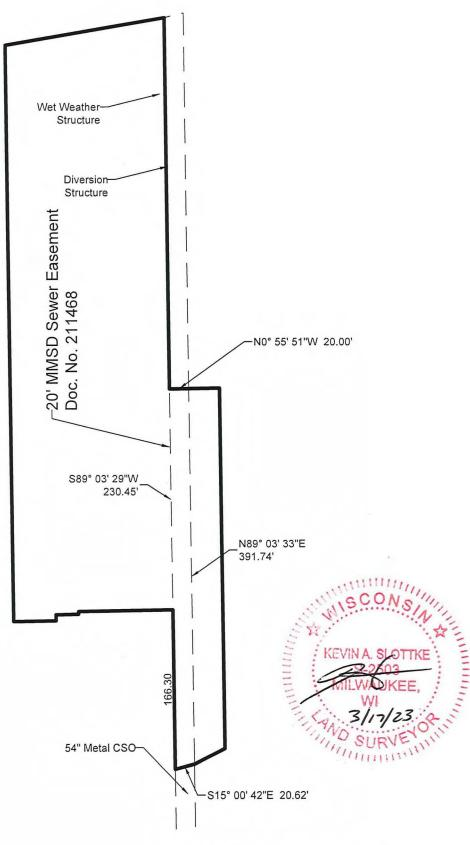
Sheet 1 of 12

FEB 2/3 2023
STAFF APPROVED

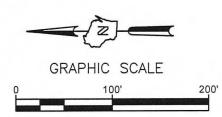
Lot 1 of Certified Survey Map 8501 in the Northeast 1/4 and the Northwest 1/4 of the Southeast 1/4, and Part of the South 1/2 of School Section Lot 8 in the Southeast 1/4 and the Southwest 1/4 of the Northeast 1/4, All in the Section 16, Township 7 North, Range 22 East, in the City of Milwaukee, County of Milwaukee, State of Wisconsin

EXISTING EASEMENTS

20' MMSD Sewer Easement



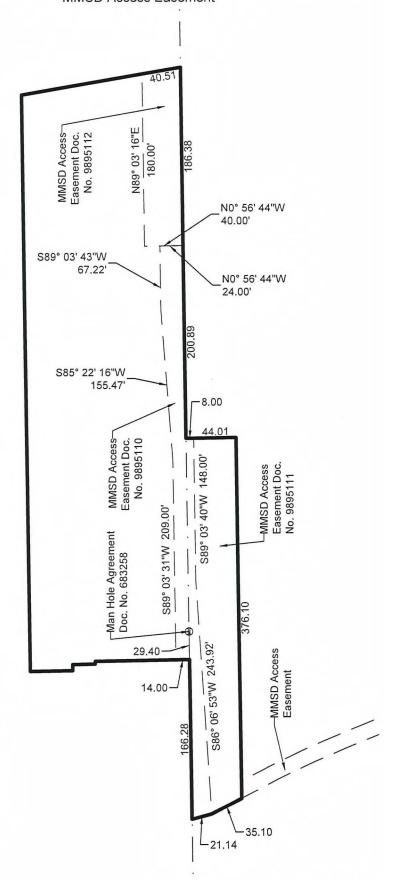




Lot 1 of Certified Survey Map 8501 in the Northeast 1/4 and the Northwest 1/4 of the Southeast 1/4, and Part of the South 1/2 of School Section Lot 8 in the Southeast 1/4 and the Southwest 1/4 of the Northeast 1/4, All in the Section 16, Township 7 North, Range 22 East, in the City of Milwaukee, County of Milwaukee, State of Wisconsin

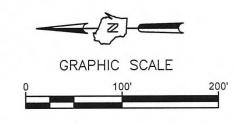
EXISTING EASEMENTS

MMSD Access Easement





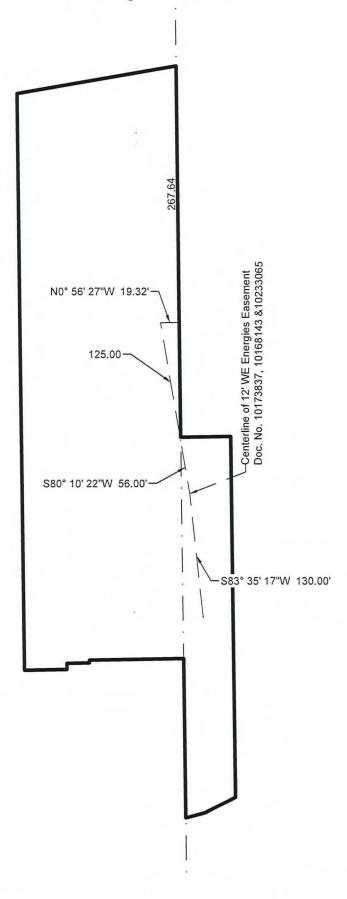




Lot 1 of Certified Survey Map 8501 in the Northeast 1/4 and the Northwest 1/4 of the Southeast 1/4, and Part of the South 1/2 of School Section Lot 8 in the Southeast 1/4 and the Southwest 1/4 of the Northeast 1/4, All in the Section 16, Township 7 North, Range 22 East, in the City of Milwaukee, County of Milwaukee, State of Wisconsin

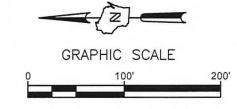
EXISTING EASEMENTS

12' WE Energies Easement





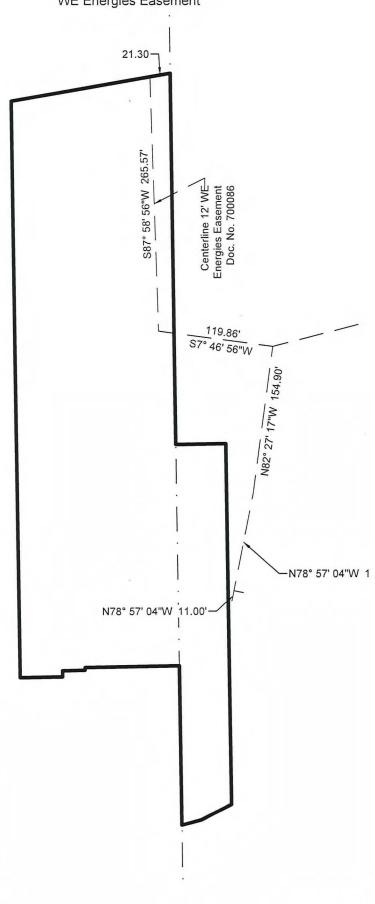




Lot 1 of Certified Survey Map 8501 in the Northeast 1/4 and the Northwest 1/4 of the Southeast 1/4, and Part of the South 1/2 of School Section Lot 8 in the Southeast 1/4 and the Southwest 1/4 of the Northeast 1/4, All in the Section 16, Township 7 North, Range 22 East, in the City of Milwaukee, County of Milwaukee, State of Wisconsin

EXISTING EASEMENTS

WE Energies Easement





www.thesigmagroup.com 1300 West Canal Street Milwaukee, WI 53233 Phone: 414-643-4200 Fax: 414-643-4210 GRAPHIC SCALE
0 100' 200'

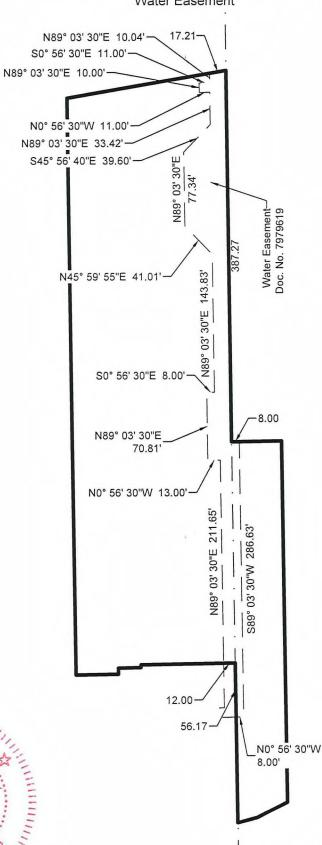
DATE 03/17/2023

Sheet 5 of 12

Lot 1 of Certified Survey Map 8501 in the Northeast 1/4 and the Northwest 1/4 of the Southeast 1/4, and Part of the South 1/2 of School Section Lot 8 in the Southeast 1/4 and the Southwest 1/4 of the Northeast 1/4, All in the Section 16, Township 7 North, Range 22 East, in the City of Milwaukee, County of Milwaukee, State of Wisconsin

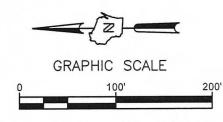
EXISTING EASEMENTS

Water Easement

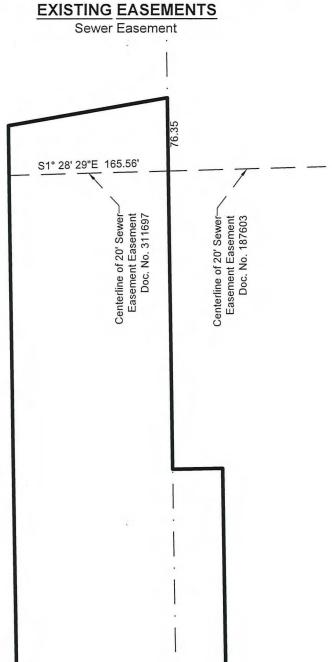






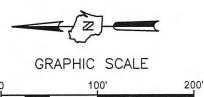


Lot 1 of Certified Survey Map 8501 in the Northeast 1/4 and the Northwest 1/4 of the Southeast 1/4, and Part of the South 1/2 of School Section Lot 8 in the Southeast 1/4 and the Southwest 1/4 of the Northeast 1/4, All in the Section 16, Township 7 North, Range 22 East, in the City of Milwaukee, County of Milwaukee, State of Wisconsin





www.thesigmagroup.com 1300 West Canal Street Milwaukee, WI 53233 Phone: 414-643-4200 Fax: 414-643-4210

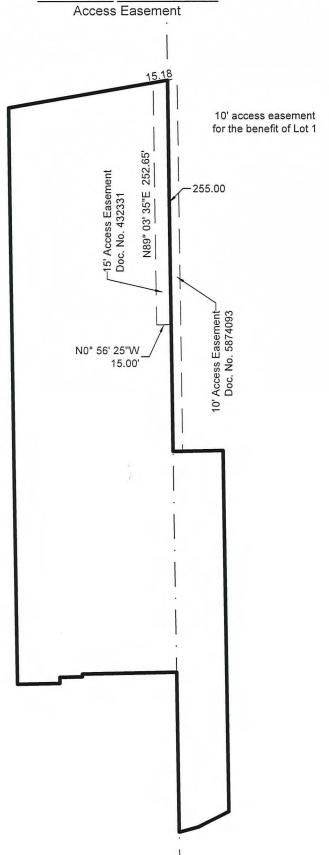


DATE 03/17/2023

Sheet 7 of 12

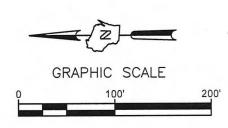
Lot 1 of Certified Survey Map 8501 in the Northeast 1/4 and the Northwest 1/4 of the Southeast 1/4, and Part of the South 1/2 of School Section Lot 8 in the Southeast 1/4 and the Southwest 1/4 of the Northeast 1/4, All in the Section 16, Township 7 North, Range 22 East, in the City of Milwaukee, County of Milwaukee, State of Wisconsin

EXISTING EASEMENTS



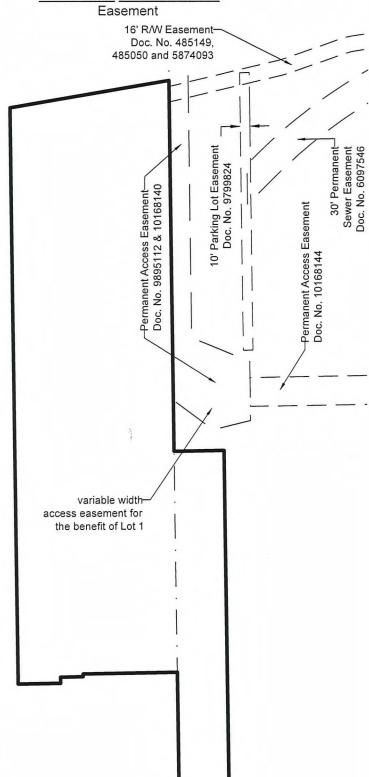






Lot 1 of Certified Survey Map 8501 in the Northeast 1/4 and the Northwest 1/4 of the Southeast 1/4, and Part of the South 1/2 of School Section Lot 8 in the Southeast 1/4 and the Southwest 1/4 of the Northeast 1/4, All in the Section 16, Township 7 North, Range 22 East, in the City of Milwaukee, County of Milwaukee, State of Wisconsin

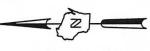
EXISTING EASEMENTS



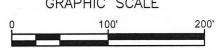




www.thesigmagroup.com 1300 West Canal Street Milwaukee, WI 53233 Phone: 414-643-4200 Fax: 414-643-4210



GRAPHIC SCALE



DATE 03/17/2023

Sheet 9 of 12

Lot 1 of Certified Survey Map 8501 in the Northeast 1/4 and the Northwest 1/4 of the Southeast 1/4, and Part of the South 1/2 of School Section Lot 8 in the Southeast 1/4 and the Southwest 1/4 of the Northeast 1/4, All in the Section 16, Township 7 North, Range 22 East, in the City of Milwaukee, County of Milwaukee, State of Wisconsin

SURVEYOR'S CERTIFICATE

STATE OF WISCONSIN) MILWAUKEE COUNTY)

I, Kevin A. Slottke, Registered Land Surveyor, hereby certify that I have surveyed, divided and mapped Lot 1 of CSM 8501 in the Northeast 1/4 and the Northwest 1/4 of the Southeast 1/4, and Part of the South 1/2 of School Section Lot 8 in the Southeast 1/4 and the Southwest 1/4 of the Northeast 1/4, All in the Section 16, Township 7 North, Range 22 East, in the City of Milwaukee, County of Milwaukee, State of Wisconsin, bounded and described as follows:

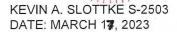
Commencing at the Northeast corner of the Southeast 1/4 of said Section 16; thence South 89°03'33" West, 903.86 feet along the north line of said Southeast 1/4 Section to the point of beginning of this description; thence continuing South 89°03'33" West, 387.27 feet to the east line of Lot 1 of CSM 8501; thence South 00°56'09" East along said east line, 52.00 feet to the north line of Lot 2 of CSM 8501; thence South 89°03'33" West along said north line being parallel to said north section line, 376.10 feet; thence North 27°10'07" West, 35.08 feet; thence North 15°01'07" West, 21.16 feet to the north line of said section; thence North 89°03'33" East along said section, 166.30 feet; thence North 00°56'25" West, 98.02 feet; thence South 89°03'35" West, 2.80 feet; thence North 00°56'25" West, 23.50 feet; thence South 89°03'35" West, 6.40 feet; thence North 00°56'25" West, 44.03 feet; thence North 89°03'33" East, 600.98 feet; thence South 09°50'43" East, 167.57 feet to the point of beginning.

Said parcel contains 120,754.000 square feet or 2.772 acres of land, more or less.

That I have made the survey, land division, and map by the direction of the UEC Land Corp., owner of said land.

That the map is a correct representation of all the exterior boundaries of the land surveyed and the land division thereof made.

That I have fully complied with Chapter 236 of the Wisconsin Statutes and Chapter 119 of the Milwaukee Code of Ordinances in surveying, dividing and mapping the same. Per Wis. Stat. 236.21 (1), this certificate has the same force and effect as an affidavit.





Lot 1 of Certified Survey Map 8501 in the Northeast 1/4 and the Northwest 1/4 of the Southeast 1/4, and Part of the South 1/2 of School Section Lot 8 in the Southeast 1/4 and the Southwest 1/4 of the Northeast 1/4, All in the Section 16, Township 7 North, Range 22 East, in the City of Milwaukee, County of Milwaukee, State of Wisconsin

ENTITY OWNER'S CERTIFICATE

UEC Land Corp., a Corporation duly organized and existing under and by virtue of the laws of the State of Wisconsin, as owner, certifies that said entity caused the land described on this Certified Survey Map to be surveyed, divided, mapped and dedicated as represented on this map in accordance with the requirements of Chapter 236 of the Wisconsin Statutes and Chapter 119 of the Milwaukee Code of Ordinances.

In consideration of the approval of the map by the Milwaukee Common Council, the undersigned agrees:

That all utility lines to provide electric power and telephone service and cable television or communications systems lines or cables to all lots in the Certified Survey Map, other than already existing lines and cables, shall be installed underground in easements provided therefore, where feasible.

This agreement is binding on the undersigned and successors and assigns

This agreement is binding on the undersigned and successors and assigns.
Date: April 7, 2023
Entity Name:UEC Land Corp
Signature: Edward Hammond
Type or Print Name: ED WARD HAMMOND
Title: PREFIDENT
STATE OF WISCONSIN))SS
MILWAUKEE COUNTY)
Personally came before me this 1th day of April , 2063, Eoward (name), the
(title) of the above named entity, to me known to be the person who executed the foregoing
instrument, and acknowledged that he/she executed the foregoing instrument as such officer on behalf of the entity,
by its authority.
Notary Signature: Januals
Print Notary Name: hypld N. DANIERS
Notary Public, State Of Wisconsin . My Commission Expires: 9/28/2025
WINDAY
JACTAR LEE
IN SCONSING
= Z\ TUBLIU \ S S







Lot 1 of Certified Survey Map 8501 in the Northeast 1/4 and the Northwest 1/4 of the Southeast 1/4, and Part of the South 1/2 of School Section Lot 8 in the Southeast 1/4 and the Southwest 1/4 of the Northeast 1/4, All in the Section 16, Township 7 North, Range 22 East, in the City of Milwaukee, County of Milwaukee, State of Wisconsin

CERTIFICATE OF CITY TREASURER

I, Spencer Coggs, being the duly elected and acting City Treasurer of the City of Milwaukee, certify that in accordance with the records in the office of the City Treasurer of the City of Milwaukee there are no unpaid taxes or unpaid special assessments on the land included in this certified survey map.

Per Wis. Stat. 75.06 and 74.87, the City of Milwaukee collects property taxes and enforces nonpayment of same on parcels in the City of Milwaukee. Per Wis. Stat. 74.83, the City of Milwaukee and Milwaukee County entered into an intergovernmental Cooperation Agreement approved by Council Resolution 901408, whereby the city is the sole collector and enforcer of property taxes for parcels in the city.

Date: 04/19/2023
Signature: January F. Keaffer for
Name: Spencer Coggs
(City Treasurer)

CERTIFICATE OF CITY CLERK REGARDING COMMON COUNCIL APPROVAL

I certify that this certified survey map was approved under Resolution File No. ________, adopted by the Common Council of the City of Milwaukee on _______.

Date: _______

Signature: _______

Type or Print Name: _______James Owczarski (City Clerk)



