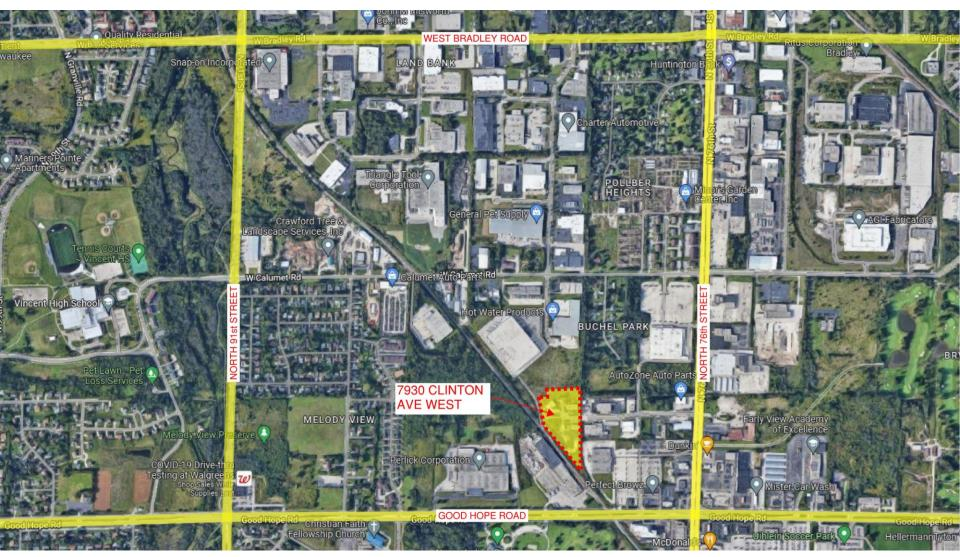


JUVENILE CORRECTIONAL FACILITY - MILWAUKEE



PROJECT OVERVIEW



SITE LOCATION

PROJECT OVERVIEW



VICINITY MAP

DESIGN APPROACH



SITE ENTRANCE FROM CUL-DE-SAC ON CLINTON AVE

PROJECT OVERVIEW



PROJECT OVERVIEW **OUTDOOR RECREATION YARDS** TURF GRASS BITUMINOUS PAVEMENT PERIMETER ROAD BIORETENTION AREA PEDESTRIAN ACCESS JUVENILE CORRECTIONAL FACILITY FFE = 758.84 BICYCLE PARKING TRUCK LOADING AREA PARKING LOT SITE PLAN

DESIGN APPROACH



AERIAL VIEW FROM SOUTHEAST

OUTDOOR RECREATION



AERIAL VIEW FROM NORTHWEST

PERIMETER SECURITY



AERIAL VIEW FROM NORTHEAST

LANDSCAPING

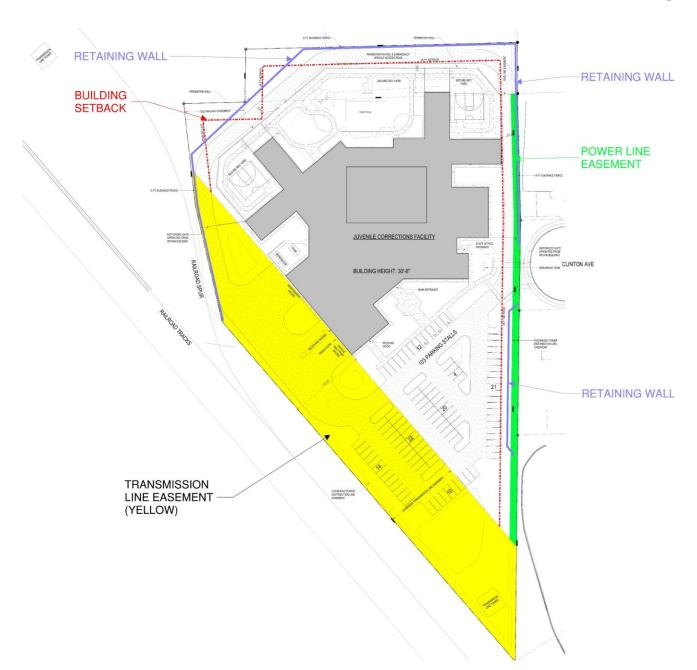


SITE PREPARATION

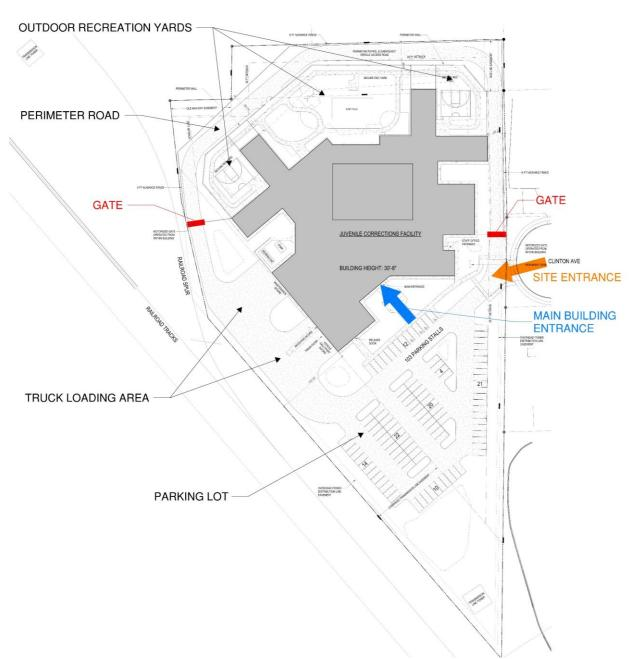


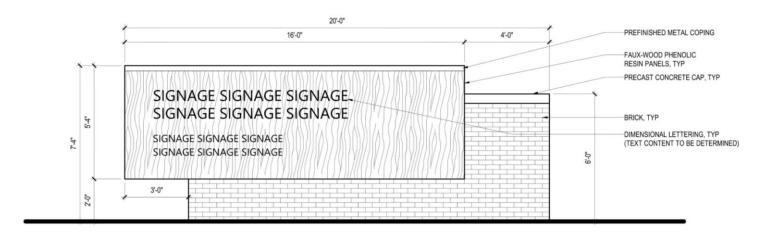
AERIAL OF EXISTING SITE FROM SOUTHWEST

SITE CONSTRAINTS

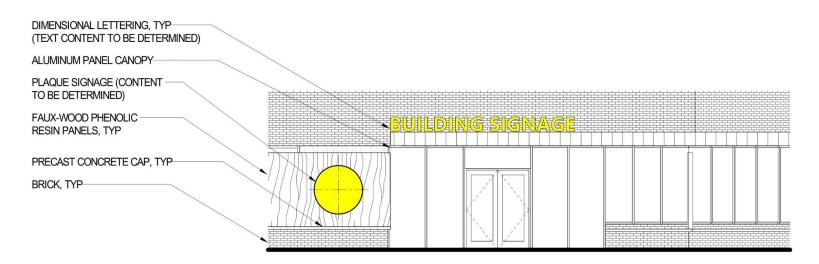


SITE ACCESS, SECURITY & TRAFFIC





MONUMENT SIGN



SIGNAGE AT MAIN BUILDING ENTRANCE

THANK YOU

Please visit the DOC website for more information and the latest updates on the process for a new secure youth facility.

doc.wi.gov/Act185



QUESTIONS & ANSWERS

