

Certificate of Appropriateness

Milwaukee Historic Preservation Commission/200 E. Wells Street/Milwaukee, WI 53202/phone 414-286-5712/fax 414-286-3004

Property

1023 W. HISTORIC MITCHELL ST. Mitchell Street Historic District

Description of work The current building at 1023 West Historic Mitchell Street was constructed in 1941 (permit dated May 12th, 1941). Notable south side architect Francis Gurda designed the building for owner Roman Antrowski. Later remodeling took place in 1981.

> At its December 2021 meeting the HPC denied façade changes undertaken without permits and a Certificate of Appropriateness

> The owner has submitted new plans to rebuild the façade to its former appearance and the HPC approved these plans on March 7, 2022.

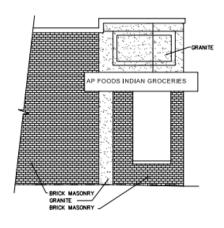
Date issued 03/15/2022 PTS ID 115224 COA

In accordance with the provisions of Section 320-21 (11) and (12) of the Milwaukee Code of Ordinances, the Milwaukee Historic Preservation Commission has issued a certificate of appropriateness for the work listed above. The work was found to be consistent with preservation guidelines. The following conditions apply to this certificate of appropriateness:

All work must be done in a craftsman-like manner, and must be completed within one year of the date this certificate was issued. Staff must approve any changes or additions to this certificate before work begins. Work that is not completed in accordance with this certificate may be subject to correction orders or citations. If you require technical assistance, please contact Carlen Hatala of the Historic Preservation staff as follows: Phone: (414) 286-5722 E-mail: carlen.hatalal@milwaukee.gov.

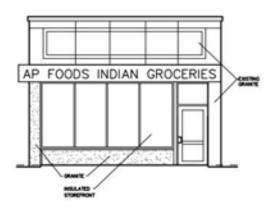
If permits are required, you are responsible for obtaining them from the Milwaukee Development Center. If you have questions about permit requirements, please consult the Development Center's web site, www.milwaukee.gov/build , or call (414) 286-8210.	
	Carley Latal
Copies to: Development Center, Ald. Jose Perez, Contractor; Development Center	City of Milwaukee Historic Preservation Staff
	2



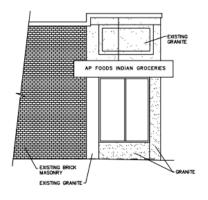


EXISTING EAST ELEVATION

Denied Alterations Above



PROPOSED NORTH ELEVATION



PARTIAL EAST PROPOSED ELEVATION #=1"-0"

Approved Alterations Below