Envision South 13th Street Together Zoning, Neighborhoods & Development Tuesday, February 22, 2022







COMMUNITY HEALTH CENTER



Project Partners



Crisol Corridor Business Improvement District



AT THE HEART OF OUR HEALTHY COMMUNITY

Sixteenth Street **Community Health** Centers

ACKNOWLEDGEMENTS

Preven Grant

Bethany Dayo

Michael Arderson

American Heart Association

CITY OF MILWAUKEE

Acting Wayo: Cavalier Johnson Alderman & Common Counci President Ald, Ashami Harrillon Ald, Nik Couar Ald. Robert J. Bauman Ald. Nikiya Doda Ald, Milele A. Coggs Ald, Khalif J. Rainey Ald. JoCasta Zarrarrio/ Ald. Chantia Louds Ald. Michael L Murp vy Ald, Mark A. Borkowski Ald. José G. Pérez Ald. Scot: 5p ker Ald. Marina Dimitrijest Me isse Seidl Ald. Russel W. Stamper; III City Plan Commission Jamaal 5m th Stephanic Elocmingdale, Chair Allyson Nerres, Vice Chair E-iar te Ses-Perez Ranell Washington Elicabeth Hittman Catrina Crane Willie Smith Tarik Moody Department of City Development Lalayette Crump, Commissioner Variassa Kostaç Deputy Cominissio ver Kate Morgan Samuel Leitchling, Planning Managar Patrick Elliott Tarya Fersez, Long Pange Planning Manager Era Plar iaropaicerscal, Longrangainain ng Nonsger - mantaoanee Johnny Anny Geti, Senie Planner (Poeut Kanager) - Jessie Witeinau, Milenakee Coring Parks Catherine Marison, Senior Planner Jeff Spancia, Milwaukea County Trans : System Lesh Redding, Graduate Intern Kacee Ochalek, NIDC Eenji Timm, Aea Estate Page Ling Natanael Martinez, Commercial Contrions Dar Shinkle Rails to Trails Willie Karicis, Route of the Badger Wisconsin Bicycle Federation

II FNV SION SOUTH 10TH STREET TOGETHER STRATEGIC ACTION 2 AN

SPECIAL THANKS: Department of Public Works Nike Amazen, Multimode Planning PLANNING PARTNERS: Kate Risrdert Multimodel Planning Crisol Corridor BID #50 James Hannig, Multimadal Planning Leif Ottesan, Executive Director Marina Mayer, Maltenodal Planning Serah Centroeau Scott Reinbachet Traffic Engineering BID Enand Natier Jaber, Environmental Engineering Sixteenth Street Communit) Health Centers Kun Sprangers, Stormwater Managemen Robert Seleen, Flood Mitigation Stephanie Marcado Joe Katenberg, MKE Parks Jamie Ferschinger Milwaukee Health Department Michael Stevensor Office of Violence Prevention Vanossa Vara-Ramos Environmental Collaboration Office Erick Shambarger, Director Milwaukee Police Department managere conservation and a District 2 Coprain Salazar, Officer Costneras, District & Officer Garcia, Officer Ward Milwaukee Metropolitan Severage District

Yes Perez Kelly Moore Brands Mitwaukee Metropolitan Severage COMMUNITY PARTNERS: Crisol Neighborhood Group Carrio Elckarstaff Holt Neighborhood Association Diane Kosarzycki KK River Neighbors in Action Jim and Mickee Lever Ohio Park Neighborhood Polonia Block Watch Tracy Alvarez South of the Tracks - Polonia Neighborhood Association Clarista Morales Southside Organizing Center Travis -lope Lighthouse Youth Center Mikala Schmitz Grandview High School Debi Farry, Frincipal Zablocki Community School Grego y Coloman, Principal Luciye Ebratt St. Joesph's Academy Scott Hanson, Principal Sa ah Robinson Kim Schubring Mexican Fiesta & WI Hispanic Scholarship Terata Mercarlo Safe and Sound Ariel Mayor Forest Home Cemetery Serah Tomilin



Milwaukee Metropolitan Sewerage District

Crisol Neighborhood Group ٠

- Holt Park Neighborhood Association ٠
- KK River Neighbors in Action •
- South of the Tracks Polonia Neighborhood Association
- Southside Organizing Center •



Envision South 13th Street Together

Comprehensive Plans & KK River Plan

- 14 Area Plans
 - Guide future development with land use, design, and catalytic project recommendations.
- Southwest Side Plan Dec. 2009
- Near South Side Plan May 2009
- Kinnickinnic River Corridor Neighborhood Plan – Dec. 2009









What & Why?

A Strategic Action Plan

- Recommend projects
- Identifies timelines
- Identifies responsible parties
- Defines next steps

Why?

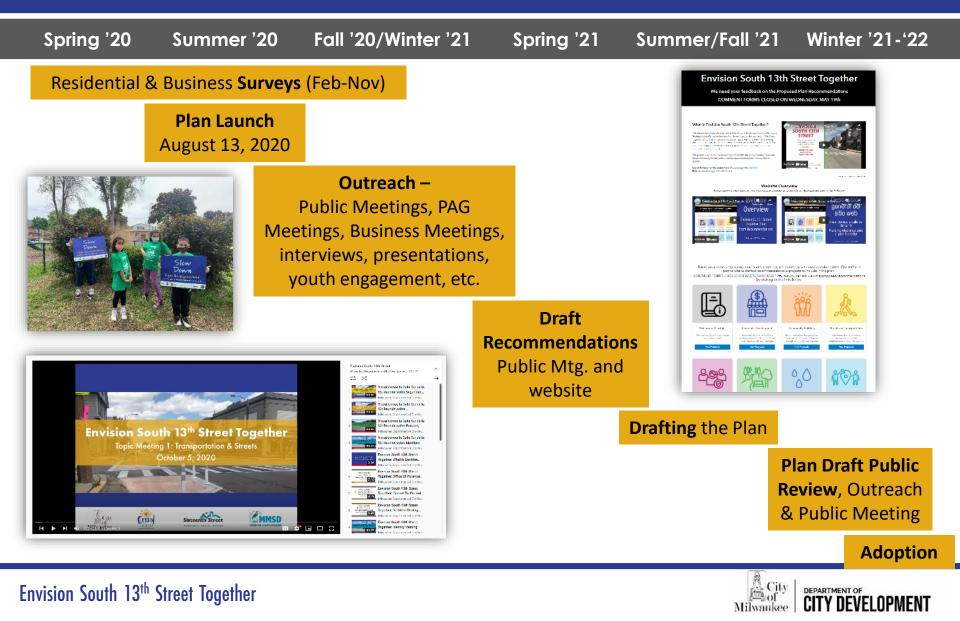
- From BID and Community
- Define steps to reinvigorate the corridors
- Connect to neighborhoods





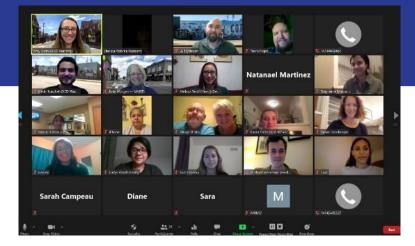
Envision South 13th Street Together

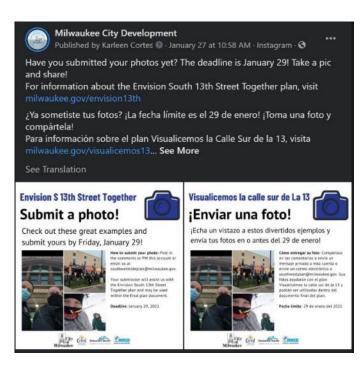
Planning Process



Engagement

- Bilingual Facebook Live Launch with 1000+ views! of the recording
- 6 bilingual virtual public meetings
- 400+ views of meeting recordings and clips
- 2 business-focused meetings
- 2 interviews 1 news article + 1 podcast
- Direct engagement with youth at 2 schools
- 5 pop-ups at community events and presentations to neighborhood groups
- 25 yard signs
- 12 one-on-one meetings
- 236 Survey responses (residential & business)
- 900+ interactions on Project website
- 50+ social media posts: Facebook, Twitter, Instagram, + City's E-notify + partner's email lists and partner social media







The Vision & Guiding Principles

"The Envision South 13th Street Together Plan builds upon the area's identity and imagines South 13th Street, West Oklahoma Avenue, and the surrounding neighborhoods as a diverse, welcoming, and vibrant community that honors the unique history of the area with places for all ages, abilities, and backgrounds to walk, work, play, and shop"





Chapters 1-3



WHAT IS ENVISION SOUTH 13TH STREET TOGETHER?

3. WHAT WE HEARD

Slow

Down

rsty Health Center (SSCHC) all assisted with promoti-plementing quality community engagement, SSCHC is as well as the direct outreach to community

Z O

Environ South 19th Strivet Together is a storagic action plan to advance projects and investment siong the South 19th Strivet and were Dillahoura Avenae Controversity consider and surrounding religible houses. It wereast two of the Chyl Controllender Agene Henrich His Control State Agene State and the New State State State amends: Area Plan

The source conservation of proposed, policies, and a view of the Lambion South TSUE Street. Source plan to specified in database and proposed assuming in the assumed adds-addenate where interrepting in the Street and RO street interrepting and in general generations as the source interrepting in the Streetwork RO street in the procession of the general generation and the source in the plant and RO street in the source and the source interval in a street and the source in the source of the source in the source in the source and the source in the source of the source in the source of the source and the source in the source

VISION

The projects in this plan work toward achieving the community's vision. A vision statement is sort of like the "headline" for the plan. Think gir the ourceady process, the following vision was developed:

The Fundate South 12th Tener Topertor plan builds upon the created on thy and haughter South 12th Sheel, Weir Wahters Annue, and the surraining angli bort coch as a diverse, welcomeng, and almani correctionsly that diverse the surgest Annue of the same shelf belows for a large, richties, and beckgrounds to werk, work play, and shop.

WHY WAS THE PLAN DEVELOPED?

Since the Southwest Side Area Plan's adoption in 2008, there have been a number of projects, plans, and tives in the area, including:

all on the format multiple table in the format multiple table table table table table table tables and the source of the table tables and tables tables tables tables tables tables tables tables tables and the source and inputs. Community suggestions has been expering and the solution completion tables tables

Sensitive Schemkersen: United Wahard ergelichten eine Kinder zweich Generative Calder The Mathema Instrumpt Canter Management Instrument wird Witten einer Schemkersen (2014) The Mathema Instrumpt Mathema Instrument Instrument in Calger Intervention and Calder Mathema Instrument Mathema Instrument Instrument in Calger Intervention and Calder Instrument Mathema Instrument Instrument Instrument Instrument Mathema Instrument Instrument Instrument Instrument and dies nichted dechnere Instrumg Mathema Instrument Instrument mappelicks, and Instrument Instrument Instrument Mathema Instrument Instrument Instrument Mathema Instrument Instrument Instrument Mathema Instrument Instrument Mathema Instrument Instrument Mathema Instrument

With all of the activity occurring in the area, there was a need io a planning processor align the needs of the community with public and private partners to spur action and reinsignene. South 13th Street and West Objection A series.

PROJECT THEMES

Frontex in terms Revision Stark in the Steve Together calls for a set of count instead polycost that full within one or review of the Tenses haloss (Polycost are study and to be idiation as charits in Each inverting parts vision and gating principles. (Now information on the Calding Principles is on the most page and there definitions are included in Coopter 4.



THE STEPS LEADING UP THE PLAN

many discussions happening in the community in the years leading up to En sees. Existing partnerships in the area helped lawards in partners and yours backing up to Envision 11th planning king new connections between neighborhoods and businesses.

2018. Milwaykee joined the national initiative Convect Capital This b City, BID 450, and SSCHC to look at hew MMSD's Kin he Cap, IID 460, and 55CH to look at hew MMDUT WINGCAMES FROM TABLE CAPACITY and STATE as account development and additional involvments in the away. The Cennet Capital project ad discussion about an amendment to the city's comprehensive plan focused around 5, 13th Street. Capital provided the opportunity for pre-plan contexts to collect information regarding concerns. Capital provided the opportunity for pre-plan contexts to collect information regarding concerns. Street, and ideas from relativest and community methodes sing and assure 5, 13th Street and W. portunities, and labels from instrement out provide autorichic to discritic from contexponents, portunities, and labels from instrement and contexponents in discription and the contexponent of the discription of the contexponent of the discription of the disc

sovey is cruses woodly propage parties retrieves and anex manage. One-on-one conversions and meetings with stakeholders and community representatives flock Company fin partnership with Malik-Milles-30 homes in the neighborhoad received a rock, painting supplies, and a lattir veglishing the envision scotth. 15th meet effect, CDWDDs, and benefits of activating local green spaces by painting and dropping off a rock at a local park/hol/hcl.



CHAPTER & WHAT HE HEARD | 43



HISTORY & SIGNIFICANT MILESTONES

Minuedweih Initian's South 'Stade - Including the relighterhoods and commercial considers that it is just to the north and/outh of W. Okkinoma Avenue within the planning area. *Two always* been a hardon catalog activity divence commercial of ferrings, and a place where were inverging on populations throughout the generations have continued to see thanking more allocations throughout been been of this velocities and obviews and the only.

The correction bias of the hardwork and even on a lens of the first sector of the sect

There have been a variety of significant events and milestones that have taken place over the years in this area. All of which have played a sole in shaping the community contained within the planning area on Milwoukee's far South Side.



ov. more economical homes, which would later be known as the 'Polish Flat'. Polonia, the Latin term for Polane, as well as the Falish term for a nity or settlement

on of Mexican, Puerto Ricar

The south side continues to creating with one of the population in the planning area i dontifying as Hispanic and a growing Asian population. See Demographic section for more information.

LAND USE MAP Land use describe There I Residential a single family Rendered - diples Manufactoria Residential - multi-family Loom Tranger 100 www.in Appenders, Salary ----of the distant of the distance of the same barrow, which is not ANG STRA



Chapter 4 - Projects

R


පිළි

Î

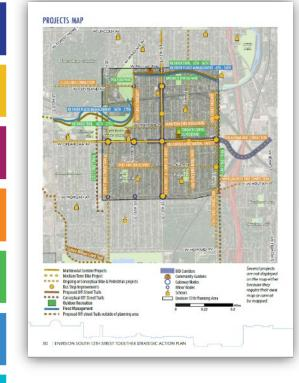
ኇ፝፞፝ኇ

°0

ñ⊙µ



 Projects organized by themes






- Project Description
- Why Its Important
- How to Make it Happen
- When



Chapters 5 & 6



			CUTDOON .	
			Timing	Punding Possfolities
Grant Programs (p. 55)	Partnership	- BID - DED Commercial Considers	Underway	Continuing funding throug Oily budget and BD budge
Storefront Appearance Education (p. 55)	Partnership	- BID - DNS - MHD - DCD Commercial Carridors	Short term	Funded through stall time
Design Guidelines (p. Sq)	DCD	OCD Flamming & Commercial Considers	Shortterm	< Funded through DCD staff
Basiness Provotion (n. 57)	90	- Community organizations and businesses	Underwhy and Short term for a panding t work	
Business Attraction (p. 58)	BD	- DCD Commercial Comidors	Underwäy	
Radiness Banking Education (p. 57)	aiD	DED Commencial Comidens Anea-CDRs, and other local financial service providers	Stort terr	
Crime Reduction - Business Actions Is 570	SID	- Businesses	Underway Ongoing	STATE OF STREET
Litter Reduction (p. 60)	SID	 Businesses, schools, and netghborhood organizations. 	Short-ten	
Development Guidance (a. 61)	Developers & Businesses	- 180	Ongoing	6. NE)

To aid in implementation, the chart on the following pages provides quick resource that lists all of the projects,

STEPS & CONCLUSION



on South 19th Street Together Action Plan is intended to continue beyond this Plan The Bran projects provide opportunities to improve both the vitality of the business consider and the quality of the of the projects in the neighborhood. Use of the guiding principles described is Chapter I will lead to more informed. Effects , and requesting principles are used to encourse the induced and the principles and the manners to stay involved to encourse that projects reflect the community vision.

The implementation and completion of the projects outlined in Envision South 13th Street Dogether will require a soutained and dedicated effect from the Cary of Mikaukes, its partners, and the community. Some projects will acces in the sout time, while others represent a longer here competent or vision equipation additional community engagement and study. Fanding is in place for a number of projects to proceed in at commo month and gens, while additional isolatories in greater to be identified to beign others.

MEASURING SUCCESS

The projects outlined in this Plan aim to reinviporate the economic vitality of the business district, and improve the overall quality of life for residents, employees, and visitors to the Crited Controls resignborhoods. They are also meant to further the City's sustainability and resilence goals and help facilitate new investments by impro the built environment.

projects.

planning area.

General Safety Projects
- Increased trust between MPD and the community
- Reduction in crime This planning proposes utilizes before and after Reduction in the perception of crime measures for applicable projects in order to gauge their success in furthering the guiding principles set forth in this plan. The City of Milwaukee has Increase in communication Increased civic engagement More engaged youth strengthened its framework for measuring the impact of infrastructure investments through the implementation of its Complete Streets Policy. The Trail Projects

 Number of individuals using trails **Complete Streets Health and Equity Annual Report**

Number of additional miles of trails added provides definitions and measurable criteria to evaluate the impact of major transportation · Number of activities and events hosted on trails

Streets Projects

• Reduction in crashes

Traffic counts

· Reduced vehicle speech Safer conditions for pedestrians and bicyclists

Parks and Public Space Projects:

- Baseline data should be gathered at the beginning of larger-scale projects. The following list contains Number of individuals using public space and new amerities Self-reported time spent at public space per/ potential success measures that can be used when evaluating Envision South 13th Street Together projects. The ability to gather data and the extent week or month
 - Number of activities and events held in public space Number of diverse groups hosting programs or
 - . events associated to the public space Use of new outdoor classrooms for environmental education

Stormwater Management Projects

- Multiple types of projects Self-reported level of physical activity Self-reported mental health Self-reported time spent outside per/week Reduced impacts from stormwater flooding
- Sense of community pride and ownership
- Increase in bicycling and walking
- Increase of access to natural areas

of data collected will vary by project type and

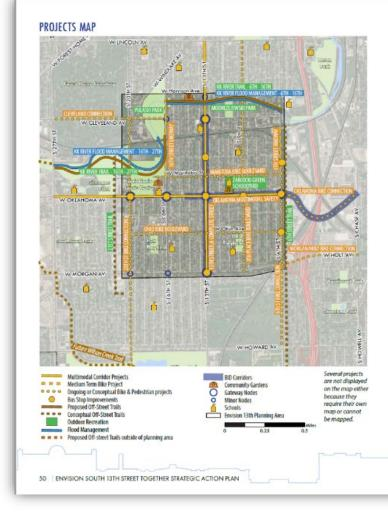
scale. The Area Summary in Chapter 2 contains some before data for the full Envision 13th

- Crime real and perceived
 Land value
- Increase in commerce
- Economic Development Projects
- Vacant properties redeveloped
 Enhanced marketability of corridor
- Improved perception of the area
 Jobs

CHAPTER & NEXT STEPS & CONCIUSION | 131



Short Term Project Highlights



CHAPTER 4 TABLE OF CONTENTS

Block Groups

ECONOMIC DEVELOPMENT	54	COMMUNITY BUILDING
Projects Led in Partnership	55	Multiple Potential Project
Grant Programs	55	Youth Inclusion & Engagem
Storefront Appearance Education	55	Community Events
Dept. of City Development Led Projects	56	Community Led Projects
Design Guidelines	56	Internal Neighborhood Com
BID Led Projects	57	Home & Garden Maintenand
Business Promotion	57	Community Gardens
Business Attraction	58	
Business Banking Education	59	OUTDOOR RECREATION
Crime Reduction - Business Actions	59	Recommendations for All Tra
Litter Reduction	60	Recommendations for All Pa
Development Guidance	61	Projects Led in Partnership
Mixed-Use & Commercial Recommendations	61	Wayfinding Signage
Residential Development Recommendations	63	21st Street Rail-to-Trail
Industrial Land Recommendations	63	6th Street Trail
		Department of Public Wor
TRANSPORTATION & STREETS	64	Kinnickinnic River Trail S. 6th
Department of Public Works Led Projects	66	Milwaukee County Parks L
Traffic Calming & Pedestrian Safety	66	KK River Trail & Rec. Space -
Oklahoma Ave Multimodal Safety	68	Pulaski Park Amenities
13th Street: A Complete Street	70	MKE Recreation Led Project
Bike & Pedestrian Infrastructure Projects	72	Modrzejewski Park Update
Projects Led in Partnership	76	Community Led Projects
Safe Routes to School	76	Zablocki Green Schoolyard
Safer Driving Program	78	
Bus Stop Improvements	78	STORMWATER MANAGEM
MPD Led Project	79	MMSD Led Projects
Traffic Safety Programming	79	KK River Flood Management
BID Led Project	79	KK River Flood Management
Parking Study	79	Community Led Projects
		MMSD Green Summers Prog
GENERAL SAFETY	80	Multiple - Lead Depends of
MPD Led Projects	81	Green Infrastructure Opport
MPD Communication	81	
Targeted Deployment	81	PLACEMAKING & ART
Park Monitoring	82	BID Led Projects
Dept. of Public Works Led Project	83	Street Amenities & Activatio
Lighting improvements	83	Programming Streets - Self-
Projects Led in Partnership	84	Multiple - Lead Depends of
Problematic Business Engagement	84	Art Integration
Neighborhood Nuisance Prevention	84	Decorative Crosswalks
Safety Education Campaign	85	
Youth and Adult Programming	86	
Community Led Projects	87	
Dia to Carton		

87

88 Leads 89 89 ent 90 93 mmunication 93 nce Program 93 94 96 rail Projects 97 97 Parks Projects 98 98 99 100 rks Led Projects 101 th - S. 16th Street 101 Led Projects 102 -S. 16th - S. 27th St 102 103 cts 104 104 105 105 MENT 106 107 nt-6th-16th 108 nt - 16th-27th 109 110 110 ogram on Method 111 tunities 111 114 115 115 on f-guided Walks 116 on Application 117 117 118

CHAPTER 4: PROJECTS 51



Project Highlights – Economic Development, Placemaking and Community

Grant Programs

Continuation of City and BID grants

- Building improvements
- Security
- Beautification

Litter Reduction

- Adding trash cans
- Continuing community clean-ups



Humbled Hands before façade grant.



Humbled Hands after façade grant.






Project Highlights – Economic Development, Placemaking and Community

Street Activation

- Planters
- Outdoor seating
- Bike racks
- Parklets



City department of Milwankee

Events

- Continuing CPTED walks
- Exploring sidewalk sales
- Exploring a small street festival

Project Highlights – General Safety

Targeted Deployment

 Data to focus location of foot and bicycle patrols

Safety Education Campaign What?

- MPD engagement through events and safety tips
- OVP expands services to south side








Project Highlight – Flood Management

Kinnickinnic River Flood Management Project – 6th-16th





- Removing concrete lining
- Naturalize and expand the river
- Reconstructing bridges
- Reducing flood risk

Outreach to start in 2022



Envision South 13th Street Together

Project Highlight – Outdoor Recreation

Kinnickinnic River Trail & Rec Space – 16th-27th Street





- Off-street shared use trail from Pulaski park to 27th Street
- Replaces on-street segment from S.
 20th St. to S. 27th St.

When?

- Coordination with MMSD
- Remaining funding



Project Highlight – Transportation & Streets

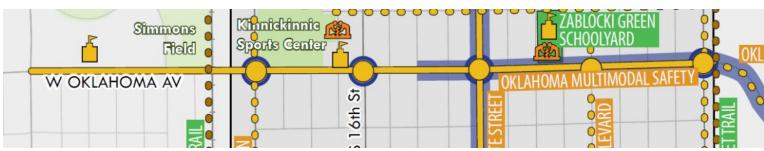
Oklahoma Avenue Multimodal Safety Improvements



Street redesign

- Reduce motor vehicle speeds
- Safer accommodations for
 - Walking
 - Biking
 - Transit
 - Driving

Outreach likely to start in 2022







Next Steps

- ZND
- Common Council approval
- As part of the City of Milwaukee's Comprehensive Plan, Envision South 13th Street Together serves as an official guiding document.
- Guides land use decisions, identifies neighborhood priorities, and informs policies and public investments.

- Assists the City and partners in seeking funding for implementation
- Project summaries show that the by a committed and capable team of partners to carry out projects





Thank you!

