



## Air or Subterranean Space Lease Petition

809 N. Broadway,  $1^{\rm st}$  Floor / Milwaukee, WI 53202-3617 / 414-286-8208

Submit this application with \$200 application fee to: Milwaukee Development Center Make check payable to City of Milwaukee. Application fee is non-refundable.

9/15/21 Revision #3 12.13.21

Application fee is non-refundable.	Date 7/27/2021 12.13.21
TO THE HONORABLE, THE COMMON COUNCIL	
The undersigned Wisconsin Center District	
	vidual, co-partnership, Wisconsin or foreign corporation)
respectfully petitions the Common Council of the City and (4) of the Wisconsin Statutes, that the following sp	of Milwaukee, according to the provisions of Section 66.048(3)
Reference attached legal description for air rights	
Air Space Lease for existing	ng structure
of which building plans, plot plans and descriptive data proposed structure and its relationship to adjoining buil	showing the elevations, locations, height and size of the dings are herewith submitted.
The petitioners are the owners in fee of the following de	escribed real property:
400 W. Wisconsin Ave	MANA MARINE PARTIES AND
Milwaukee, WI 53203	
400	. W Wigoppin Ave
also known by street and number as 400 which property is located on both sides of that portion of	f the (street, alley or ) to be so leased.
etitioner, which terms and conditions shall be set forth Visconsin Statutes. The leasing of such space shall be s f Milwaukee that such space is not needed for street, al	may be agreed up on between the City of Milwaukee and the in a written lease pursuant to Section 66.048(3) and (4), subject to a determination by the Common Corneil of the City ley or other public purpose and that the public interest will be shall be authorized by ordinance daily passed by the City of Signature
	Address 400 W Wisconsin
	Phone (414) 908-6000
Corporation, firm or society WCE	
Address	
Title or office held in same	

Rvsd 01/27/10



#### ATTACHMENT OF THE APPLICATION

TO: TECH TEAM, 809 N. BROADWAY, MILWAUKEE, WI 53202

FROM: DAN WEISS, CAA ICON

SUBJECT: WISCONSIN CENTER EXPANSION AIR RIGHTS - CONTACTS

DATE: 7/27/2021 Revision #3 to City on 12.13.21

CC: MIKE ABRAMS, CAA ICON; DAWN SCHMIDT, CITY OF MILWAUKEE

Contacts for the Wisconsin Center Expansion Air Rights:

Dan Weiss CAA ICON (Owner's Representative) 414.345.0110 daniel.weiss@caaicon.com

Mike Abrams
CAA ICON (Owner's Representative)
303.210.7860
mike.abrams@caaicon.com

# ALTA/ACSM LAND TITLE SURVEY BEING IN THE SOUTHEAST 1/4 OF THE NORTHWEST 1/4 AND THE SOUTHWEST 1/4 OF THE NORTHEAST 1/4 OF SECTION 29, TOWNSHIP 7 NORTH, RANGE 20 EAST, IN THE CITY OF MILWAUKEE, MILWAUKEE COUNTY, WISCONSIN. N. LINE OF NE 1/4 OF SECTION 29-7-22 20194603870 - W. STATE ST. 20194603905 - N. 6TH ST. 20194603925 - N. 4TH ST. SKYWALK Building Sq. Ft. = 19260 STORM 106-BLOCK 53 CATCH 12 BLOCK 54 CATCH 92 —COMB23 S. LINE OF NW 1/4 OF SECTION 29-7-22 Center Witness 29-7-19 29-7-19 Falls in Building Brass Cap in Sidewalk ALTA/ACSM AREA 2 PARCEL 2 **EASEMENT DETAIL** COLLINS ENGINEERS, INC. ASSUMES NO RESPONSIBILITY FOR DAMAGES, LIABILITY, OR COSTS RESULTING FROM CHANGES OR ALTERATIONS MADE TO THIS PLAN WITHOUT THE EXPRESSED WRITTEN CONSENT OF COLLINS ENGINEERS, INC.

G:\12124 - WCD ALTA SURVEY\CAD\BASE FILES\XS-12124.DWG 02/07/2020 02:44:19 PM

#### **DIGGERS HOTLINE:**

DIGGERS HOTLINE PLANNING-LOCATE REQUESTS WERE PLACED ON FIELD LOCATIONS WERE COMPARED TO AS BUILT PLANS AND UNMARKED UTILITIES WERE ADDED WHEREVER POSSIBLE.

TICKET NUMBERS: 20194603779 - W. WISCONSIN AVE. 20194603820 - W. WELLS ST. 20194603850 - W. KILBOURN AVE.

## **UTILITY DISCLAIMER:**

THE LOCATION OF EXISTING UTILITIES AS SHOWN ON THE PLANS THE ACCURACY OR COMPLETENESS OF THE INFORMATION GIVEN ON THE DRAWINGS WITH REGARD TO EXISTING UTILITIES.

#### BENCH MARK INFORMATION:

HYDRANT AT THE SE CORNER OF 4TH ST. AND KILBOURN ST. N. BOLT TOP FLANGE, ELEV.: 12.07

HYDRANT AT THE SW CORNER OF 6TH ST. AND KILBOURN ST. N. BOLT TOP FLANGE, ELEV.: 17.23

#### **UTILITY PROVIDERS:**

American Transmission	(262) 446-9821
AT&T Transmission	(800) 241-3624
MCI	(800) 289-3427
City of Milwaukee	(414) 286-3250
Milwaukee Metropolitan Sewerage District	(414) 617-6083
Windstream	(800) 289-1901
AT&T Distrubution	(262) 446-9821
Time Warner Cable	(414) 228-5179
Uniti Fiber LLC	(262) 446-9821
WE Energies	(414) 563-0051
WE Energies	(414) 221-2290
State of Wisconsin Division of Facilities	(608) 266-1485
Level 3/ Centurylink	(877) 366-8344
Wisconsin DOT Southeast Region	(603) 288-9175
US Signal	(616) 430-7327

## LEGEND:

⊕⊕ - CHISELED X/T PROPERTY CORNERS SET

- SANITARY SEWER MANHOLE - WATER MANHOLE

- WATER VALVE

- FIRE HYDRANT

- CATCH BASIN

- STORM SEWER MANHOLE

- ELECTRICAL MANHOLE

- BES FROM PLANS - COMMUNICATIONS MANHOLE

- STEAM MANHOLE

- POLE BOX

✓ - UTILITY POLE

- GAS VALVE 

- TREE (CONIFEROUS/DECIDUOUS) - BES ELECTRICAL VAULT

————— - SANITARY SEWER

———— - WATER MAIN —--sto — - STORM SEWER

———st—— - STEAM UTILITY ———- ELECTRICAL UTILITY

———- GAS UTILITY

— — — - BES UTILITY - TRAFFIC LANE MARKING

- PARKING LOT MARKING

- BUILDING

- OVERHEAD BUILDING



CEI PROJECT: 60-12124

02/03/2020 SCALE: 1' = 40'

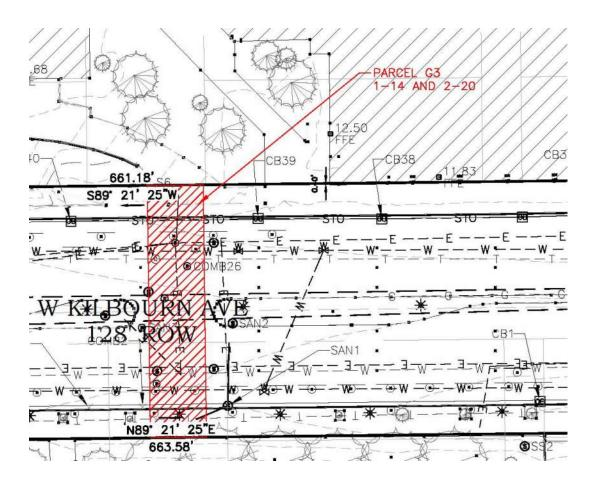
SHEET NO:

MDG

DESIGN BY:

DRAWN BY:

CHECKED BY:

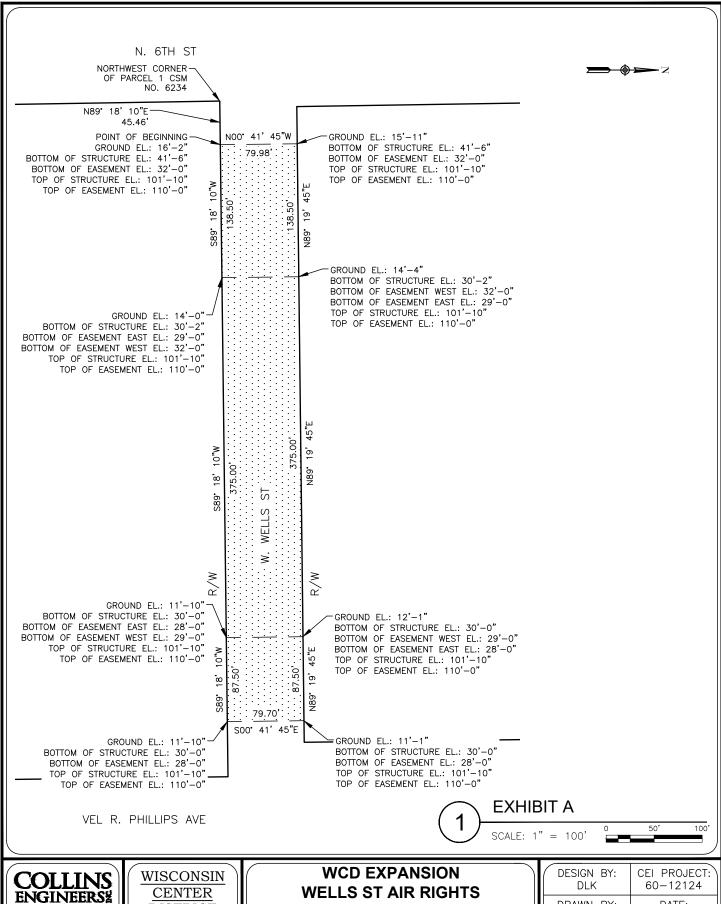


- Covenants, air space rights, reverter clause as set forth in Quit Claim Deed recorded October 19, 1995, Reel 3653, Image 1135, as Document No. <u>7139672</u>, including terms, conditions, restrictions and provisions relating to the use and maintenance therein.
- Covenants, air space rights, reverter clause as set forth in Quit Claim Deed recorded October 19, 1995, Reel 3653, Image 1135, as Document No. <u>7139672</u>, including terms, conditions, restrictions and provisions relating to the use and maintenance therein.

#### WELLS STREET AIR RIGHTS EASEMENT

That portion of that certain elevated enclosed structure, including air rights appurtenant thereto, lying within the following described traverse and below 110.00 feet, city datum, being a part of West Wells Street as originally platted in Plat of the Town of Milwaukee on the West Side of the River in the Northeast ¼ of Section 29, and part of West Wells Street as presently opened in Plat of the East Half in the Northwest ¼ of section 29, Township 7 North, Range 22 East, in the City of Milwaukee, County of Milwaukee, State of Wisconsin, bounded and described as follows:

Commencing at the Northwest corner of Parcel 1 in Certified Survey Map No. 6234: thence N 89°18'10" E along the north line of said Parcel 1, 45,46 feet to the point of beginning of the WELLS STREET AIR RIGHTS EASEMENT to be described, the ground elevation is 16.2 feet (city datum), the bottom of easement elevation is 32.0 feet (city datum), and the top of easement elevation is 110.0 feet (city datum); thence N 00°41'45" W, 79.98 feet to a point on the north line of West Wells Street, the ground elevation is 15.9 feet (city datum), the bottom of easement elevation is 32.0 feet (city datum), and the top of easement elevation is 110.0 feet (city datum); thence N 89°19'45" E, along the north line of West Wells Street 138.50 feet to a point, the ground elevation is 14.3 feet (city datum), the bottom of easement elevation is 32.0 feet (city datum), and the top of easement elevation is 110.0 feet (city datum); thence travel vertically downward 3.00 feet to a point, the ground elevation is 14.3 feet (city datum), the bottom of easement elevation is 29.0 feet (city datum), and the top of easement elevation is 110.0 feet (city datum); thence continuing N 89°19'45" E, along said north line 375.00 feet to a point, the ground elevation is 12.1 feet (city datum), the bottom of easement elevation is 29.0 feet (city datum), and the top of easement elevation is 110.0 feet (city datum); thence travel vertically downward 1.00 feet to a point, the ground elevation is 12.1 feet (city datum), the bottom of easement elevation is 28.0 feet (city datum), and the top of easement elevation is 110.0 feet (city datum); thence continuing N 89°19'45" E, along said north line 87.50 feet to a point, the ground elevation is 11.1 feet (city datum), the bottom of easement elevation is 28.0 feet (city datum), and the top of easement elevation is 110.0 feet (city datum); thence S 00°41'45" E, 79.70 feet to a point on the north line of said Parcel 1, the ground elevation is 11.8 feet (city datum), the bottom of easement elevation is 28.0 feet (city datum), and the top of easement elevation is 110.0 feet (city datum); thence S 89°18'10" W, along said north line 87.50 feet to a point, the ground elevation is 11.8 feet (city datum), the bottom of easement elevation is 28.0 feet (city datum), and the top of easement elevation is 110.0 feet (city datum); thence travel vertically upward 1.00 feet to a point, the ground elevation is 11.8 feet (city datum), the bottom of easement elevation is 29.0 feet (city datum), and the top of easement elevation is 110.0 feet (city datum); thence continuing S. 89°18'10" W, along said north line 375.00 feet to a point, the ground elevation is 14.0 feet (city datum), the bottom of easement elevation is 29.0 feet (city datum), and the top of easement elevation is 110.0 feet (city datum); thence travel vertically upward 3.00 feet to a point, the ground elevation is 14.0 feet (city datum), the bottom of easement elevation is 32.0 feet (city datum), and the top of easement elevation is 110.0 feet (city datum); thence continuing S 89°18'10" W, along said north line 138.50 feet to the point of beginning, the ground elevation is 16.2 feet (city datum), the bottom of easement elevation is 32.0 feet (city datum), and the top of easement elevation is 110.0 feet (city datum), said parcel of land containing 47,983 SF, or 1.10 Acre more or less, includes a volume of 3,806,388 Cubic Feet of air space.



2033 West Howard Ave. Milwaukee, WI 53221 Phone: 414-282-6905 Fax: 414-282-6955

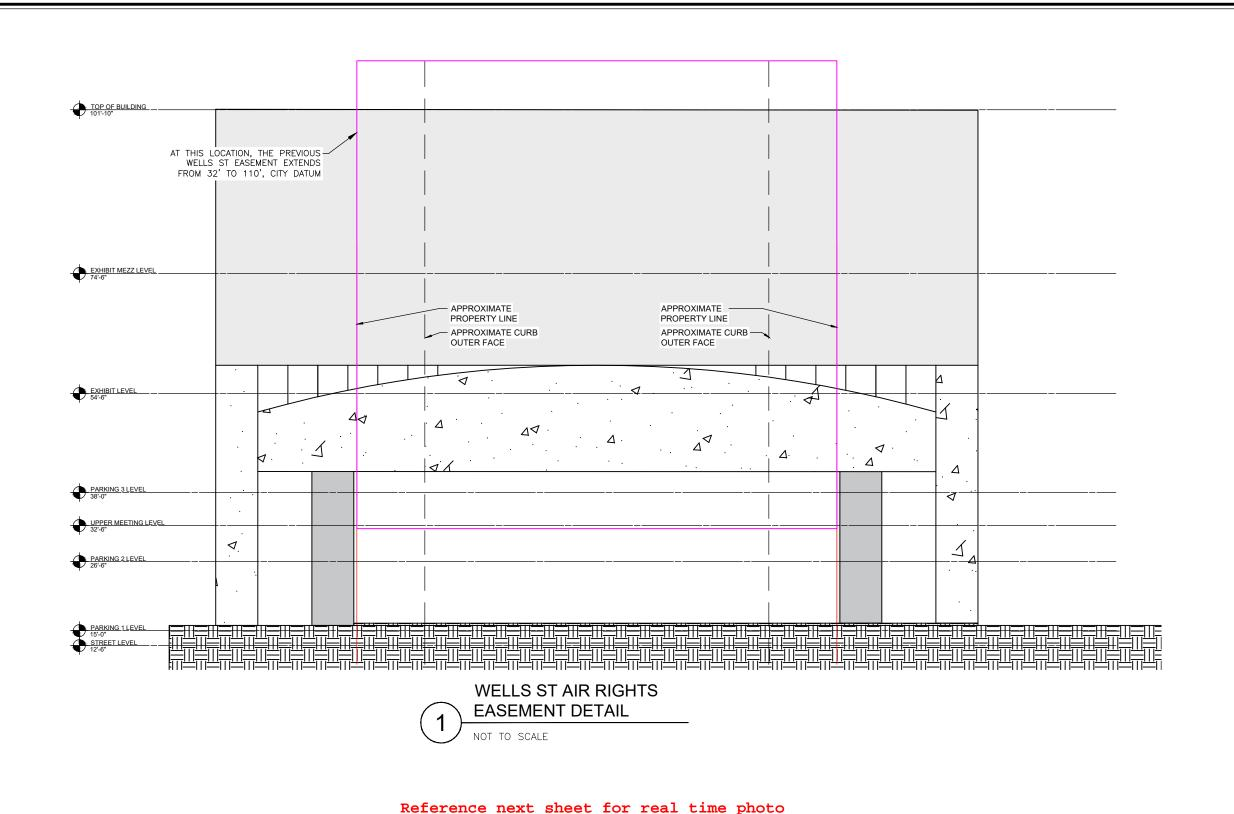
# DISTRICT

400 W. WISCONSIN AVE MILWAUKEE, WI 53203

## **EASEMENT EXHIBIT A**

Milwaukee, WI

DESIGN BY:	CEI PROJECT:
DLK	60-12124
DRAWN BY:	DATE:
MDG	12-13-2021
CHECKED BY: DLK	SHEET NO:



WISCONSIN CENTER DISTRICT

WCD EXPANSION T AIR RIGHTS EASEMENT DETAILS

WCD ST AIR

WELLS

CEI PROJECT 60-12124 DESIGN BY:

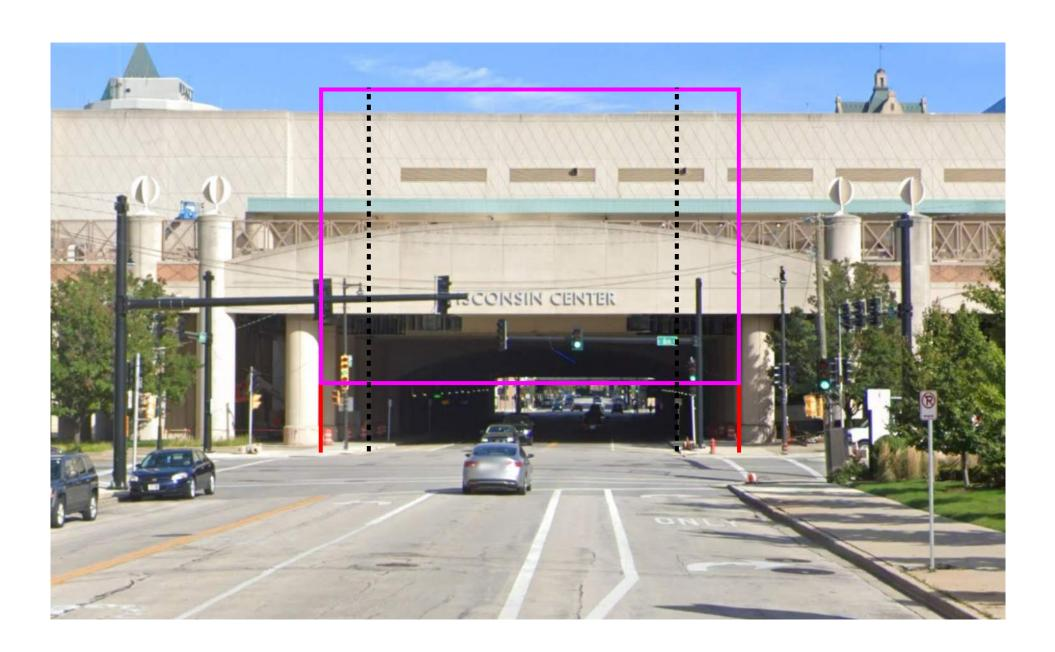
DLK DRAWN BY: MDG CHECKED BY: DLK DATE: 11/03/202

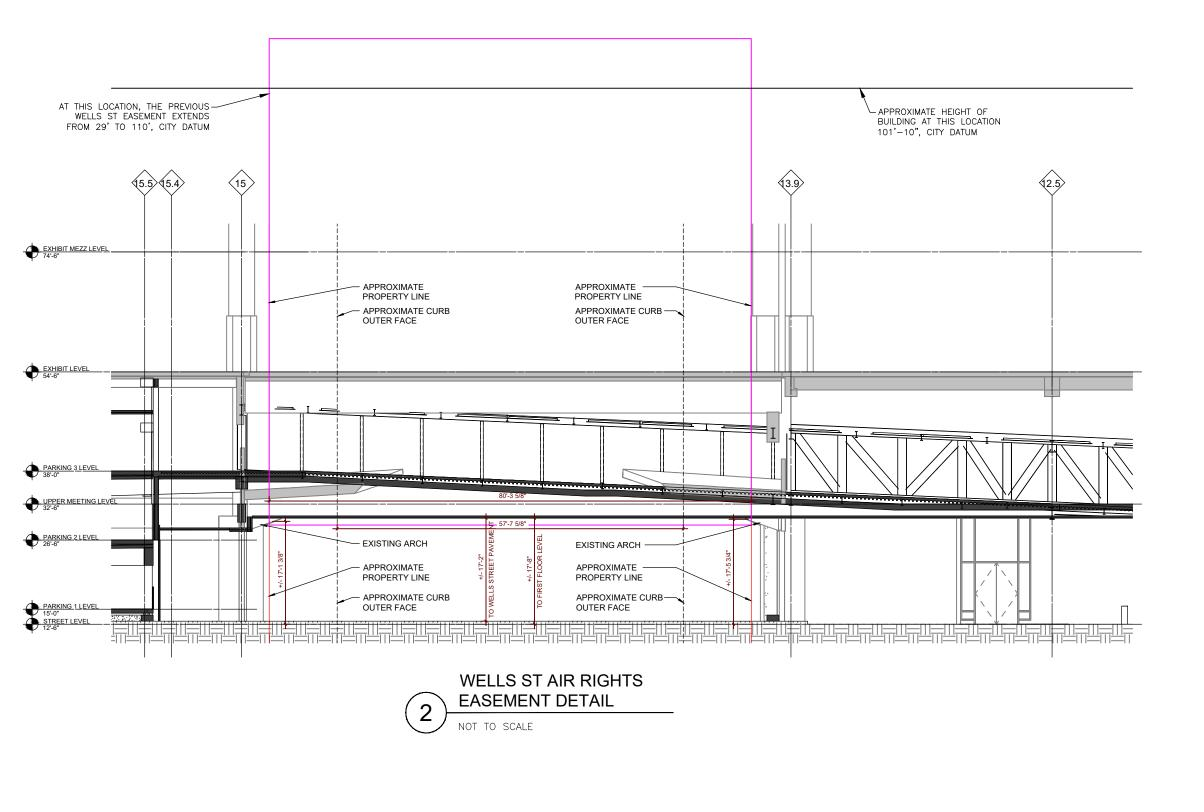
SHEET NO:

EX-4.1

400 W. WISCONSIN AVE MILWAUKEE, WI 53203

COLLINS ENGINEERS, INC. ASSUMES NO RESPONSIBILITY FOR DAMAGES, LIABILITY, OR COSTS RESULTING FROM CHANGES OR ALTERATIONS MADE TO THIS PLAN WITHOUT THE EXPRESSED WRITTEN CONSENT OF COLLINS ENGINEERS, INC.





Reference next sheets for renderings of new building connector within air space lease

COLLINS ENGINEERS, INC. ASSUMES NO RESPONSIBILITY FOR DAMAGES, LIABILITY, OR COSTS RESULTING FROM CHANGES OR ALTERATIONS MADE TO THIS PLAN WITHOUT THE EXPRESSED WRITTEN CONSENT OF COLLINS ENGINEERS, INC.

T CENTER DISTRICT

400 W. WISCONSIN AVE MILWAUKEE, WI 53203

WCD EXPANSION WELLS ST AIR RIGHTS EASEMENT DETAILS

CEI PROJECT 60-12124 DESIGN BY: DLK

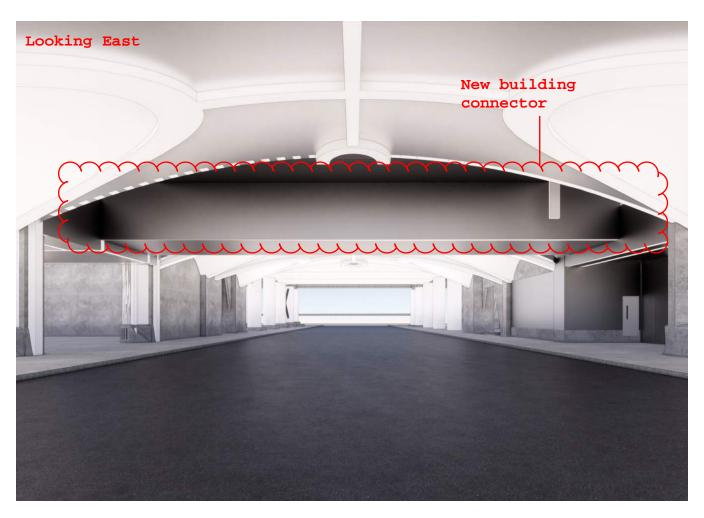
DRAWN BY:


CHECKED BY:

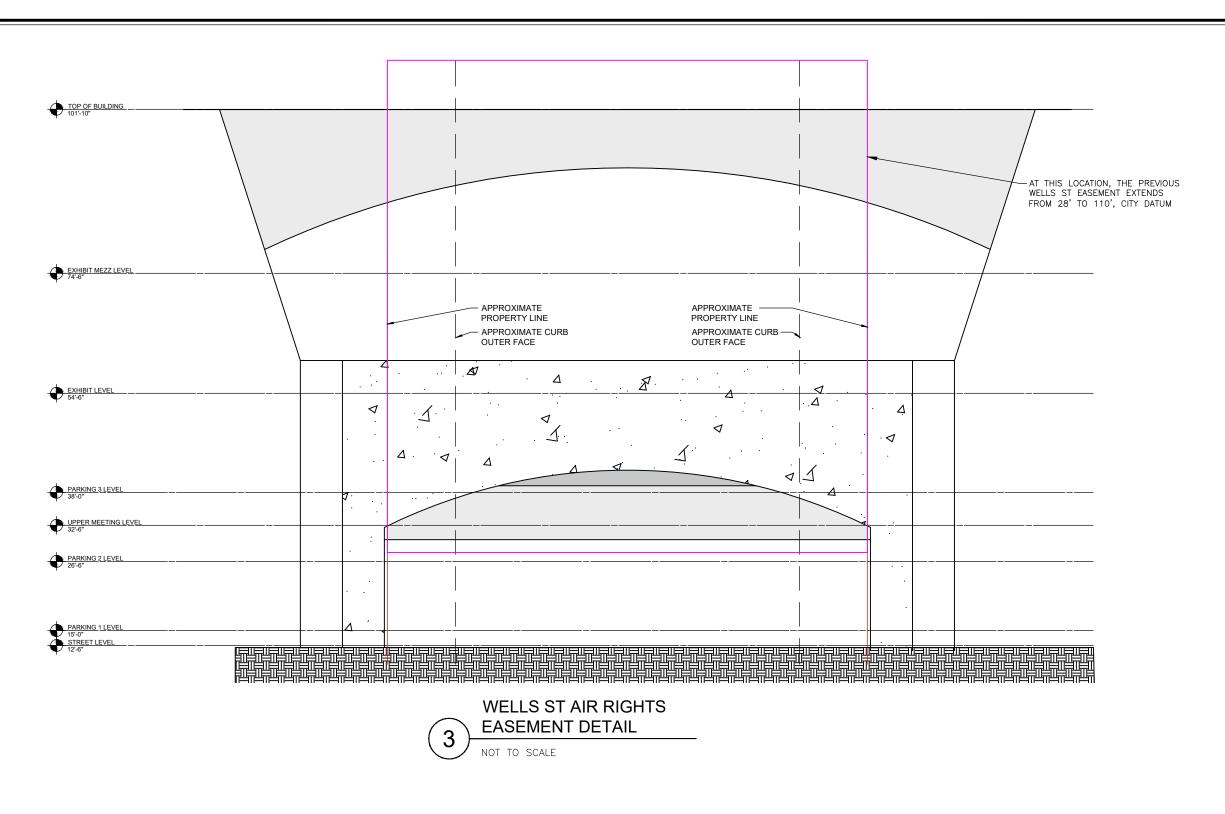
**DATE:** 11/03/2021

SHEET NO:

EX-4.2







Reference next sheet for real time photo

COLLINS ENGINEERS, INC. ASSUMES NO RESPONSIBILITY FOR DAMAGES, LIABILITY, OR COSTS RESULTING FROM CHANGES OR ALTERATIONS MADE TO THIS PLAN WITHOUT THE EXPRESSED WRITTEN CONSENT OF COLLINS ENGINEERS, INC.

CEI PROJECT 60-12124 DESIGN BY: DLK DRAWN BY: MDG CHECKED BY: DLK DATE: 11/03/2021

SHEET NO:

EX-4.3

WISCONSIN CENTER DISTRICT

VCD EXPANSION T AIR RIGHTS EASEMENT DETAILS

WCD

ST

WELLS

400 W. WISCONSIN AVE MILWAUKEE, WI 53203

