

Air or Subterranean Space Lease Petition



809 N. Broadway, 1st Floor / Milwaukee, WI 53202-3617 / 414-286-8208

		Revision
Make check payable to City of Milwaukee.		12.13.21
Application fee is non-refundable.	Date 7/27/2021	
O THE HONORABLE, THE COMMON COUNCIL OF THE C	TY OF MILWAUKEE:	
he undersigned Wisconsin Center District		
(state whether petitioner is an individual, co-pe espectfully petitions the Common Council of the City of Milwauk and (4) of the Wisconsin Statutes, that the following space lease be	ee, according to the provisions of	of Section 66.048(3)
Reference attached legal description for air rights at skybrid	ge over Vel R. Phillips Ave.	
- New Structure		
f which building plans, plot plans and descriptive data showing the roposed structure and its relationship to adjoining buildings are he	erewith submitted.	nd size of the
he petitioners are the owners in fee of the following described rea	l property:	
also known by street and number as 400	and W Wisconsin Av	е
hich property is located on both sides of that portion of the (stree		be so leased.
	and up on between the City of M	
This petition is subject to such terms and conditions as may be agreetitioner, which terms and conditions shall be set forth in a writter Wisconsin Statutes. The leasing of such space shall be subject to a of Milwaukee that such space is not needed for street, alley or otherwed by such leasing, and upon such determination as shall be audilwaukee. Signal	n lease pursuant to Section 66 0 a determination by the Common or public purpose and that the put thorized by ordinance duly pass	8(3) and (4), Council of the City blic interest will to
etitioner, which terms and conditions shall be set forth in a writter Visconsin Statutes. The leasing of such space shall be subject to a f Milwaukee that such space is not needed for street, alley or othe erved by such leasing, and upon such determination as shall be autiliwaukee. Signal	n lease pursuant to Section 66.0 determination by the Common or public purpose and that the put thorized by ordinance duly pass	8(3) and (4), Council of the City blic interest will to
etitioner, which terms and conditions shall be set forth in a writter Visconsin Statutes. The leasing of such space shall be subject to a f Milwaukee that such space is not needed for street, alley or othe erved by such leasing, and upon such determination as shall be autiliwaukee. Signal	n lease pursuant to Section 66 0 determination by the Common or public purpose and that the put thorized by ordinance duly pass	8(3) and (4), Council of the City blic interest will to
etitioner, which terms and conditions shall be set forth in a writter Visconsin Statutes. The leasing of such space shall be subject to a f Milwaukee that such space is not needed for street, alley or othe erved by such leasing, and upon such determination as shall be au filwaukee. Signal Addr.	n lease pursuant to Section 66 0 determination by the Common or public purpose and that the put thorized by ordinance duly pass	8(3) and (4), Council of the City blic interest will to



ATTACHMENT OF THE APPLICATION

TO: TECH TEAM, 809 N. BROADWAY, MILWAUKEE, WI 53202

FROM: DAN WEISS, CAA ICON

SUBJECT: WISCONSIN CENTER EXPANSION AIR RIGHTS - CONTACTS

DATE: 7/27/2021 Revision #4 to City on 12.13.21

CC: MIKE ABRAMS, CAA ICON; DAWN SCHMIDT, CITY OF MILWAUKEE

Contacts for the Wisconsin Center Expansion Air Rights:

Dan Weiss
CAA ICON (Owner's Representative)
414.345.0110
daniel.weiss@caaicon.com

Mike Abrams
CAA ICON (Owner's Representative)
303.210.7860
mike.abrams@caaicon.com

ALTA/ACSM LAND TITLE SURVEY BEING IN THE SOUTHEAST ¼ OF THE NORTHWEST ¼ AND THE SOUTHWEST ¼ OF THE NORTHEAST ¼ OF SECTION 29 TOWNSHIP 7 NORTH, RANGE 20 EAST, IN THE CITY OF MILWAUKEE, MILWAUKEE COUNTY, WISCONSIN. N. LINE OF NE 1/4 OF SECTION 29-7-22 20194603925 - N. 4TH ST. SKYWALK Building Sq. Ft. = 19260 STORM 106-BLOCK 53 CATCH 12 BLOCK 54 CATCH 92 —COMB23 S. LINE OF NW 1/4 OF SECTION 29-7-22 Center Witness 29-7-19 29-7-19 Falls in Building Brass Cap in Sidewalk ALTA/ACSM AREA 2 PARCEL 2 **EASEMENT DETAIL** COLLINS ENGINEERS, INC. ASSUMES NO RESPONSIBILITY FOR DAMAGES, LIABILITY, OR COSTS RESULTING FROM CHANGES OR ALTERATIONS MADE TO THIS PLAN WITHOUT THE EXPRESSED WRITTEN CONSENT OF COLLINS ENGINEERS, INC.

G:\12124 - WCD ALTA SURVEY\CAD\BASE FILES\XS-12124.DWG 02/07/2020 02:44:19 PM

DIGGERS HOTLINE:

DIGGERS HOTLINE PLANNING-LOCATE REQUESTS WERE PLACED ON FIELD LOCATIONS WERE COMPARED TO AS BUILT PLANS AND UNMARKED UTILITIES WERE ADDED WHEREVER POSSIBLE.

TICKET NUMBERS: 20194603779 - W. WISCONSIN AVE. 20194603820 - W. WELLS ST.

20194603850 - W. KILBOURN AVE. 20194603870 - W. STATE ST. 20194603905 - N. 6TH ST.

UTILITY DISCLAIMER:

THE LOCATION OF EXISTING UTILITIES AS SHOWN ON THE PLANS THE ACCURACY OR COMPLETENESS OF THE INFORMATION GIVEN ON THE DRAWINGS WITH REGARD TO EXISTING UTILITIES.

BENCH MARK INFORMATION:

HYDRANT AT THE SE CORNER OF 4TH ST. AND KILBOURN ST. N. BOLT TOP FLANGE, ELEV.: 12.07

HYDRANT AT THE SW CORNER OF 6TH ST. AND KILBOURN ST. N. BOLT TOP FLANGE, ELEV.: 17.23

UTILITY PROVIDERS:

American Transmission	(262)	446-9821
AT&T Transmission	(800)	241-3624
MCI	(800)	289-3427
City of Milwaukee	(414)	286-3250
Milwaukee Metropolitan Sewerage District	(414)	617-6083
Windstream	(800)	289-1901
AT&T Distrubution	(262)	446-9821
Time Warner Cable	(414)	228-5179
Uniti Fiber LLC	(262)	446-9821
WE Energies	(414)	563-0051
WE Energies	(414)	221-2290
State of Wisconsin Division of Facilities	(608)	266-1485
Level 3/ Centurylink	(877)	366-8344
Wisconsin DOT Southeast Region	(603)	288-9175
US Signal	(616)	430-7327

LEGEND:

⊕⊕ - CHISELED X/T PROPERTY CORNERS SET

- SANITARY SEWER MANHOLE - WATER MANHOLE

- WATER VALVE

- FIRE HYDRANT

- CATCH BASIN

- STORM SEWER MANHOLE

- ELECTRICAL MANHOLE - BES FROM PLANS

- COMMUNICATIONS MANHOLE

- STEAM MANHOLE

- POLE BOX

✓ - UTILITY POLE - GAS VALVE

- TREE (CONIFEROUS/DECIDUOUS) - BES ELECTRICAL VAULT

————— - SANITARY SEWER

———— - WATER MAIN ---sto --- STORM SEWER

———st—— - STEAM UTILITY ———- ELECTRICAL UTILITY

-- T---T-- TELECOMMUNICATIONS UTILITY


———- GAS UTILITY

— — — - BES UTILITY - TRAFFIC LANE MARKING

- PARKING LOT MARKING

- BUILDING

- OVERHEAD BUILDING



CEI PROJECT: 60-12124

02/03/2020 SCALE: 1' = 40'

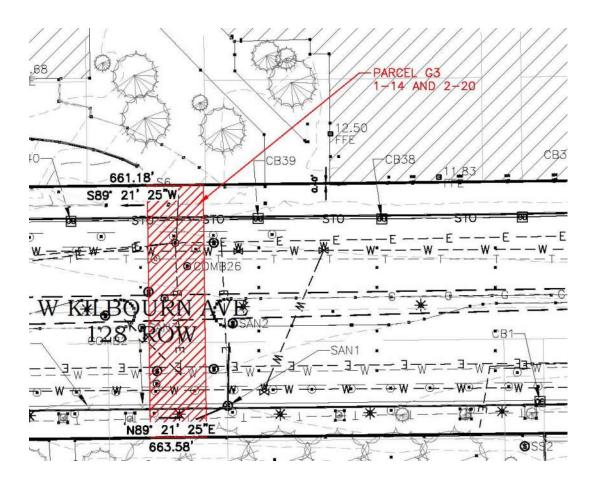
SHEET NO:

MDG

DESIGN BY:

DRAWN BY:

CHECKED BY:

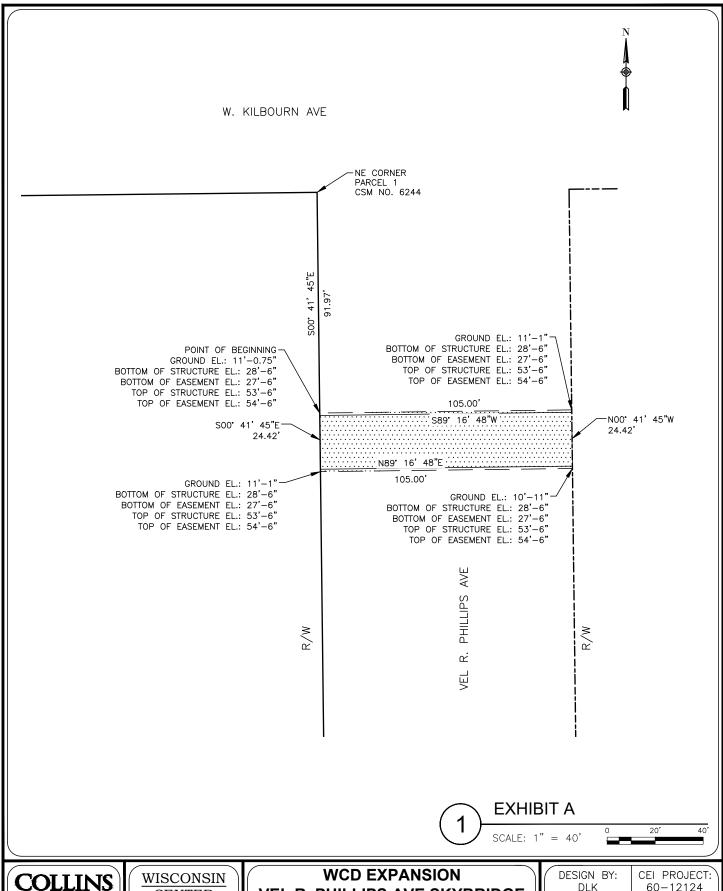


- Covenants, air space rights, reverter clause as set forth in Quit Claim Deed recorded October 19, 1995, Reel 3653, Image 1135, as Document No. <u>7139672</u>, including terms, conditions, restrictions and provisions relating to the use and maintenance therein.
- Covenants, air space rights, reverter clause as set forth in Quit Claim Deed recorded October 19, 1995, Reel 3653, Image 1135, as Document No. <u>7139672</u>, including terms, conditions, restrictions and provisions relating to the use and maintenance therein.

VEL R. PHILLIPS AVE SKYBRIDGE AIR RIGHTS EASEMENT

A cube of air space above a parcel of land located in in the Southeast ¼ of the Northwest ¼ Section and the Southwest ¼ of the Northeast ¼ of Section 29, Township 7 North, Range 22 East, in the City of Milwaukee, Milwaukee County, Wisconsin, more particularly described as follows:

Commencing at the Northeast corner of Parcel 1 of CSM No. 6244; thence S 00°41'45" E along the east line of said Parcel 1 also being the west line of Vel R. Phillips Avenue, 91.97 feet to the point of beginning of the VEL R. PHILLIPS SKYBRIDGE AIR RIGHTS EASEMENT, the ground elevation is 11.1 feet (city datum), the bottom of easement elevation is 27.5 feet (city datum), and the top of easement elevation is 54.5 feet (city datum); thence continuing S 00°41'45" E, along said west line of Vel R Phillips Avenue 24.42 feet where the ground elevation is 11.1 feet (city datum), the bottom of easement elevation is 27.5 feet (city datum), and the top of easement elevation is 54.5 feet (city datum); thence N 89°16'48" E, 105.00 feet to the east line of Vel R Phillips Avenue where the ground elevation is 10.9 feet (city datum), the bottom of easement elevation is 27.5 feet (city datum), and the top of easement elevation is 54.5 feet (city datum); thence N 00°41'45" W, along said east line 24.42 feet where the ground elevation is 11.1 feet (city datum), the bottom of easement elevation is 27.5 feet (city datum), and the top of easement elevation is 54.5 feet (city datum); thence S 89°16'48" W, 105.00 feet to the point of beginning where the ground elevation is 11.1 feet (city datum), the bottom of easement elevation is 27.5 feet (city datum), and the top of easement elevation is 54.5 feet (city datum), said parcel of land containing 2,564 SF, or 0.06 Acre more or less, which is contained within a horizontal plane of which is above elevation 27.50 feet and below elevation 54.50 feet and is 27.00 feet in height and includes a volume of **69,228 Cubic Feet** of air space.



2033 West Howard Ave. Milwaukee, WI 53221 Phone: 414-282-6905 Fax: 414-282-6955

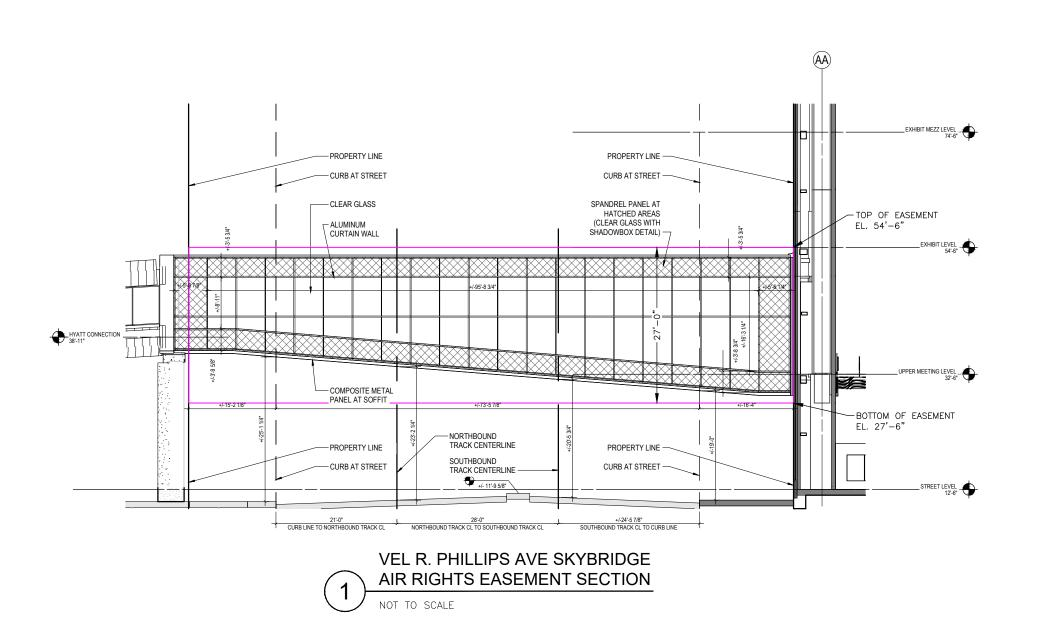
CENTER DISTRICT

400 W. WISCONSIN AVE MILWAUKEE, WI 53203

VEL R. PHILLIPS AVE SKYBRIDGE AIR RIGHTS EASEMENT **EXHIBIT A**

Milwaukee, Wl

DESIGN BY: DLK DRAWN BY:	CEI PROJECT: \ 60-12124 DATF:
MDG	12-13-2021
CHECKED BY: DLK	SHEET NO:



AIR WCD EXPANSION R. PHILLIPS AVE SKYBRIDGE RIGHTS EASEMENT DETAILS

WISCONSIN CENTER DISTRICT

400 W. WISCONSIN AVE MILWAUKEE, WI 53203

VEL

DESIGN BY: DLK DRAWN BY: MDG CHECKED BY: DLK DATE: 11/03/202

CEI PROJECT 60 - 12124

SHEET NO: EX-3.1

COLLINS ENGINEERS, INC. ASSUMES NO RESPONSIBILITY FOR

DAMAGES, LIABILITY, OR COSTS RESULTING FROM CHANGES OR ALTERATIONS MADE TO THIS PLAN WITHOUT THE EXPRESSED WRITTEN CONSENT OF COLLINS ENGINEERS, INC.





