
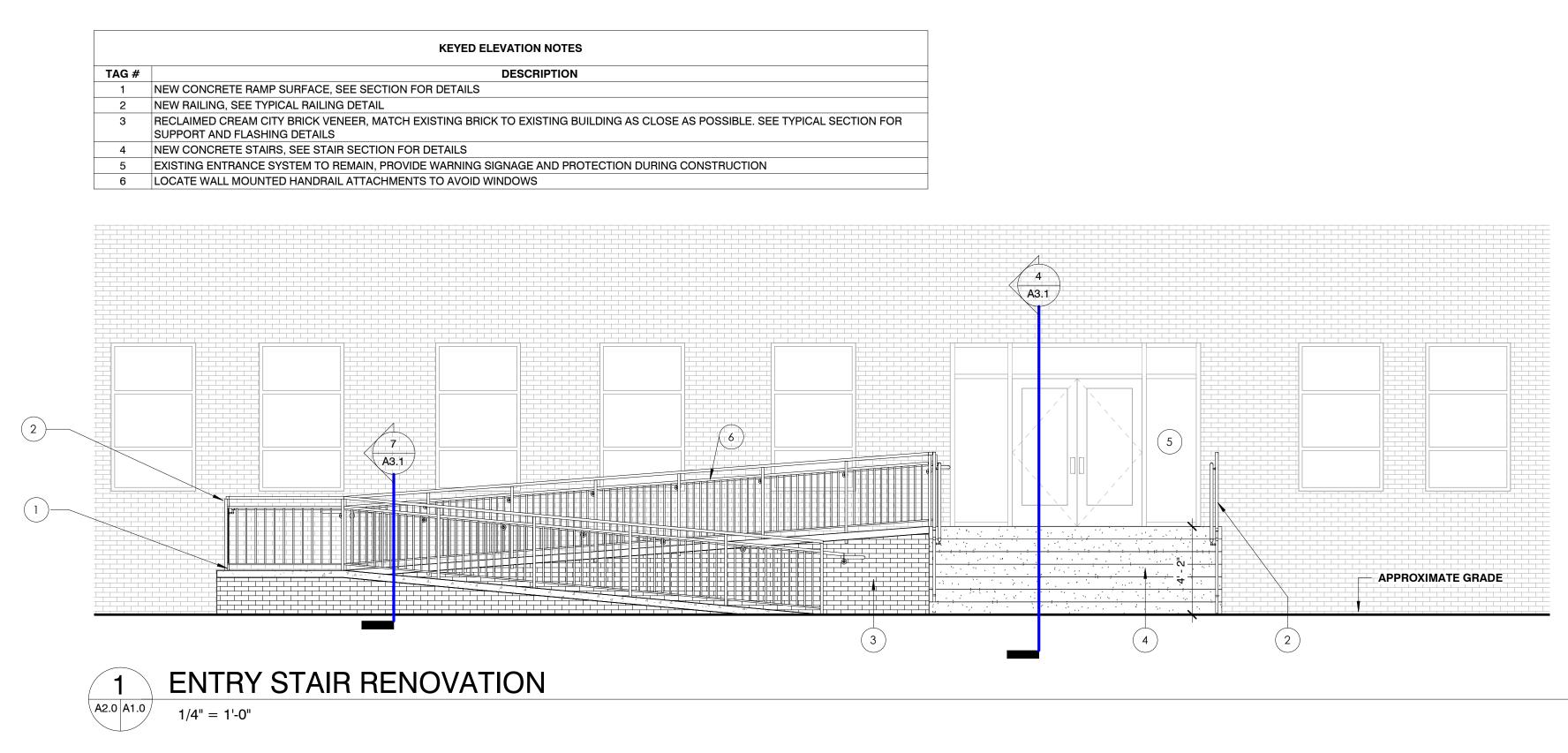
GENERAL NOTES:

- ALL WORK UNDER THIS CONTRACT SHALL BE PERFORMED IN STRICT COMPLIANCE WITH ALL LOCAL CODES, ORDINANCES AND REGULATIONS Α. OF THE GOVERNMENT AUTHORITIES HAVING JURISDICTION.
- CONTRACTOR SHALL OBTAIN ALL PERMITS REQUIRED TO PERFORM WORK IN ACCORDANCE WITH REQUIREMENTS AND PROCEDURES OF ANY В. AND ALL AUTHORITIES HAVING JURISDICTION.
- CONTRACTOR SHALL FIELD VERIFY ALL EXISTING CONDITIONS, DIMENSIONS, AND COORDINATES. THE CONTRACTOR SHALL NOTIFY THE C. ARCHITECT OF ANY DISCREPANCIES BETWEEN EXISTING CONDITIONS AND THE CONTRACT DOCUMENTS.
- D. CONTRACTOR SHALL REVIEW ALL CONTRACT DOCUMENTS AND NOTIFY THE ARCHITECT OF ANY CONCERNS PRIOR TO STARTING WORK. DO NOT SCALE THE DRAWINGS. IF A CONTRADICTION OCCURS WITHIN THE CONTRACT DOCUMENTS OR INFORMATION IS UNCLEAR, THE E. CONTRACTOR SHALL NOTIFY THE ARCHITECT FOR CLARIFICATION.
- F. CONTRACTOR SHALL COORDINATE WITH THE WORK OF OTHERS NOT INCLUDED IN THE THIS CONTRACT AS DIRECTED BY THE OWNER.
- ALL PLAN DIMENSIONS ARE TO FACE OF MASONRY VENEER OR FACE OF WALL FINISH, U.N.O. G.
- H. ALL VERTICAL DIMENSIONS TO BE ABOVE FINISH FLOOR (A.F.F.) U.N.O.
- THE WORD ALIGN AS USED IN THESE DOCUMENTS SHALL MEAN TO ACCURATELY LOCATE FINISH FACES IN THE SAME PLANE. Ι.





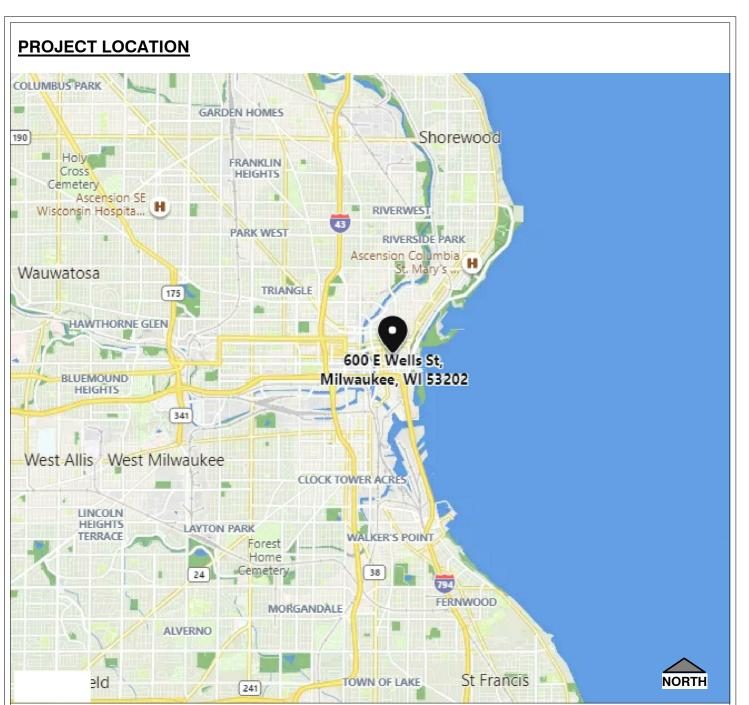


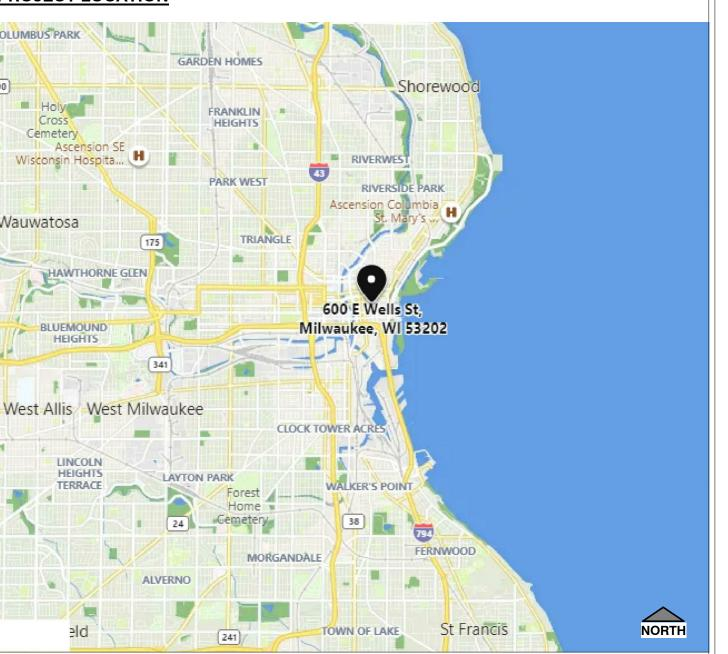
APPROVED

By Tim Askin - Milwaukee HPC at 2:19 pm, Nov 29, 2021

STAIR AND RAMP RENOVATION FOR: ST. JOHN CATHEDRAL 600 E. WELLS STREET MILWAUKEE, WI

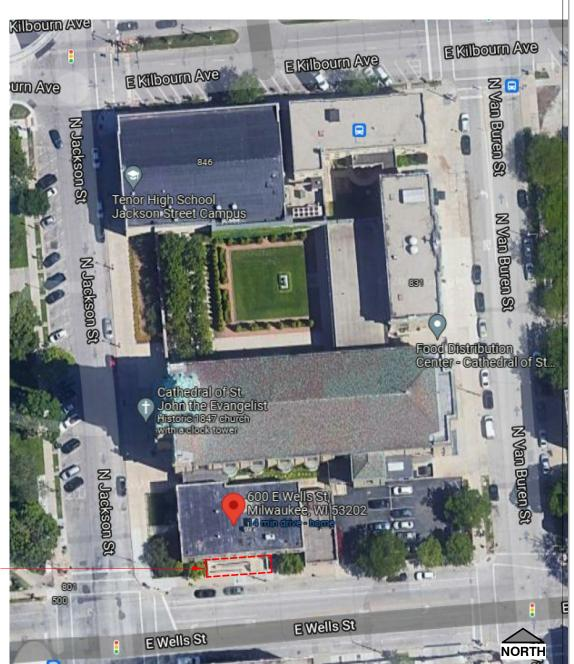
EXISTING PHOTO OF EAST ELEVATION.





A1.0 A3.1

COMPLEX MAP & WORKSITE LOCATION



RAMP & STAIR TO BE REPLACED

SHEET LIST

Architectural

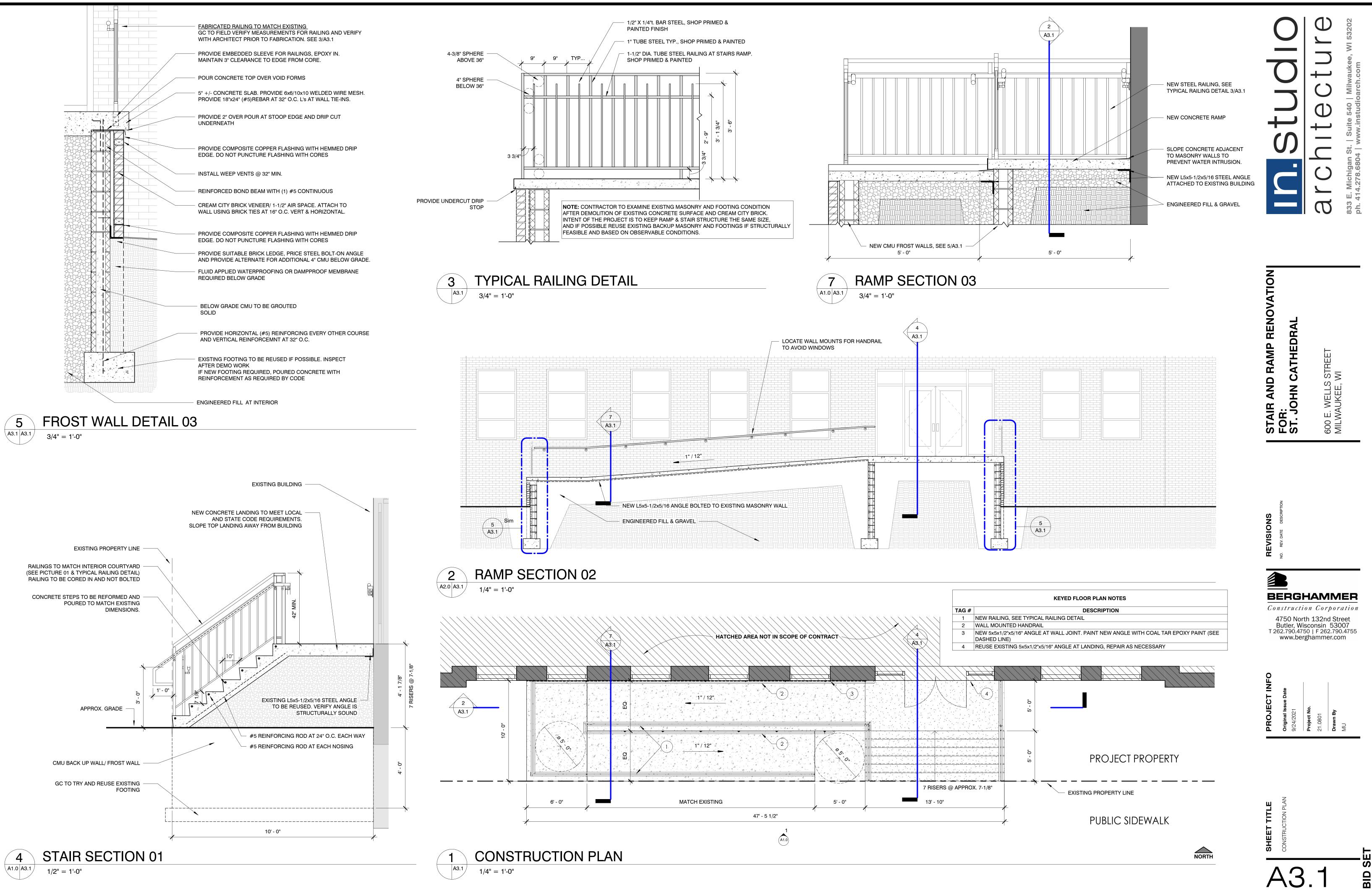
TITLE SHEET, SHEET INDEX, LOCATION MAP

CONSTRUCTION PLAN





© in. studio architecture, Ilc.





© in. studio architecture, Ilc.