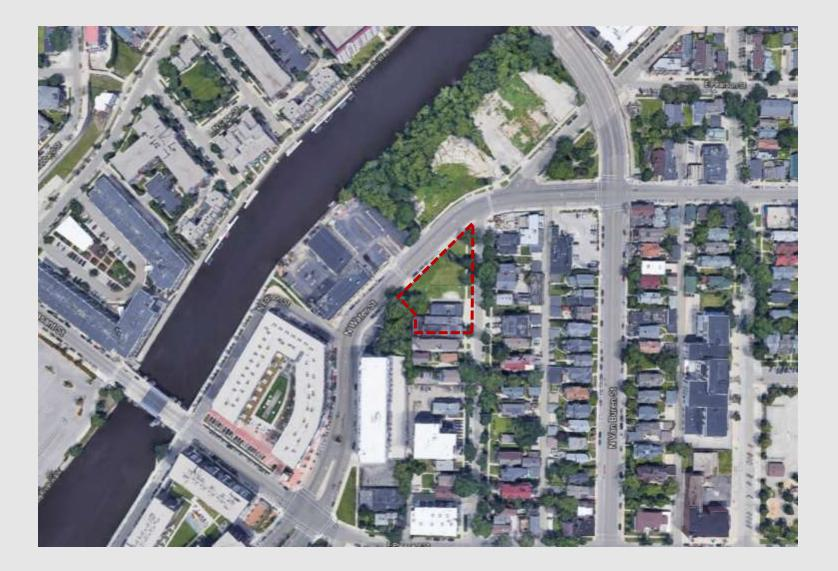
File No. 220626. Substitute resolution relating to a Minor Modification to the Detailed Planned Development known as Elevation 1659 to allow changes to the design of a previously approved multi-family residential building located at 1659 North Jackson Street, on the west side of North Jackson Street, east of North Water Street, in the 3rd Aldermanic District.



## File No. 220626. Site context.



View from Water Street looking southwest






View from Water Street looking northeast



View from Jackson St looking northwest

File No. 220626. Consistency with the Comprehensive Plan.



## Northeast Side Area Plan & Downtown Plan

- Northeast Side: establish a stronger visual and physical connection from Brady Street to the Park East and the Water Street Corridor, support the creation of a Transit Oriented Development node near the intersection of Holton and Brady
- Downtown: reinforce connection between downtown and lower east side, create a sense of place at the intersection of Brady, Water and Jackson Streets.
- The proposal is consistent with the recommendations of both Area Plans.



09.20.22











VIEW FROM JACKSON LOOKING NORTH



VIEW FROM JACKSON LOOKING SOUTH





VIEW FROM JACKSON LOOKING NORTH



VIEW FROM JACKSON LOOKING SOUTH









## EXTERIOR MATERIAL PALLETTE - APPROVED






BASE

BODY OF BUILDING:



PRECAST CONCRETE FOUNDATION



TERRACOTTA PANEL LIGHT



TERRACOTTA PANEL DARK

METAL PANEL BAYS









**CIP CONCRETE FOUNDATION** 



SICING-2 CORRUGATED METAL PANEL MATTE BLACK



SIDING-5 METAL PAVEL BAYS WHITE



FIBER CEVENT STRIPS WHITE

SIDING-4 FIBER COMENT STRIPS GRAY

BASE:

PIBER CEMENT PANEL WHITE BODY OF BUILDING:

SIGNG-1:

EXTERIOR MATERIAL PALLETTE - REVISED






BACKLIT PERFORATED METAL PANELS WRAPPING FINGERS AT PRECAST BASE AND ILLUMINATING LANDSCAPING BELOW



FINE FORMLINER TEXTURE AT CIP CONCRETE WALL BASE PARALLEL TO WATER STREET IN LIEU OF PRECAST CONCRETE PANELS



VERTICAL RIB FORMLINER TEXTURE AT CIP CONCRETE WALL BASE FINGERS ALONG WATER STREET IN LIEU OF PRECAST CONCRETE



BUILDIG NAME / ADDRESS CAST INTO CIP CONCRETE WALL PANEL





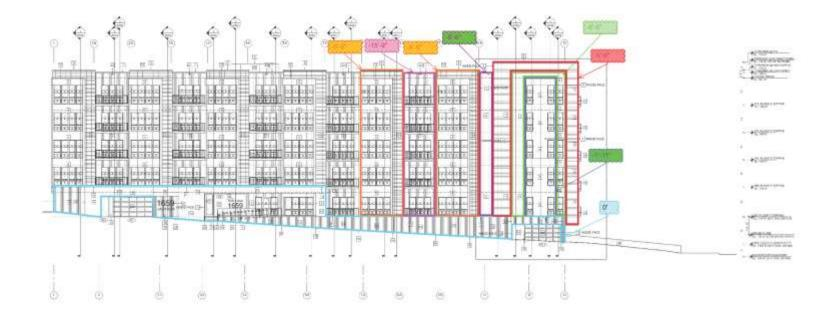




## EAST (JACKSON STREET) ELEVATION - APPROVED

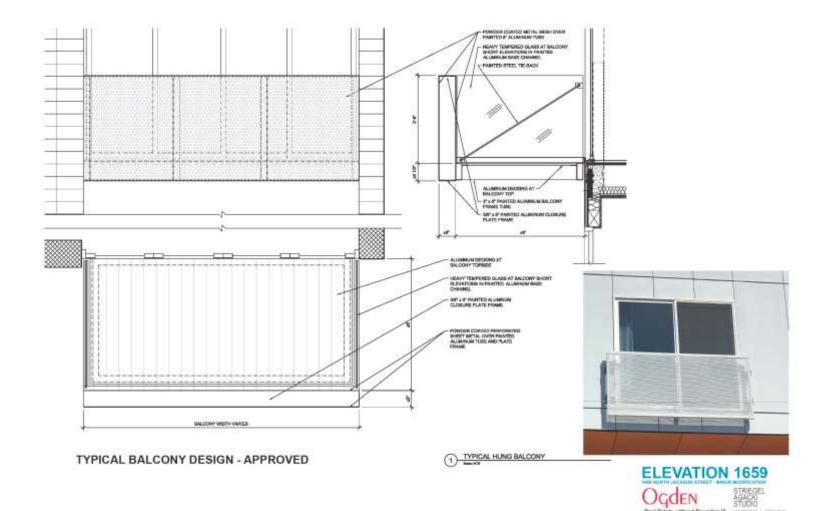






EAST ELEVATION - REVISED ELEVATION DEPTHS





Real Estate without Boundary\*\*

