BLOCK 7 - PARKING STRUCTURE

1215 NORTH 5th STREET MILWAUKEE, WI 53203

DETAILED PLAN DEVELOPMENT SET



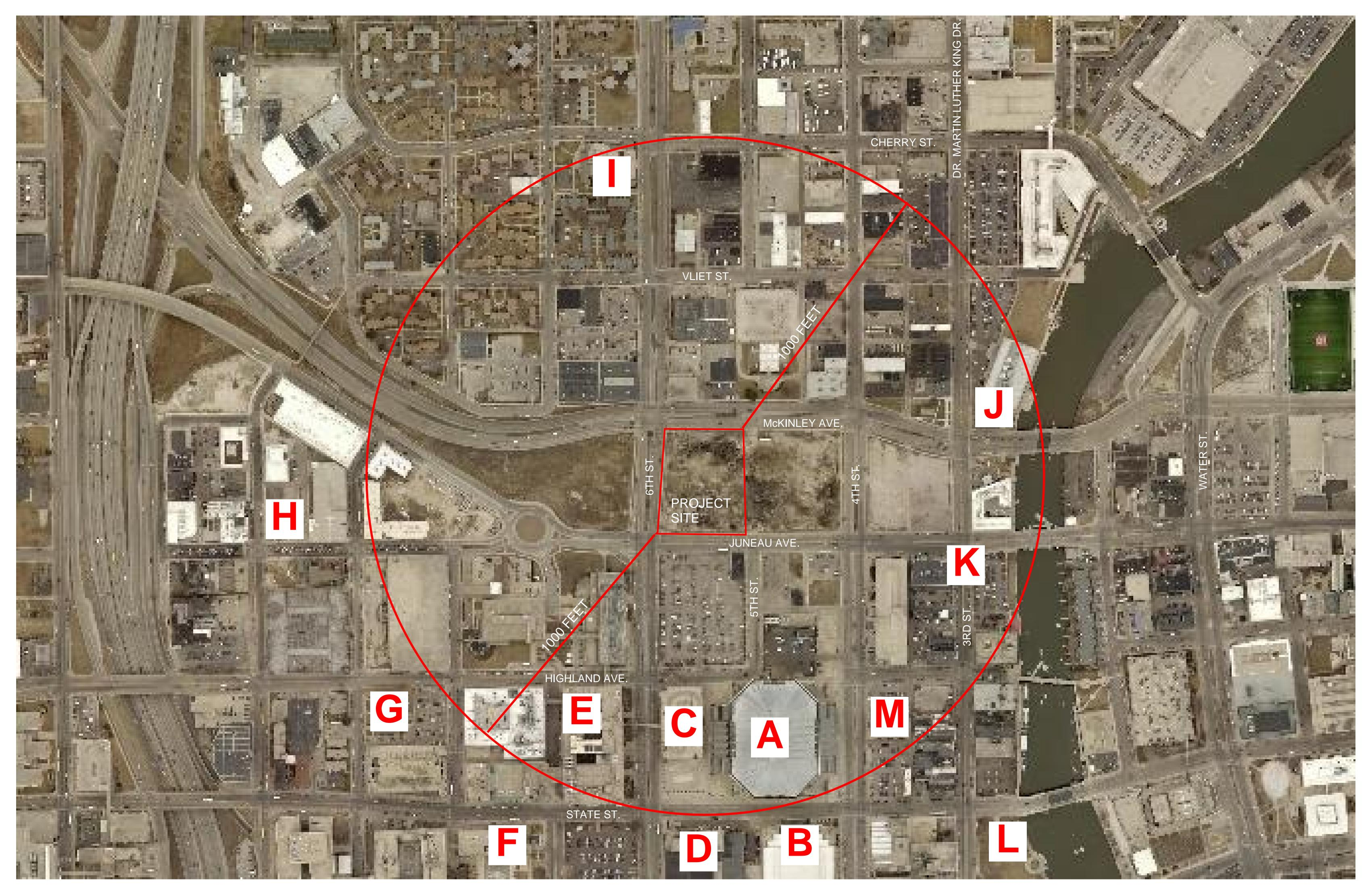












SIGNIFICANT COMMUNITY FACILITIES:

- A. BMO HARRIS BRADLEY CENTER
- B. UW MILWAUKEE PANTHER ARENA
- C. PARKING GARAGE
- D. MILWAUKEE THEATER
- E. MILWAUKEE AREA TECHNICAL COLLEGE
- F. POLICE ADMINISTRATION BUILDINGS
- G. TRINITY LUTHERAN CHURCH
- H. ZILBER PARK / UWM SCHOOL OF PUBLIC HEALTH
- I. BOYS & GIRLS CLUB OF GREATER MILWAUKEE
- J. HAYMARKET SQUARE PARK

K. DR. MARTIN LUTHER KING DRIVE / OLD WORLD THIRD ST.

L. PERE MARQUETTE PARK

M. TURNER HALL

GRÆEF

125 SOUTH 84TH STREET SUITE 401 MILWAUKEE, WI 53214 414 / 259 1500

www.graef-usa.com

CONSULTANT:

BLOCK 7
PARKING STRUCTURE

1215 NORTH 5th STREET MILWAUKEE, WI 53203

PROJECT STATUS:

DETAILED PLAN DEVELOPMENT SET

NUMBER DATE

SHEET INFORMATION:

PROJECT NUMBER: 20150

DATE: 5/9/20

DRAWN BY: BLM

CHECKED BY: JG

APPROVED BY: DLH

SCALE: AS 1

OHEET THEE.

VICINITY MAP

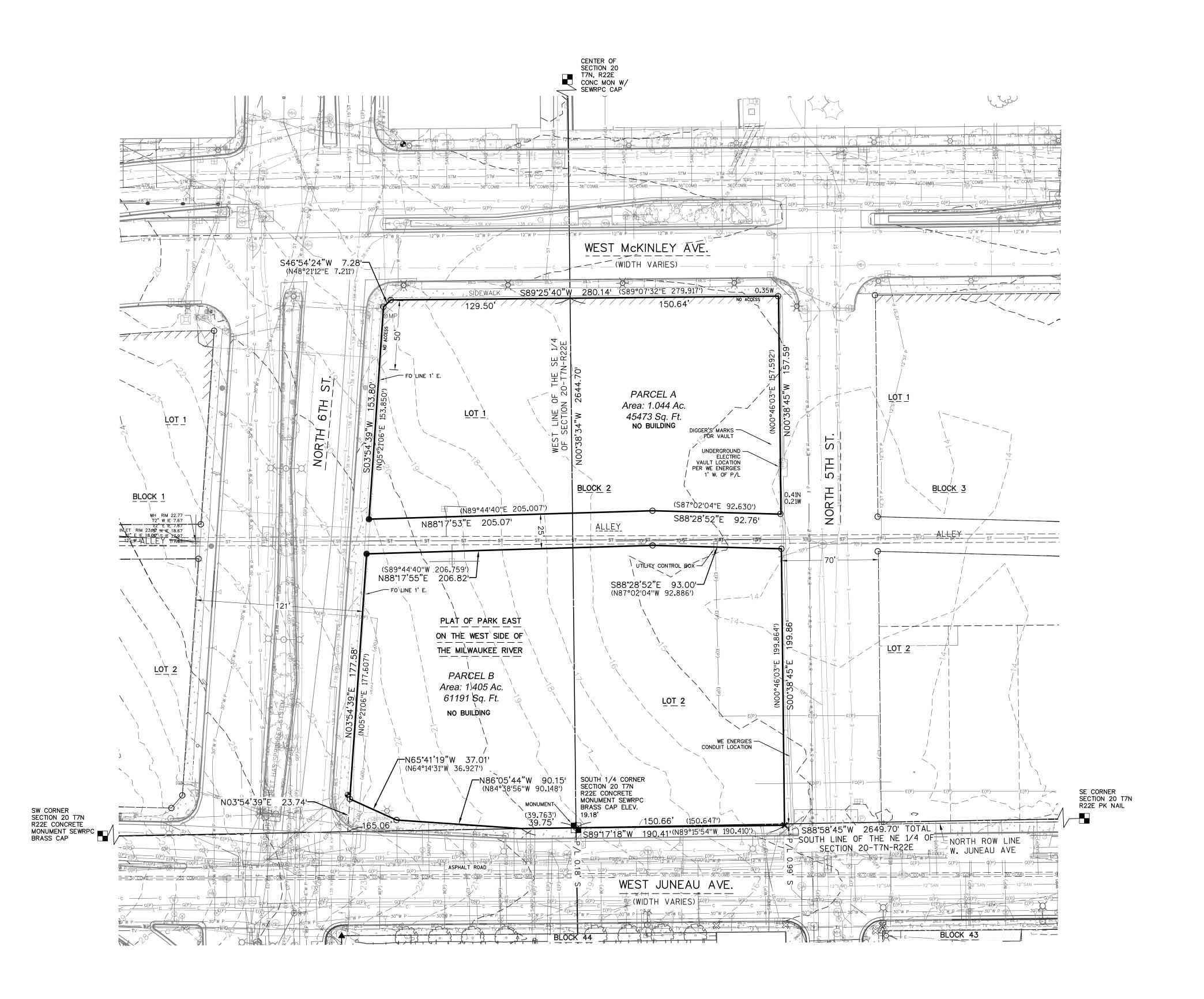
SHEET NUMBER:

B

© 2014 GRAEF

PLAT OF SURVEY

BEING A PART OF THE SW 1/4 OF THE SE 1/4 AND THE SE 1/4 OF THE SW 1/4 OF SECTION 20, AND THE NW 1/4 OF THE NE 1/4 OF SECTION 29, ALL IN TOWN 7 NORTH, RANGE 22 EAST, IN THE CITY OF MILWAUKEE, COUNTY OF MILWAUKEE, STATE OF WISCONSIN.



VICINITY MAP NOT TO SCALE N 1/2 OF SEC. 29, T. 7 N., R. 22 E.

- All distances shown are ground measured distances. • Grid to ground scale factor per SEWRPC is 0.99992542
- All Lines Utility Services, LLC visited site and found no existing utilities. • Title to the estate or interest in the land is at the Effective Date vested in:
- This survey was prepared based on Chicago Title Insurance Company Commitment For Title Insurance, Commitment No. CO-3559, Revision C, effective date January 7, 2016.

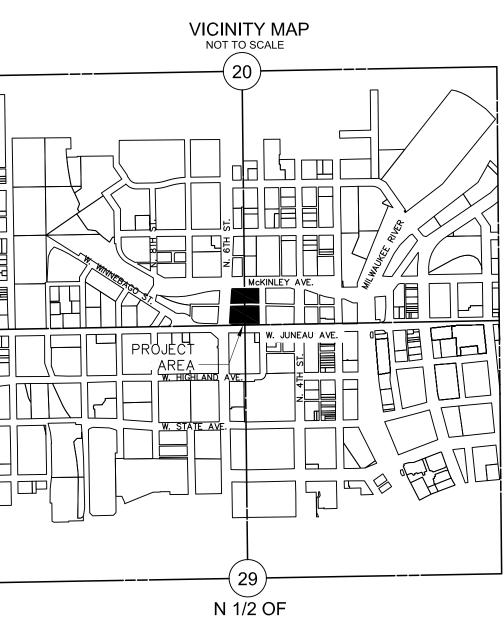


HORIZONTAL DATUM IS THE WISCONSIN STATE PLANE COORDINATE SYSTEM SOUTH ZONE NAD27 NORTH IS REFERENCED TO THE S. LINE OF THE SE 1/4 OF SECTION 20-7-22 PUBLISHED BY SEWRPC AS N88°58'45"E. VERTICAL DATUM IS CITY OF MILWAUKEE DATUM. BENCHMARK IS THE MONUMENT FOR THE N 1/4 CORNER OF SECTION 20-T7N-R22E. ELEV =

ALTHOUGH DIGGERS' HOTLINE WAS NOTIFIED THIS SURVEY DOES NOT GUARANTEE THAT ALL UTILITIES HAVE BEEN LOCATED ON SITE. SOME OF THE UTILITIES MAY HAVE BEEN DRAWN IN PER PLAN BASED ON MAPS RECEIVED FROM MEMBERS NOTIFIED. LACKING EXCAVATION THE EXACT LOCATION OF UNDERGROUND FEATURES CANNOT BE ACCURATELY, COMPLETELY AND RELIABLY DEPICTED. WHERE ADDITIONAL OR MORE DETAILED INFORMATION IS REQUIRED, THE CLIENT IS ADVISED THAT EXCAVATION MAY BE NECESSARY.

SURVEYOR'S CERTIFICATE:

plat of survey is a correct representation of the boundaries of the land surveyed and the location of buildings and improvements on said land, to the best of my knowledge and belief.



I hereby certify that I have made a survey of the land shown and described hereon and that this Dated this <u>1st</u> day of <u>MARCH</u>, 2016.



DESIGNED BY: DRAWN BY: CHECKED BY: APPROVED BY: 160067 PROJECT NUMBER:

PLAT OF SURVEY

WITH TOPOGRAPHY

/ MATTHEW T.

HARTFORD.

KAPUR & ASSOCIATES, INC. CONSULTING ENGINEERS

Phone: 414.351.6668 Fax: 414.351.4117

www.kapurengineers.com

7711 N. PORT WASHINGTON ROAD MILWAUKEE, WISCONSIN 53217

PROJECT:

LOCATION:

CLIENT:

RELEASE:

REVISIONS:

l # l date l

NORTH ARROW:

SCALE:

SEAL:

we listen. we innovate.

SHEET:

we turn your vision into reality.

FINAL

DESCRIPTION

1" = 40'

MILWAUKEE,

WISCONSIN

MILWAUKEE

BUCKS, LLC

BLOCK 7

SHEET NUMBER:



LEGEND

- ◆ = BENCH MARK
- \triangle = CONTROL POINT
- **★** = CUT CROSS SET
- O = FOUND REBAR OR MONUMENTATION AS NOTED
- = 1-1/4" O.D.x24" LONG. IRON PIPE SET,
- WEIGHING 1.68 LBS./FT.
- \blacksquare = SECTION CORNER MON. \triangle = FOUND MAG/PK
- (R.A.) = RECORDED AS
- \otimes = WATER VALVE
- \bigcirc = FIRE HYDRANT
- OBURE = SOIL BORING
- 970.90= SPOT ELEVATION
- ③ ⇔= BUSH, SHRUB
- □ = BOULDER
- WMO = WINDMILL
- P = PULLBOX
- (MH) = MANHOLE TYPE NOTED (SA) = SANITARY SEWER MANHOLE
- (ST) = STORM SEWER MANHOLE
- () = TELEPHONE MANHOLE
- (E) = ELECTRIC MANHOLE
- (w) = WATER MANHOLE
- \boxtimes = UTILITY METER ★ = SPRINKLER
- ⊚ GUY = GUY WIRE POLE
- -ÿ− = LIGHT POLE
- ightharpoons = PEDESTAL
- □ = POWER/LIGHT POLE
- → = TRAFFIC SIGNAL
- \otimes = CURB STOP
- \boxplus = INLET \boxplus = CURB INLET
- \oslash = GAS VALVE ○───────── = LIGHT POLE WITH MAST
- = TREE (CONIFEROUS) DRIP LINE SCALABLE () = TREE (DECIDUOUS) DRIP LINE SCALABLE
- A = TREE STUMP
- ⊙co = CLEANOUT OFLAG = FLAG POLE
- ⊙WELL = WELL
- OMWELL = MONITORING WELL
- = PARKING METER
- \square = UTILITY CONTROL BOX
- FL. EL. = FIRST FLOOR ELEVATION
- = BUILDING OUTLINE ---3---= MINOR CONTOUR
- ---5--= MAJOR CONTOUR
- ······ = BEAM GUARD ----×----- = CHAINLINK FENCE
- = WOODED AREA/SHRUB EDGE -----w------w = WATER MAIN
- ----st -----st ---- = STORM SEWER ----san-----san---- = SANITARY SEWER ----comb----- = COMBINED SEWER
- ------ = UNDERGROUND TELEPHONE ----E---E---- = UNDERGROUND ELECTRIC
- —— OH——— OH—— = OVERHEAD UTILITY LINES
- ----stm- = STEAM LINE ---- c ---- = COMMUNICATION CONDUIT (P) IN LINESTYLE INDICATES, DRAWN PER EXISTING PLANS AND ARE APPROXIMATE
- = ASPHALT SURFACE
- = CONCRETE SURFACE = WETLANDS

LEGAL DESCRIPTION PROVIDED PER CHICAGO TITLE INSURANCE COMPANY,

Lot 1, Block 2, in the Plat of Park East on the West Side of the Milwaukee River, being a division of part of Lots 6 and 7 and Lots 10 thru 13 and all of Lots 1 thru 5 and Lots 8, 9, 14, 15 and 16 in Block 37, also

Block 39, also part of Lot 5 and all of Lots 6 thru 10 in Block 40, also part of Lots 1 thru 14 in Block 129 and vacated alleys and streets adjacent in Plat of the Town of Milwaukee on the West Side of the River,

all of Lots 1 thru 16 in Block 38, also part of Lot 13 and all of Lots 1 thru 12 and Lots 14 and 15 in

adjacent in Plat of Block 131 and Lands in the Southwest 1/4 of the Southeast 1/4 and the Southeast 1/4 of the Southwest 1/4 of Section 20, and the Northwest 1/4 of the Northeast 1/4 of Section 29, all in

Lot 2, Block 2, in the Plat of Park East on the West Side of the Milwaukee River, being a division of part of

Lots 6 and 7 and Lots 10 thru 13 and all of Lots 1 thru 5 and Lots 8, 9, 14, 15 and 16 in Block 37, also all

of Lots 1 thru 16 in Block 38, also part of Lot 13 and all of Lots 1 thru 12 and Lots 14 and 15 in Block 39,

alleys and streets adjacent in Plat of the Town of Milwaukee on the West Side of the River, also part of Lots

and Lands in the Southwest 1/4 of the Southeast 1/4 and the Southeast 1/4 of the Southwest 1/4 of

also part of Lot 5 and all of Lots 6 thru 10 in Block 40, also part of Lots 1 thru 14 in Block 129 and vacated

1 thru 13 and Lot 39 and all of Lots 14 thru 38 in Block 131 and vacated alleys adjacent in Plat of Block 131

Section 20, and the Northwest 1/4 of the Northeast 1/4 of Section 29, all in Town 7 North, Range 22 East, in

also part of Lots 1 thru 13 and Lot 39 and all of Lots 14 thru 38 in Block 131 and vacated alleys

Town 7 North, Range 22 East, in the City of Milwaukee, County of Milwaukee, State of Wisconsin.

Tax Key No.: 362-0464-3

Tax Key No: 362-0465-9

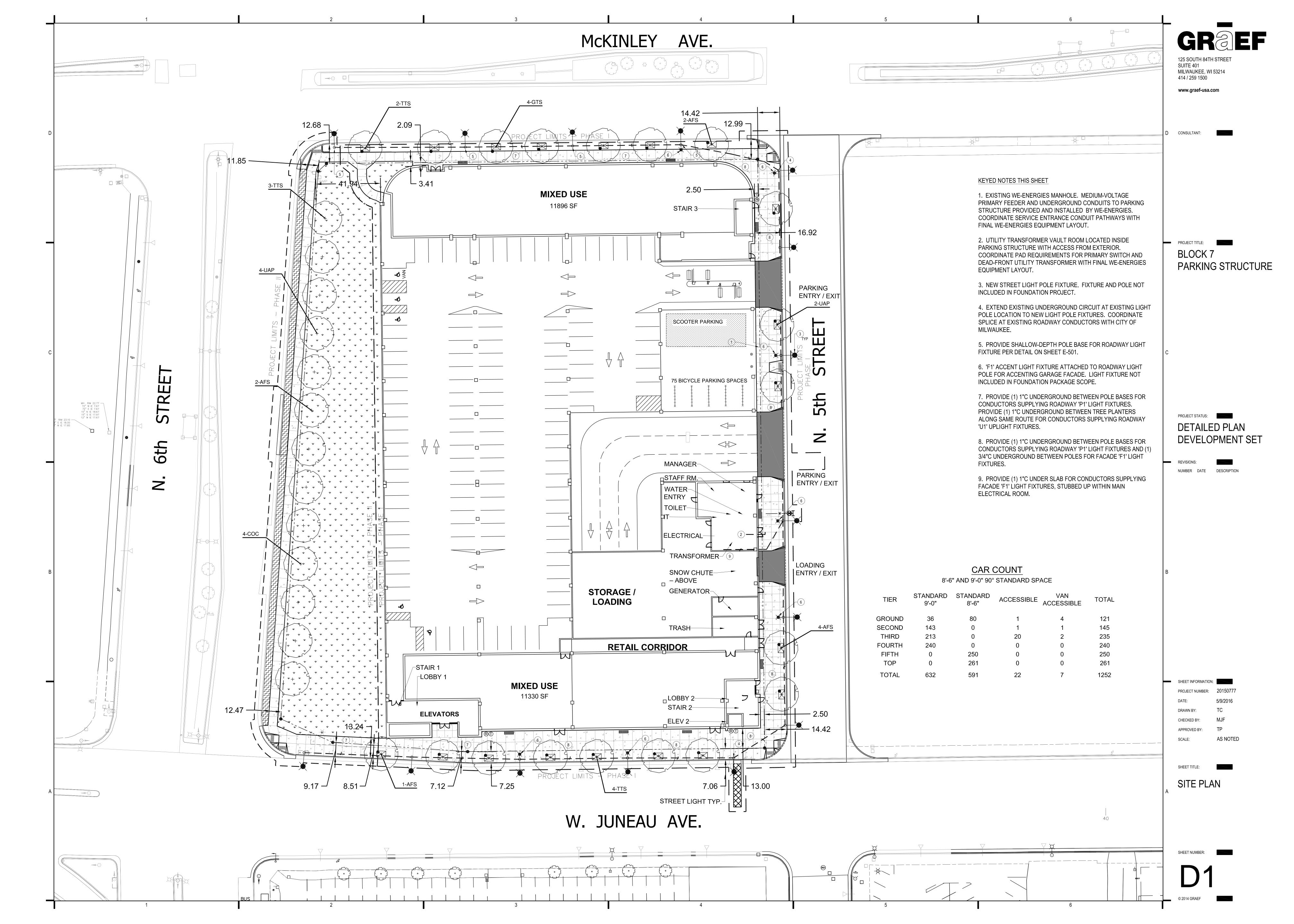
Address: 516 W. Juneau Avenue

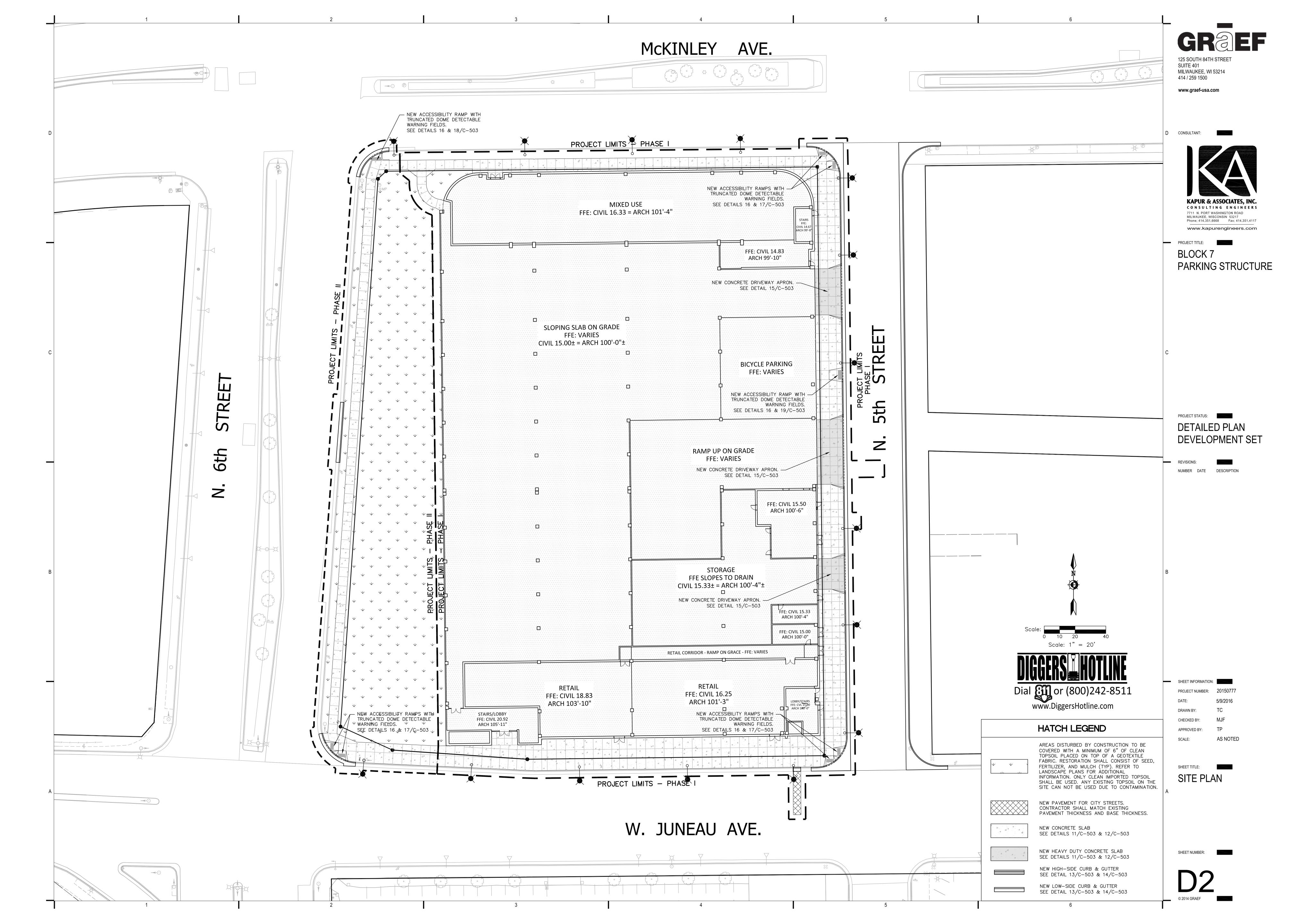
PARCEL B:

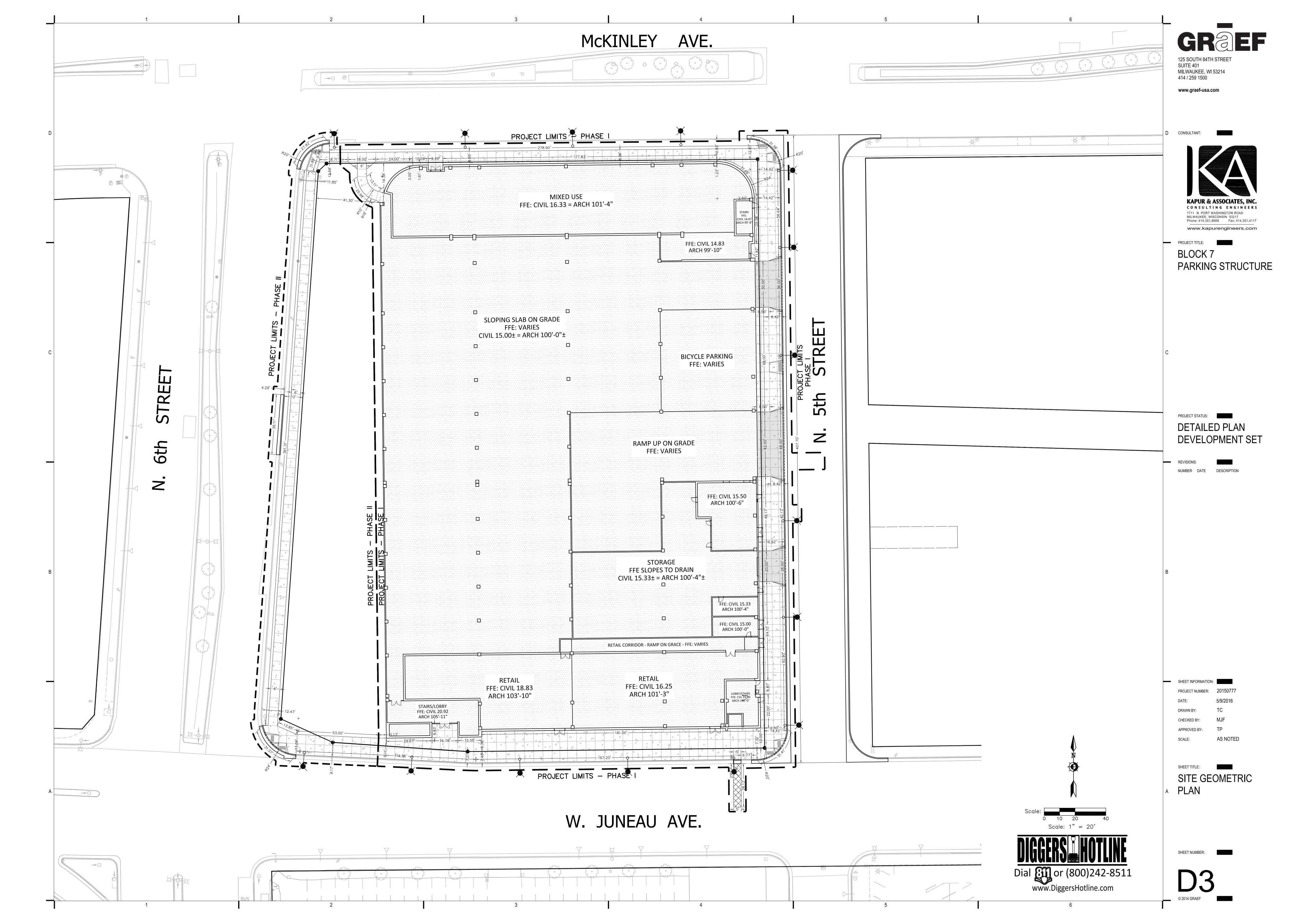
Address: 519 W. McKinley Avenue

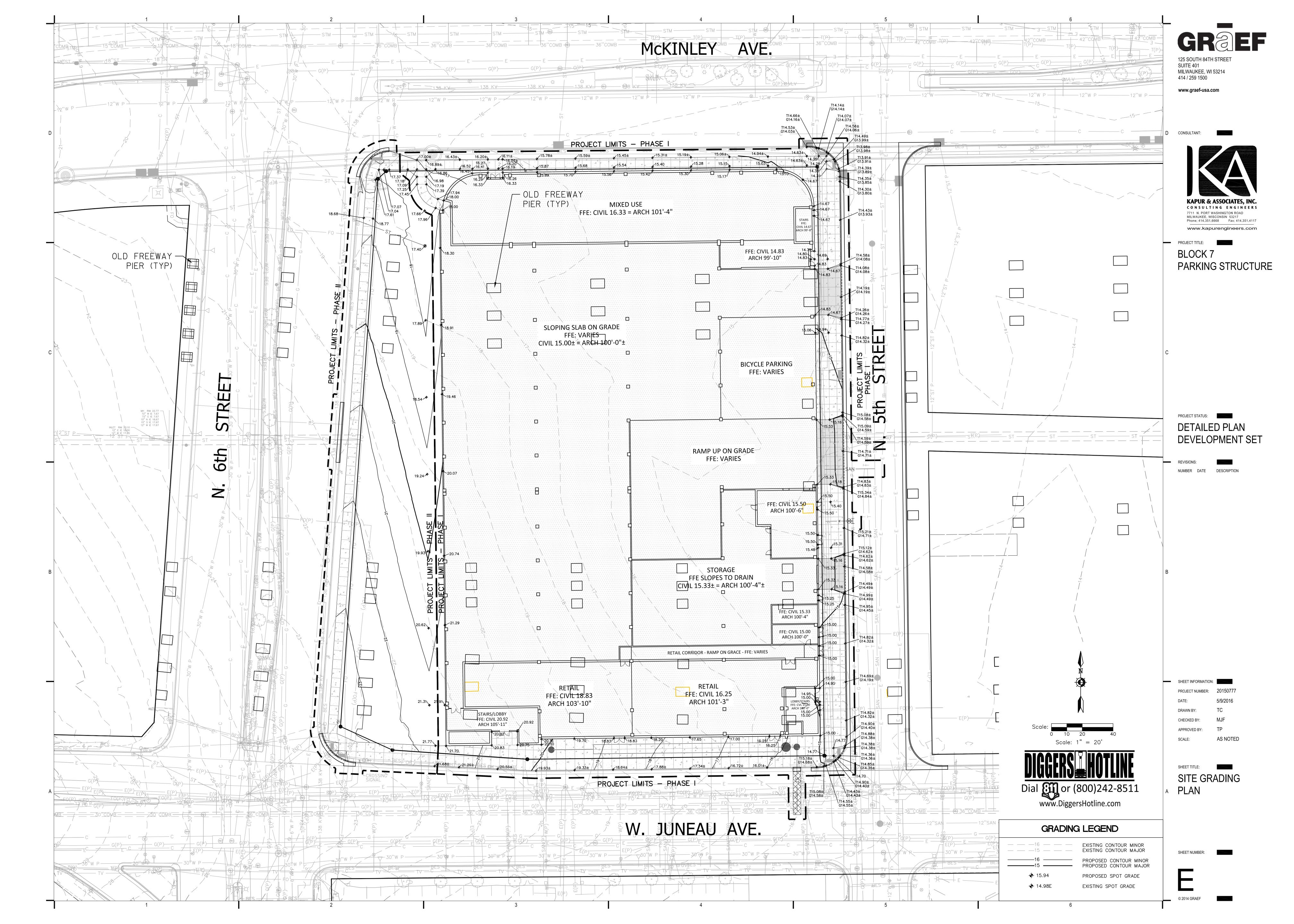
the City of Milwaukee, County of Milwaukee, State of Wisconsin.

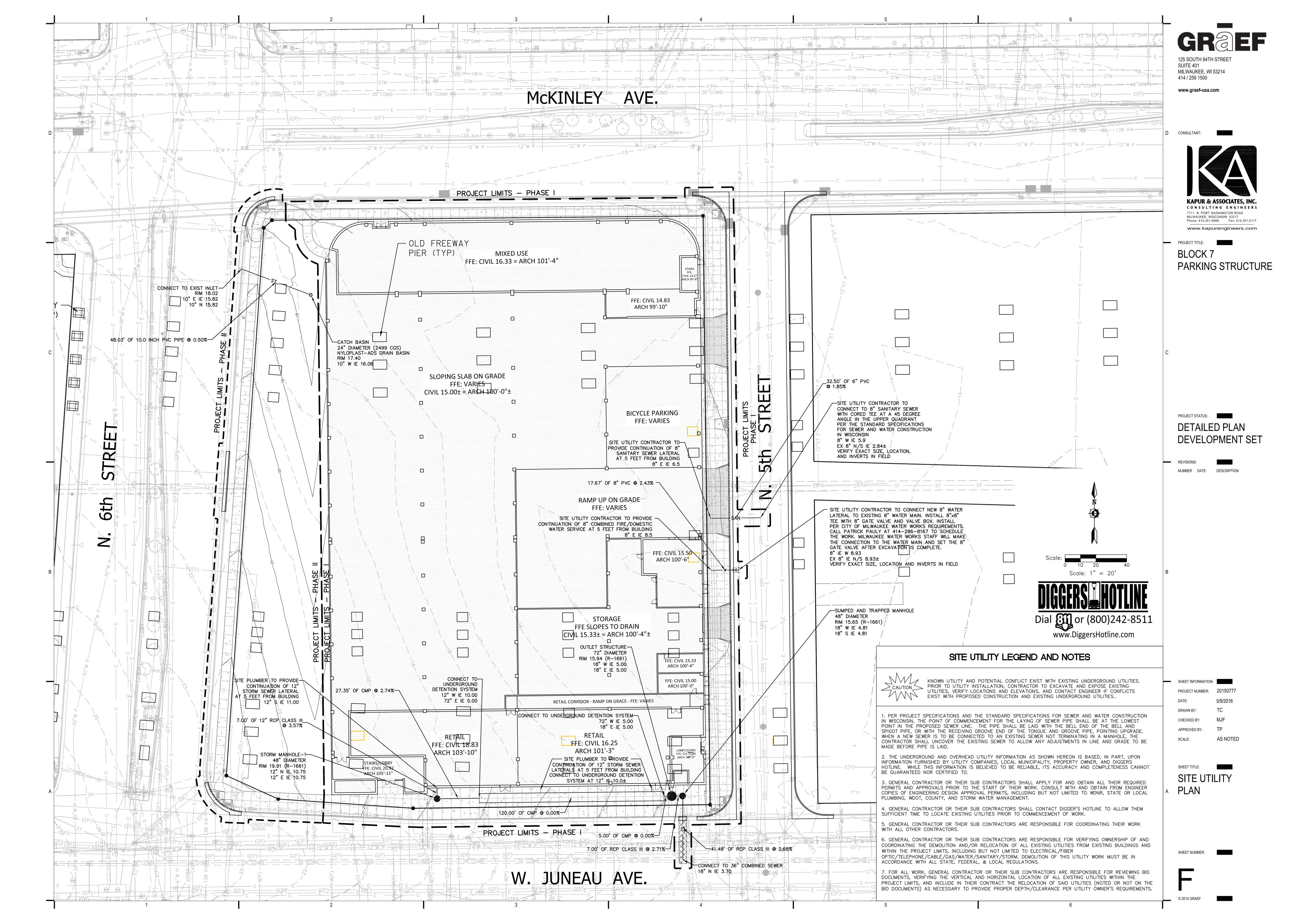
COMMITMENT NUMBER CO-3559, Revision B, Effective date December 10, 2015

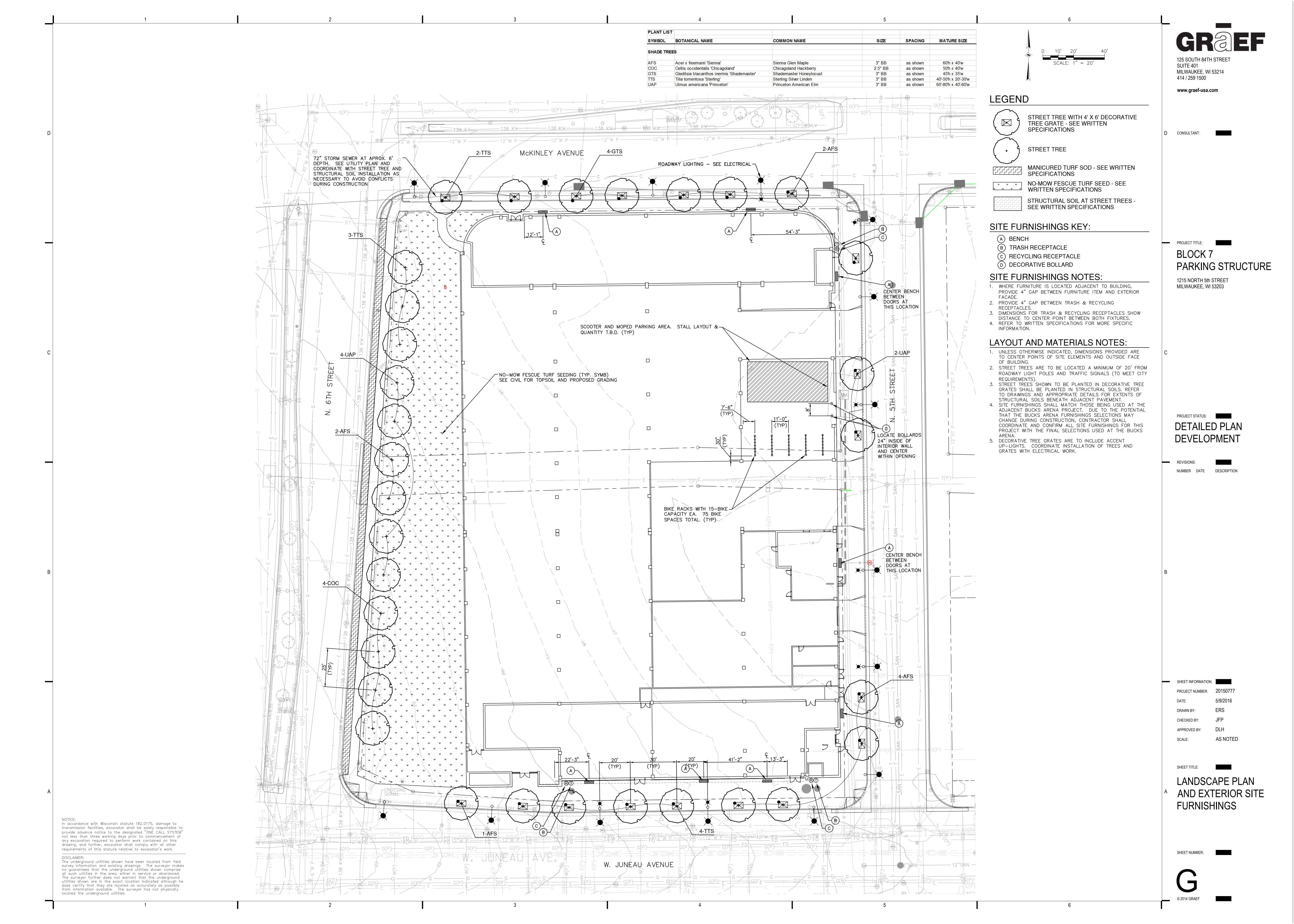


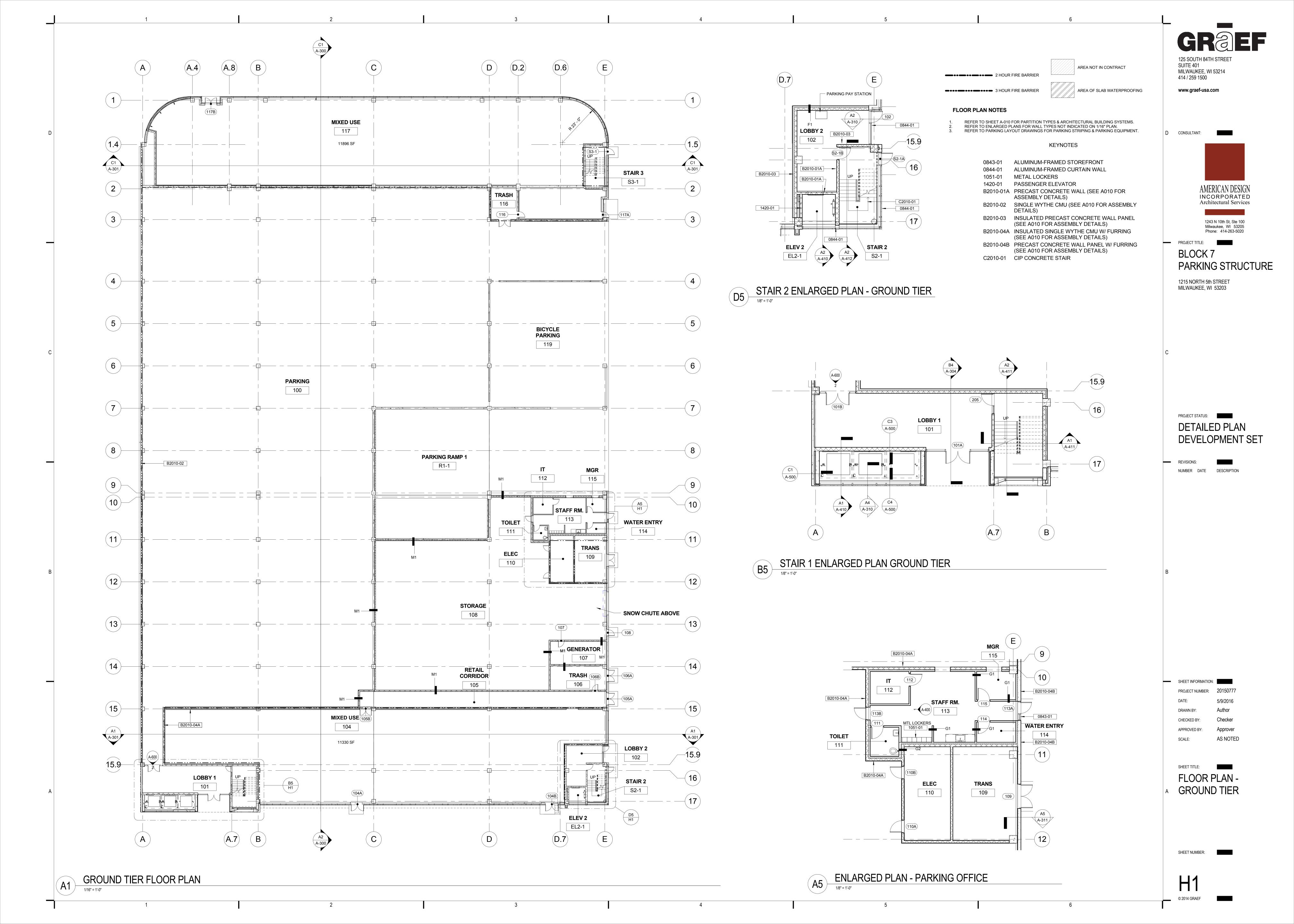


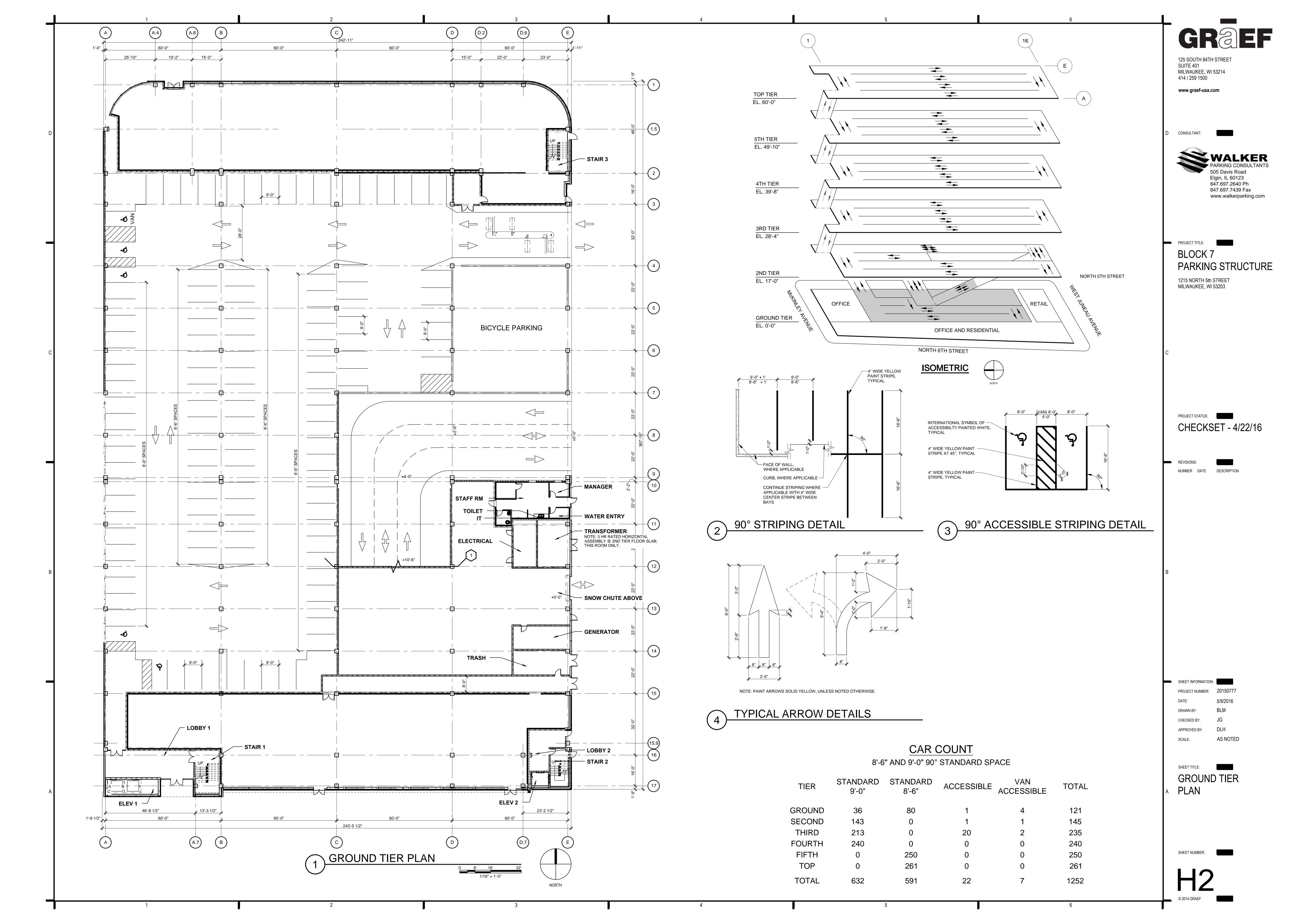


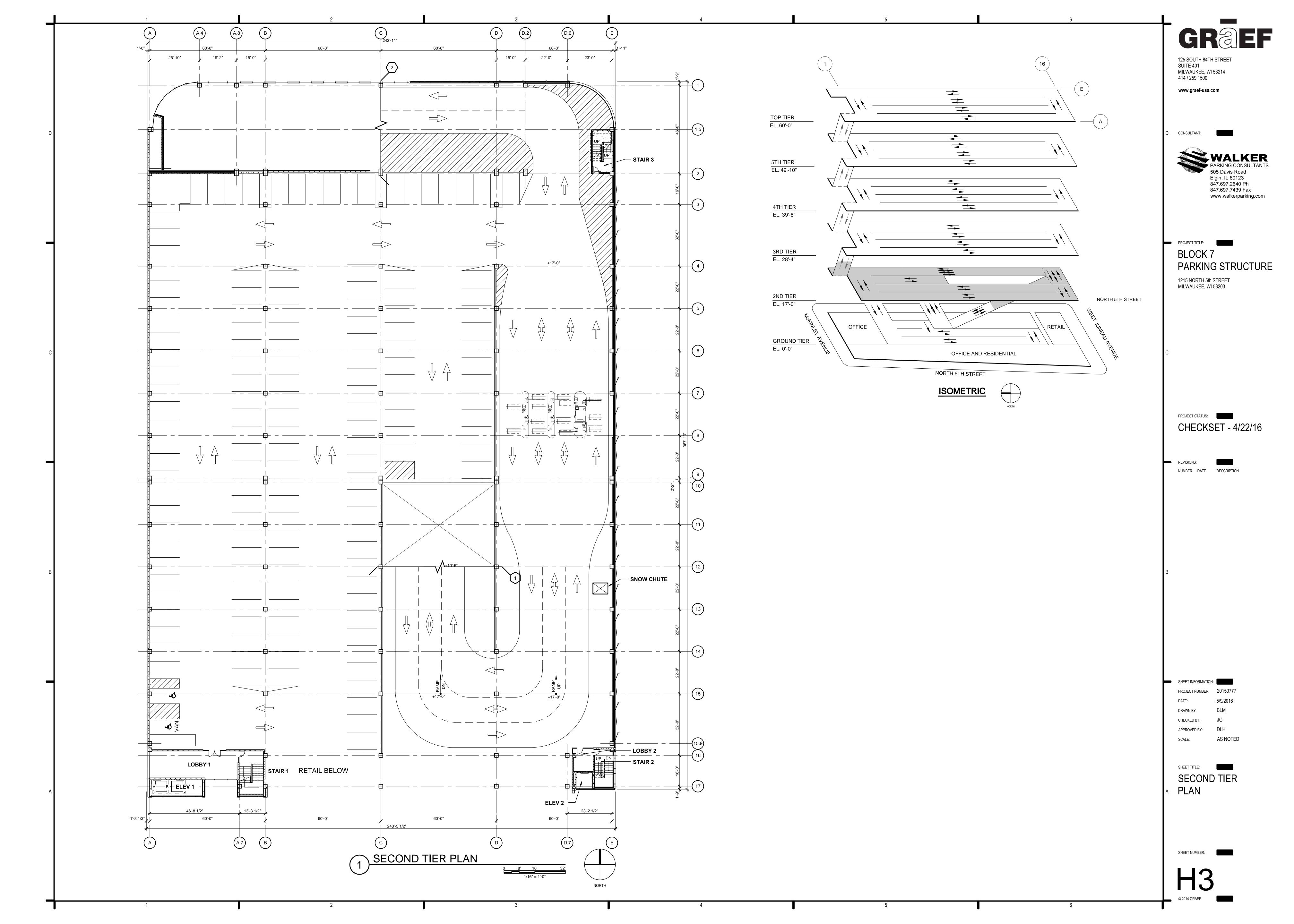


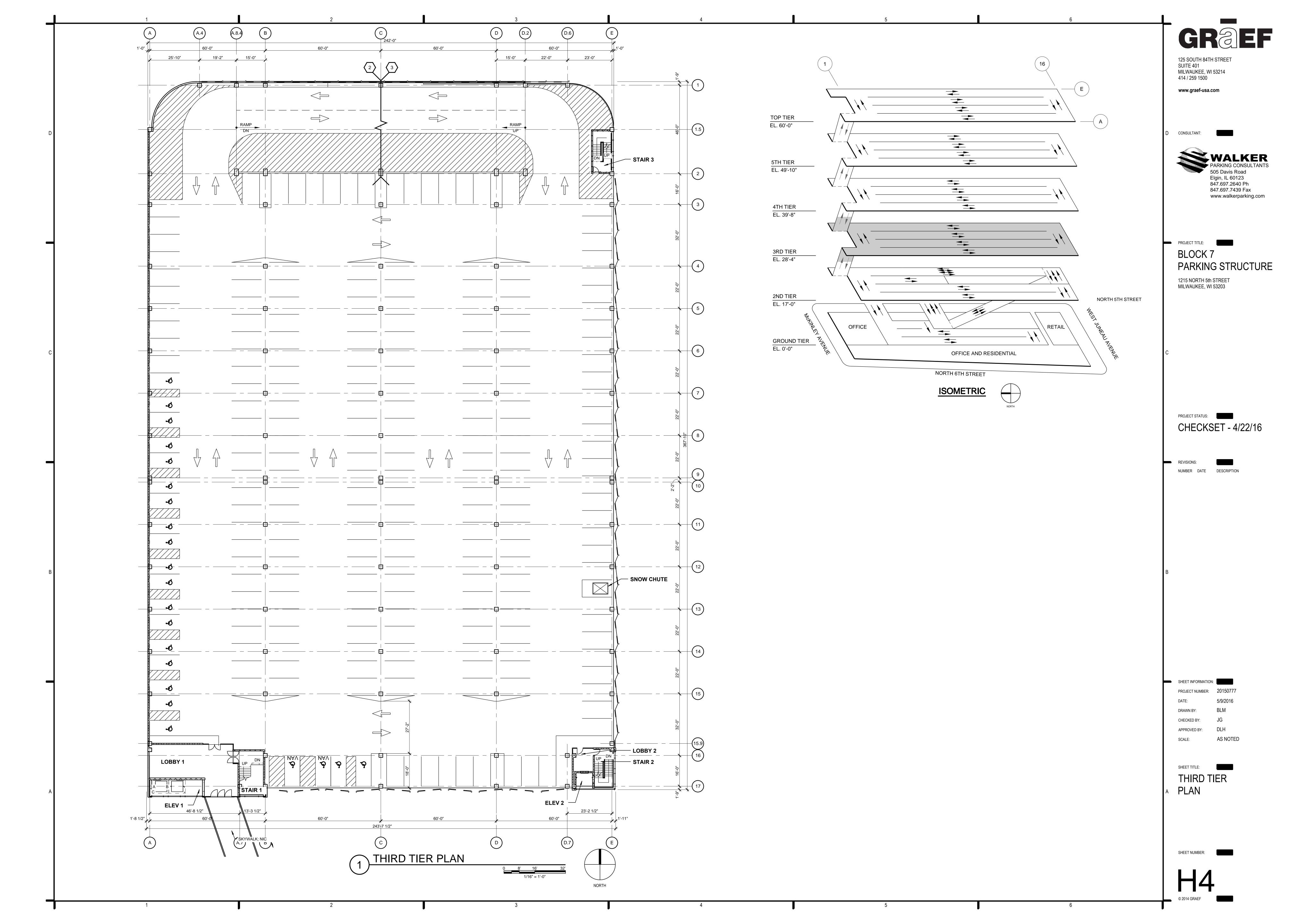


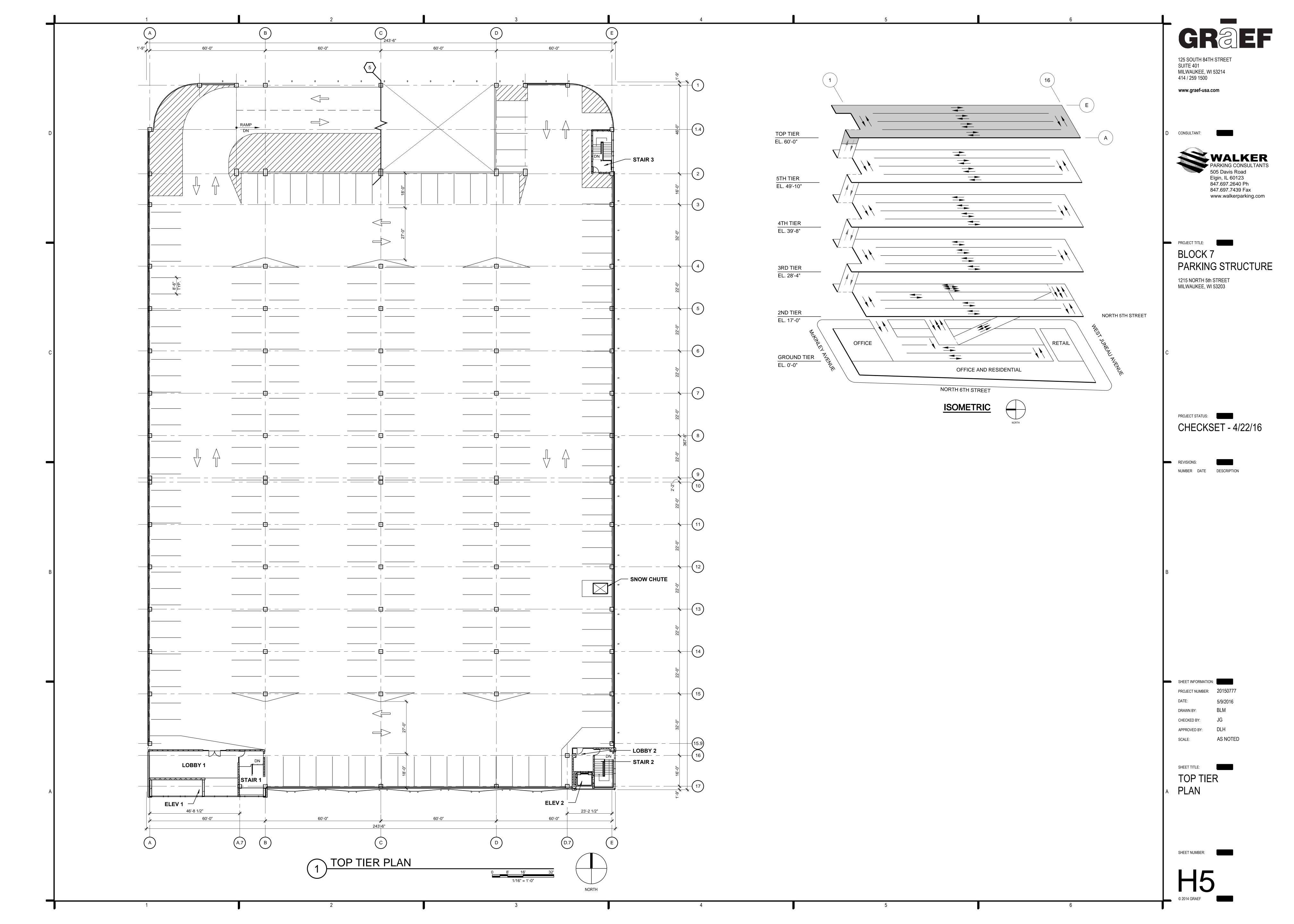




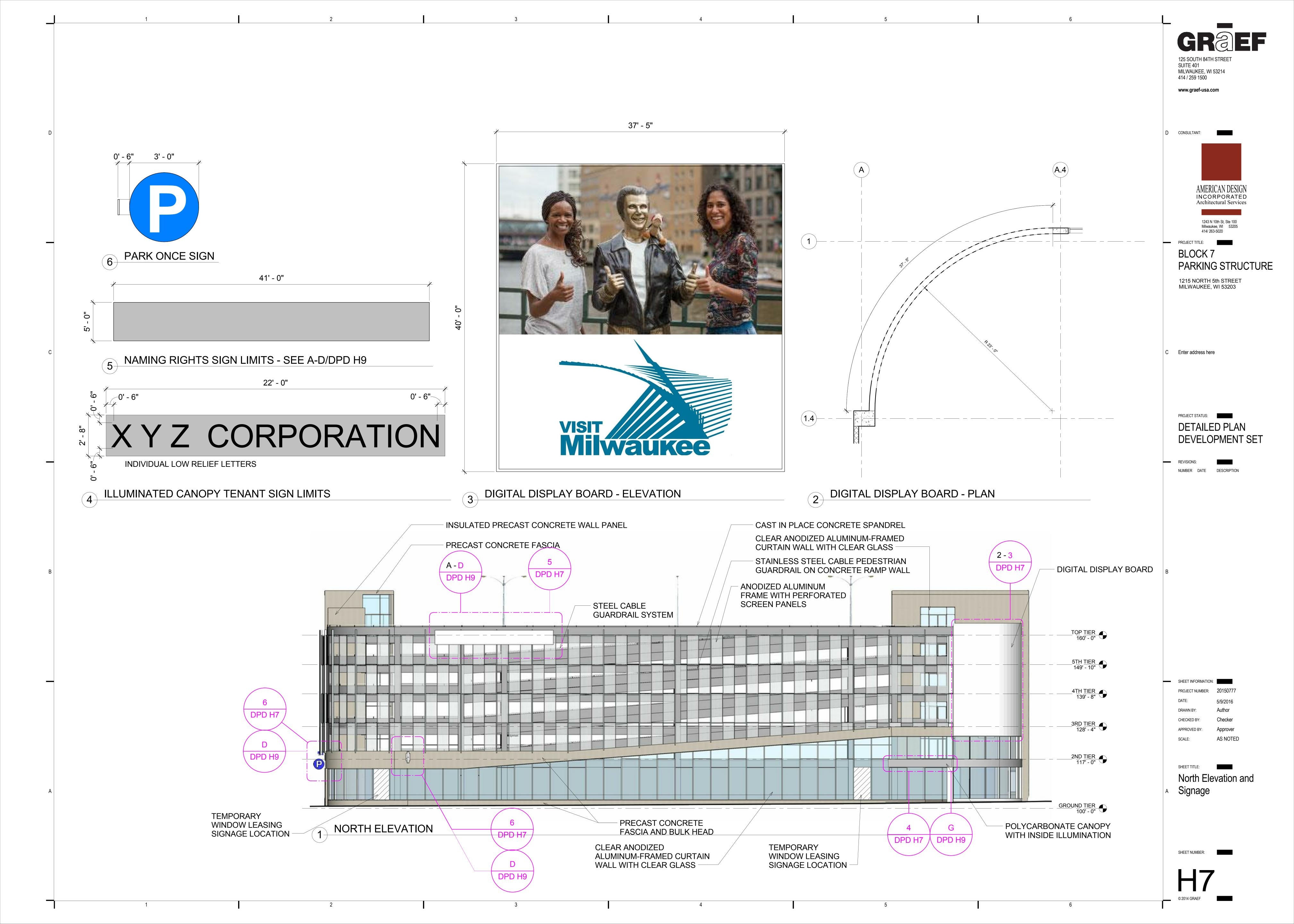


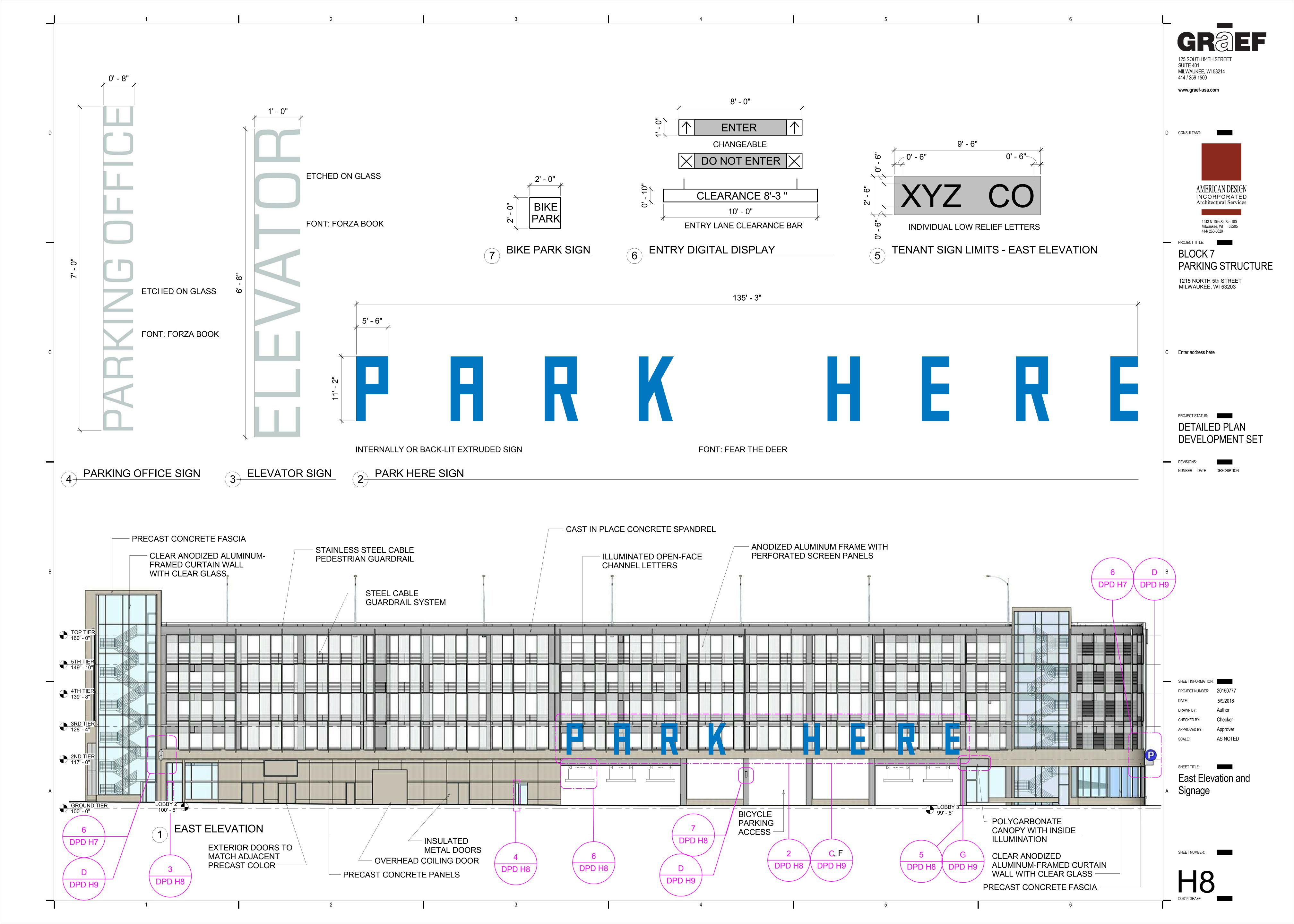







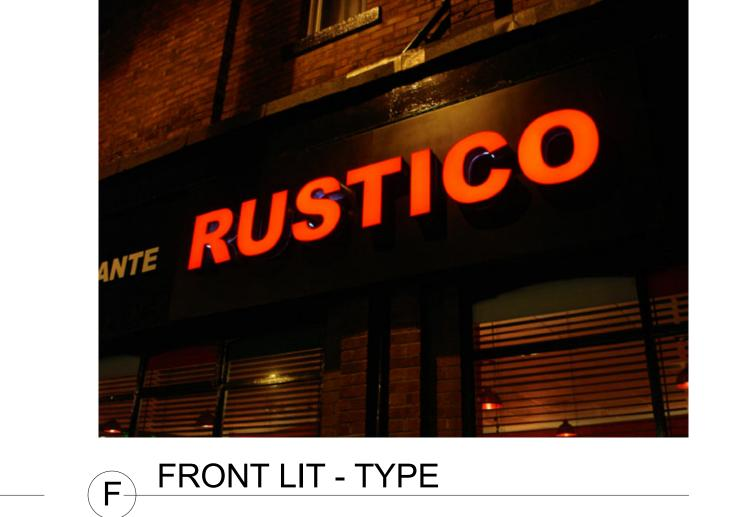






















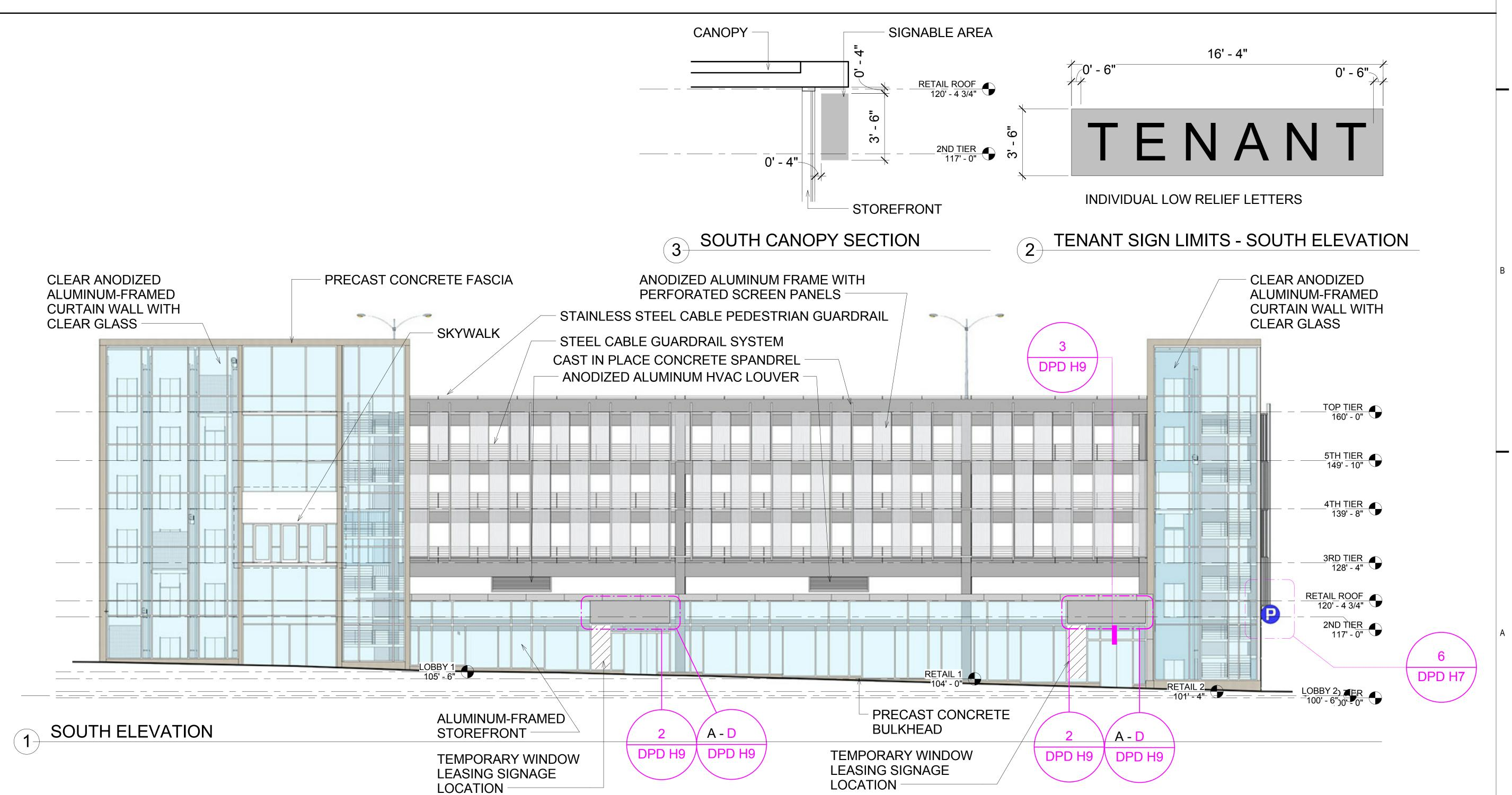
PUSH THRU SIGN - TYPE

fadó Irish Pub

C OPEN FACE SIGN - TYPE

B REVERSE LIT SIGN - TYPE


DETAILS WITH LETTER DESIGNATIONS ARE FOR SIGNAGE STYLE TYPES - FOR REFERENCE/EXAMPLE ONLY SEE DETAILS WITH NUMERICAL DESIGNATIONS FOR MORE SPECIFIC PARAMETERS FOR INDIVIDUAL LOCATIONS



GRaEF

125 SOUTH 84TH STREET SUITE 401 MILWAUKEE, WI 53214 414 / 259 1500

www.graef-usa.com



Milwaukee, WI 53205

BLOCK 7 PARKING STRUCTURE

1215 NORTH 5th STREET MILWAUKEE, WI 53203

C Enter address here

PROJECT STATUS: DETAILED PLAN **DEVELOPMENT SET**

NUMBER DATE DESCRIPTION

PROJECT NUMBER: 20150777

APPROVED BY:

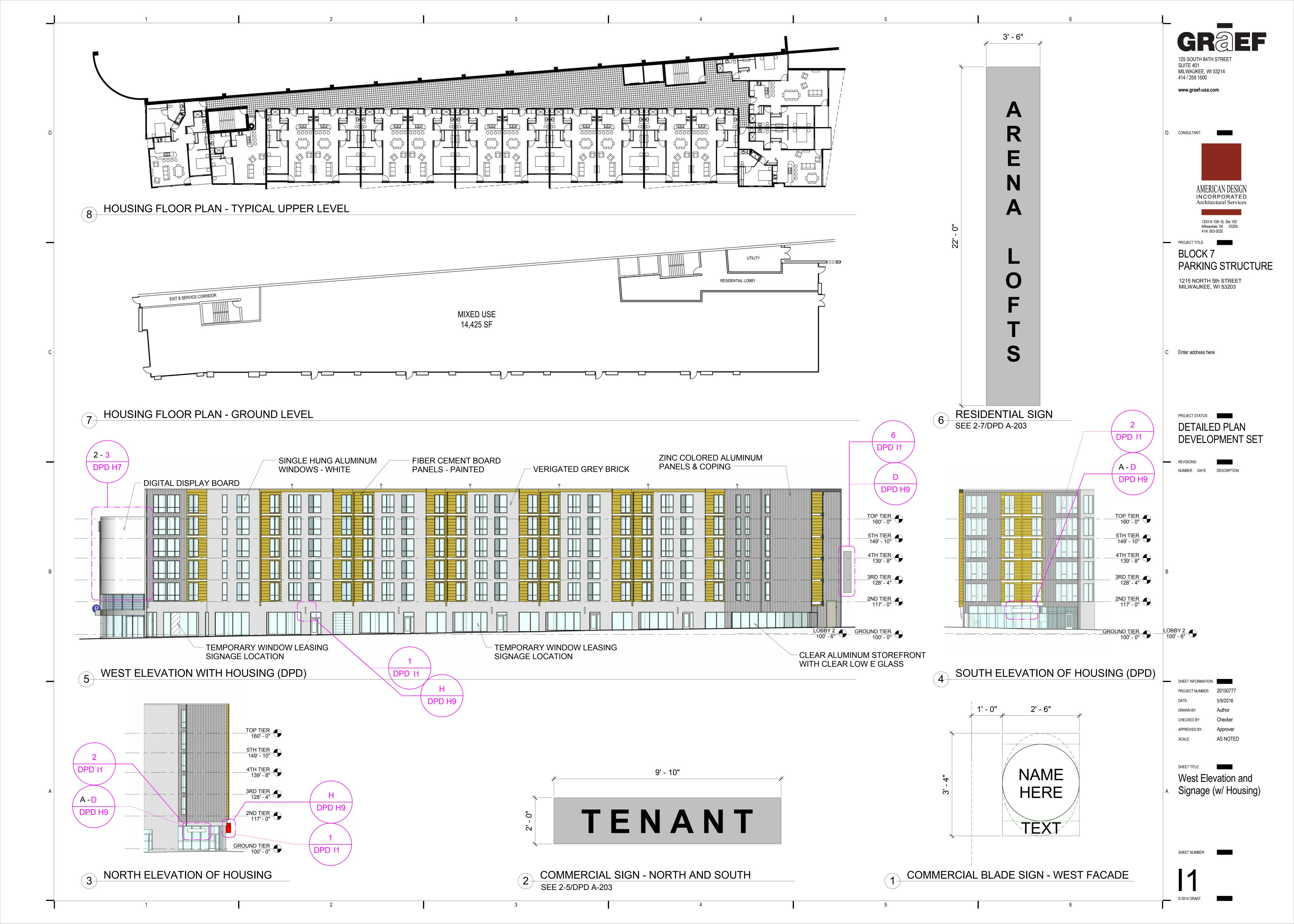
SCALE:

SHEET TITLE: South Elevation and

Signage

SHEET NUMBER:

© 2014 GRAEF





GRaEF

125 SOUTH 84TH STREET SUITE 401 MILWAUKEE, WI 53214 414 / 259 1500

www.graef-usa.com

D CONSULTANT:



1243 N 10th St, Ste 100 Milwaukee, WI 53205 414/ 263-5020

PROJECT TITLE:

BLOCK 7 PARKING STRUCTURE

1215 NORTH 5th STREET MILWAUKEE, WI 53203

C Enter address here

PROJECT STATUS:

DETAILED PLAN
DEVELOPMENT SET

REVISIONS:NUMBER DATE

DATE DE

HEET INFORMATION: 2014

20150
5/9/202
VN BY: Author
CKED BY: Check

APPROVED BY: Approv

SHEET TITLE:

Northwest Perspective
Housing

SHEET NUMBER

12

NORTHWEST PERSPECTIVE VIEW

© 2014 GRAEF



SOUTHWEST PERSPECTIVE VIEW - HOUSING

125 SOUTH 84TH STREET SUITE 401 MILWAUKEE, WI 53214 414 / 259 1500

www.graef-usa.com

D CONSULTANT:



1243 N 10th St, Ste 100 Milwaukee, WI 53205 414/ 263-5020

BLOCK 7 PARKING STRUCTURE

C Enter address here

DEVELOPMENT SET

Southwest Perspective
- Housing